



### SIXTH NATIONAL REPORT OF IRAQ TO THE CONVENTION ON BIOLOGICAL DIVERSITY













#### Messages from the Minister of Health and Environment



Iraq has a geographically diverse environment of high mountains, plains, valleys, desert lands, plateaus, water fountain, rivers, marshes and lakes. It possesses a unique nature as an economic resource of the country. In contrast, it faces great burdens, challenges and enormous future environmental problems. The war and its aftermath and the terrorist operations that Iraq has faced during the past period are a heavy legacy and challenges that have caused environmental problems, as well as the unsustainable use of natural resources, decline of green areas and the expansion of decertified land, insufficient capacity for waste management, water and air pollution and global


warming impacts. Therefore, we have been assigned a religious, national and humanitarian duty to protect and sustain the Iraqi environment and to make environmental issues a priority equally with other issues.

They have become part of the plans and development of the Iraqi's strategy for the environment, we have shown strong interest and commitment to environmental issues and relevant international conventions through the preparation of reports, annual plans for environmental protection and appropriate solutions to address the problem of biodiversity loss and habitat rehabilitation through the expansion of protected areas and the protection of threatened species,

In addition to the enactment of many legislations aimed to combat all types of encroachment on habitats, species, waste treatment from the oil sector, industrial pollution and environmental effects arising from decades of war through coordination with the relevant ministries, organizations and institutions environment in all governorates. The launching of the Sixth National Biodiversity Report is a launch of the scientific visions of the Iraqi environment. A step in this direction is capable of addressing the serious challenges facing the Iraqi environment and assessing the national environmental status of biodiversity by considering it as a comprehensive and integrated environmental message that prepares Governmental institutions and society for the protection of biodiversity In Iraq, as the present report is the result of the implementation of the National Biodiversity Strategy programs (2015-2020) committed by the stakeholders and the implementation of environmental protection activities, thus ensuring the resources and political powers to the environmental institutions to make the necessary progress in protecting ecosystems and biodiversity and addressing the many environmental problems within Iraqi nature

Dr Alaa Aldine Al Alwan The Minister of Health and Environment December 2018

#### Preface by The Technical Deputy of MoHEnv / CBD National Focal Point



Iraq's commitment to fulfilling its responsibilities to the Convention on Biological Diversity, and in recognition of the importance of the Convention on Biological Diversity, the National and Global Strategic Plan for the Conservation of Biodiversity and the Aichi Biodiversity Targets, the Sixth Biodiversity Report has been completed by national efforts from the Ministry of Health and Environment with other related Ministries and agencies by the technical support from the United Nations Development Program (UNDP) and funded by the Global Environment Facility.

The Ministry of Health and Environment has worked hard and is committed to meeting the timetable set by the Secretariat of the Convention on Biological Diversity by mobilizing all resources for this task.

The implementation of this report is in line with the implementation of the Global Strategic Plan for Biodiversity 2011-2020 and the Aichi Biodiversity Targets to be discussed during COP 15 in 2020. This report provides an opportunity for us to assess what has been done by the Ministry of Health and Environment with relevant institutions in the area of biodiversity conservation during the years since the implementation of the national strategy(2020-2015)

It is, therefore, necessary to identify weaknesses and take action to overcome them. In the last phase of the preparation of this report, a workshop was held to review what has been approved since the start of the project in addition to the urgent need to fill the technical gaps in the report and finally for the purpose of completing the report in a technical manner competing with the rest of the parties and considered an environmental message to the decision makers to provide protection and Support needed to protect biodiversity, As we need to achieve national participation with all existing partners to describe and evaluate the national effort in preparing this report as one of the most important tools that can be used to assess achievement in achieving the national biodiversity protection goals contained in the National Biodiversity in Iraq, in which we hope to enhance the capacity of biodiversity conservation professionals at the international and regional levels. Finally, I would like to thank all participants in the preparation of this report, in addition to our high appreciation to the United Nations Development Program (UNDP). I ask God for all the success in this country.

Dr. Jassim Abdul Aziz Technical Deputy Ministry of Health and Environment December 2018 The preparation process of this report has been led by Dr Jassim Al Falahi, the Deputy Minister in MoHEnv and the CBD national focal point.

This document was prepared:

#### With active participation of the Technical Team:

From MoHEnv / Natural resources and Marshland Depatrment:

Mrs. Nahla Mohammed Rida Mr. Amro Alaaldeen Hussein Ms. Donya Ayad Ahmed Mrs. Rasha Majid Mousa Mr. Mohammed Fadhil Abid Mrs. Rana Asadullah Hassan Mr. Ali Ne'ma Salman

#### And the Supporting Team

Mrs. Manal Kamil Aziza Professor Mark Whittingham Dr. Mukhtar Khamis Haba Dr. Nadheer Abood Fazaa Mr. Omar Fadhil Abdulrahman UNDP Project Manager UNDP/International Consultant UNDP/National Consultant MoHEnv/ Adviser Technical Director /Iraqi Green Climate Organization

And the support from:

Mr. Md. Tarik ul Islam Mr. Ali Maitham Al-Mawali Ms. Marion Marigo UNDP /EECC Program Manager UNDP /Project financial focal point UNDP-GEF/Technical specialist

#### Acknowledgment

MoHEnv would like to express its most sincere thanks and appreciation to the participations and contributions from Iraqi Governmental Institutions, Universities and Institutes, Individual Researchers and organizations, in particular:

MoHEnv	MoA
Mr. Essa Raheem Alfayath	Ms. Raweya Mahmood Mizaal
Mrs. Shatha Kadhim Khalaf	Mrs.Elham Jawad
Mr. Anam Thabit Khalil	Dr Hadi Hashim Hussein
Mr. Yousif Moayeed Yousif	Dr Ahmed AlFalahi
Dr. Ne'am Nabeel	Dr. Hazim Mohammed Abbood
Mrs. Banan Mohmoud Sulaiman	Dr. Abid Alhameed Fayadh Ali
Mr. Dhirgham Abdali Jabr	Ghadeer Adnan
Mr. Talal Abdulkareem Abdulrahman	Enas Qassim Hassan
Mrs. Dalal Ali Qais	Dr. Abdullamir Abdullah Essa
Mr. Haidar Ibrahim Hassan	Dr. Ali Tamoueen Ajeel
	Mr. Ali Haloob Kadhum
Mrs. Rihab Tahir Ahmed	MoP
Mrs. Wigdan Zaki Mahmood	Shaymaa Farid
Mr. salah Obaid Khahum	MoHESR
Mr. Haider Hani Abdulhussein	Dr. Abbas Jasim. /Basra University
Mr. Arif Shamkhi Jabar	Dr. Hana' Hani Alsaffar /Baghdad University/Iraqi
	History Research Center and Museum
KRG	Mr. Mahmood Einad Khawan/ Baghdad University/Iraqi
	History Research Center and Museum
Mr. Abdulrazaq Aziz	Dr. Muhammed Othman Mousa. / Al-Anbar University.
Mr. Azad Noori Awla	Dr. Khaz'al Dhabu'Wadi. / Dyala University
Mrs Banaz Khalil	Dr. Nidhal Tahseen Taha /Mosul University.
MoWR	Dr. Rihab Ghalib Muhammed /Al- Qasim University.
Laith Abdullsattar	NGOs
FAO	Mr. Korsh Ararat/ NI
Mr. Khalid Shalash	Mr. Mudhaffar Abdullbaqi Salim/
	Mr. Raad Habeeb Taher /Al Jibaeesh organization

Many thanks and gratitude to all members of the Department of Marshlands and Sustainable Management of Natural Ecosystems for their participating in the implementation of the National Strategy for Biodiversity (2015-2020).

MoHEnv also extend sincere thanks to the active participation of all the staff of the following sections in the Technical Directorate:

- 1- Department chemical monitoring and evaluation of contaminated sites
- 2- Department of Industrial and Services activities Monitoring and Evaluating
- 3- Department of Water and Soil Monitoring

#### **Executive Summary**

Environmental protection and human health are top priorities within Iraqi policy. The Iraqi law for protecting and improving the environment No. 27 of 2009, aims to protect and improve the environment, natural resources, biodiversity, cultural and natural heritage in cooperation with the related authorities to ensure sustainable development.

At the end of July 2009, Iraq deposited its instrument of accession to the Convention of Biological Diversity (CBD) with the Secretary-General of the United Nations, and on the 26th October of 2009 became the 192nd Party to the Convention. Parties are required by Article 26 of the Convention to submit national reports to the COP on measures taken to implement it, and the effectiveness of those actions in meeting the Convention's objectives.

Iraqi's Fourth and Fifth National Reports to the Convention on Biological Diversity were issued respectively in July 2010 and in March 2014.

The sixth National Report (6NR) in Iraq was prepared in accordance with the Guidelines for the 6NR development (prepared by the Secretariat of the Convention on Biological Diversity). The 6NR was completed with logistical and financial support from the Global Environment Facility (GEF) and the United Nations Development Program (UNDP). The Ministry of Health and Environment (CBD focal point) and related Ministries and Institutions in the federal government and Kurdistan region developed a high-quality data-driven report. The report has been prepared following the consultative processes recommended and with participation of relevant ministries and agencies, lead specialists in the field of biodiversity, representatives of academia, and NGOs.

The 6NR contains a final review of results achieved through the implementation of the National Biodiversity Strategy and Action Plan in Iraq (2015-2020). This strategy presents 23 strategic National Biodiversity targets and 34 actions defined for a 5-year period. All actions are categorized into five focal areas of action: (1) awareness of biodiversity (and associated benefits) and traditional knowledge; 2) policy associated with wildlife (including legislation); 3) protected areas and actions for the conservation of habitats and species; 4) monitoring and assessment; and 5) training.

The 6NR contains five mandatory sections divided into Sections. Section I includes information collected on targets (23) sought at the national level. Section II includes measures for the implementation of national biodiversity strategies and action plans adopted and their effectiveness, related constraints and scientific and technical needs. Section III includes an assessment of progress towards each national goal, the fourth section describes the national contribution to achieving each of the Aichi Biodiversity Targets. Section V describes achievements towards the Global Strategy for Plant Conservation. Section VI provides additional information on the contributions of indigenous peoples and local communities. Finally, Section VII includes an update of the national biodiversity profile. A final section describes the stakeholder engagement process used throughout the 6<sup>th</sup> National Report and is relevant to the information presented throughout.

Sixth National Reports are considered a key tool to achieve biodiversity conservation and sustainable development across large parts of the world. The 6NRs allow the Conference of Parties to monitor the

implementation of the Convention providing materials for the preparation of the regular Global Biodiversity Outlook and the Global Biodiversity Strategy of 2021-2030.

The review will take place at the 15th meeting of the Conference of Parties in 2020 by issuing the Fifth Global Biodiversity Outlook and conducting the corresponding analysis. The information provided in the Sixth National Reports will be used for the development of subsequent activities in the field of biodiversity conservation for the period after the year 2020.

Iraq has witnessed significant political, economic and security incidents in the years following adoption of the National Biodiversity Strategy Action Plan (NBSAP) 2015-2020. Despite the lack of funding in the implementation of the NBSAP and the deteriorating security conditions in some areas of Iraq since the fifth National Report implementation has continued. The main constraints of implementation were linked to financial, administrative and legal issues (linked to the security issues raised above) that impacted on the field-work needed to update information about the state of ecosystems, habitats and species. These issues have also influenced the progress in ratification of legislation needed to complete the recommended actions from the NBSAP.

As the period of the current strategy draws to a close, it is still being updated to build on new information on biodiversity, the challenges and lessons learned from the outcomes of the implementation of the current strategy.

**Biodiversity awareness and traditional knowledge.** Achievements from the implementation of the NBSAP include increases in awareness about biodiversity through training courses, workshops and conferences targeted at key stakeholders (e.g. governmental entities). Evidence from surveys sampled the knowledge and awareness of biodiversity amongst a range of actors including governmental employees and students in universities (with gender consideration). The results showed variation in the understanding across different areas of biodiversity (rates of understanding were low about ecotourism, ecosystem services and National Parks among university students; and low rates of understanding about habitat loss and endangered/threatened species among government employees; understanding was also low amongst the wider public, in both urban and rural areas, related to water scarcity and its impacts on human life. Awareness tools are also described including publications and video presentations about biodiversity, information published on websites and on social media. Case studies about traditional knowledge are presented, for example based on women within the Iraqi Marshes.

**Legislation to protect biodiversity**. The 6NR also described the most important legislation for the protection of biological diversity. A key example included the issuance of a Protected Areas Law No 2 of 2014, to identify and approve protected areas in Iraq. There are five protected areas already ratified by April 2019 including the World Heritage site of the Iraqi Marshes. In addition, 19 protected areas were proposed through a vote of the National Commission for protected areas. Legislation was also drafted on the control of alien and invasive species, protection of endangered species, reduction of desertification, the regulation on environmental tourism in natural sites (including World Heritage properties). All of these laws are in the process of final adoption.

Other legislation was focused on aquaculture. Two instructions were issued: (i) for the control of fish breeding by using water ponds and floating cages on 2014 and 2015 respectively, to encourage fish production and reduce the pressures on the native fish species in water ecosystem; and (ii) on hunting Instructions in Marshlands No. 2 of 2017, to ensure biodiversity conservation in this vital area.

The Republic of Iraq acceded/ratified to the Convention on the Conservation of Migratory Species of Wild Animals (CMS) in 2016. Iraq is a signatory state to the Convention on International Trade in Endangered Species of Wild Fauna and Flora (CITES), the law of Iraq's accession to the Convention on International Trade in Endangered Species of Wild Fauna and Flora (CITES) No 29 was issued in 2017. Ecosystem services are reported as a list of those provided by natural ecosystems used by people in rural and urban areas.

**Protected areas**. Brief details of legislation ratified or currently in the process of ratification are described above. However, the total land area protected as of April 2019 covers only 2% of Iraq. To expand the network a major project was undertaken by a working group from the Ministry of Health and Environment in cooperation with Nature Iraq (NGO). This project surveyed 82 key biodiversity sites in Iraq and was reported in a document in 2017. The surveys covered a wide range of information on biodiversity and site characteristics including threats to each site and these are presented in maps. The report also presented updated information on the forest areas in Iraq including the Kurdistan region which is the home to the largest area of forest. Forest loss was reported spatially and the major pressures that caused it were described.

**Monitoring and assessment**. An updated list of invasive species in Iraq was included in the 6NR which was amended based on new information (e.g. research) and expert opinion. Ecosystem services and their value were outlined in the 6NR, details of the network of water and air quality monitoring stations are included and the results from studies of both of these key services.

**Policy**. The report described in a separate chapter the national contributions to 20 Global targets (Aichi Targets) and included an updated biodiversity country profile for Iraq. Biodiversity is integrated into many national strategies and plans like the environmental strategy, poverty reduction strategy, water, agriculture and power strategies and into development plans. National/Global biodiversity targets were linked to the sustainable development goals (SDGs) in a separate section. The 6NR to the CBD has been discussed and adopted by the national authorities, representing relevant stakeholders.

#### **Table of Contents**

MOHENV Minister speech	Ĺ
Deputy Minister	2
Acknowledgment	ŀ
Executive summary	;
Table of Contents   8	\$
	1
Section I. Information on the targets being pursued at the national level	
	4
National Biodiversity Target 2 1	6
	17
	8
	9
	21
	23
	26
	28
	31
	33
	<b>3</b> 5
	86
	<b>38</b>
	10
	2
	4
	6
	8
National Biodiversity Target 20 5	50
	52
National Biodiversity Target 22 5	54
National Biodiversity Target 23   5	55
Section II. Implementation measures taken, assessment of their effectiveness,	
associated obstacles and scientific and technical needs to achieve national targets	
NBSAP A.1.a Awareness Tools	59
	51
	55
	70
	13
	74
±	78
	79
11	32
	<b>34</b>

#### Page No

NBSAP A.2.c Responsible bodies for the control of invasive alien species	86
NBSAP A.2.d Environmental standards review	<b>88</b>
NBSAP A.2.e Invasive alien species legislation	86
NBSAP A.2.f Reviewing and updating threatened species legislation	91
NBSAP A.2.g Strategy for the sustainable use of ecosystem services	93
NBSAP A.2.h Legislation to prevent desertification	99
NBSAP A.2.I old forestry legislation amendment and enforce the new provisions	84
	100
· ·	102
	108
actions	
NBSAP A.3.c Identify and restore desertified lands	114
•	120
•	124
	127
	130
	134
	145
	153
	155
1	158
	161
knowledge	
e e	163
	163
-	163
Section III. Assessment of progress towards each national target	200
	166
	166
	167
	168
	169
	172
	173
	174
	175
	176
	177
	177
	178
	179
	180
	181
	181
	181
	102 183
11auonai Diouiveisity Taiget 17	103

National Biodiversity Target 20	1
National Biodiversity Target 21	1
National Biodiversity Target 22	1
National Biodiversity Target 23	1
Section IV. Description of the national contribution to the achievement of each global	
Aichi Biodiversity and SDGs	
Aichi Biodiversity Target 1	1
Aichi Biodiversity Target 2	1
Aichi Biodiversity Target 3	1
Aichi Biodiversity Target 4	1
Aichi Biodiversity Target 5	1
Aichi Biodiversity Target 6	2
Aichi Biodiversity Target 7	2
Aichi Biodiversity Target 8	2
Aichi Biodiversity Target 9	2
Aichi Biodiversity Target 10	2
Aichi Biodiversity Target 11	2
Aichi Biodiversity Target 12	2
Aichi Biodiversity Target 13	2
Aichi Biodiversity Target 14	2
Aichi Biodiversity Target 15	2
Aichi Biodiversity Target 16	2
Aichi Biodiversity Target 17	2
Aichi Biodiversity Target 18	2
Aichi Biodiversity Target 19	2
Aichi Biodiversity Target 20	2
Linkages of Biodiversity Targets with SDGs	2
Section V. Description of the national contribution to the achievement of the targets of the Global Strategy for Plant Conservation (completion of this section is optional)	2
Section VI. Additional information on the contribution of indigenous peoples and local communities (completion of this section is optional)	2
Section VII. Updated biodiversity country profiles	2
Stakeholders engagement in 6NR	2
Annexes	2
Project Photos	2
- J	

#### Acronyms and Abbreviations

ABT	Aichi Biodiversity Targets
AVJCF	Aage V. Jensen Charity Foundation
BAFs	Bioaccumulation factors from sediment
BAFw	Bioaccumulation factors from water
BCF	Bioconcentration factor
BRAC	Building Resilience of the Agriculture Sector to Climate.Change in Iraq
CBD	Convention of Biological Diversity
CMS	Convention of Migratory Species
CITES	Convention on International Trade in Endangered Species of Wild Fauna and
	Flora
EPIB	Environmental Protection and Improvement Board
EPPO	European Plant Protection Organisation
ETM+	Enhanced Thematic Mapper
FAO	Food and Agriculture Organization
GCA	General Customs Authority
GEF	Global Environmental Facility
GIS	Geographic Information System
GMOs	Genetically Modified Organisms
GOI	Government of Iraq
GRIIS	Global Register of Introduced and Invasive Species
GSDG	Committee od SDGs in Governorates
IBA	Important Bird Area
IGCO	Iraqi Green Climate Organization
I-GEO	Biogeochemical index
ISIS	Islamic State in Iraq and Syria
IMA	Iraqi Media Authority
IMN	Iraqi Media Network
INC	Initial National Communication
iNDC	Iraq's Nationally Determined Contributions
IPA	Important Plant Area
IPBES	Intergovernmental science-policy Platform on Biodiversity and Ecosystem
	Services
ISSG	Invasive Species Specialist Group
IUCN	International Union for Conservation of Nature
KAP	Knowledge, Attitude and Practice
KBA	Key Biodiversity Area
KRG	Kurdistan Regional Government
MEMAC	Mutual Assistance for Maritime Emergency
MoA	Ministry of Agriculture
MoC	Ministry of Culture
MODIS	Moderate Resolution Imaging Spectroradiometer
MoE	Ministry of Education
MoFE	Ministry of Finance and Economy

MoHEnv	Ministry of Health and Environment
MoHESR	Ministry of Higher Education and Scientific Research
MoI	Ministry of Transport
MoIA	Ministry of Interior Affairs
MoP	Ministry of Planning
MoT	Ministry of Trade
MoTA	Ministry of Tourism and Antiquities
MoWR	Ministry of Water Resources
MoAWR	Ministry of Agriculture and Water Resources
NBSAP	National Biodiversity Strategy and Action Plan
NBTs	National Biodiversity Targets
NC-NPA	National Committee of the Natural Protected Areas
NDP	National Development Plan
NESAP	National Environmental Strategy and Action Plan
NGOs	Non-Governmental Organizations
NI	Nature Iraq
NP	National Park
NSPE	National Strategy on Poverty Eradication
OIE	World Organization for Animal Health
OSRP	Oil Spill Response Plan
PA	Protected Area
PLI	Pollution load index
PSR	Pressure-State-Response
PWHF	Persian Wildlife Heritage Foundation
ROPME	Regional Organization for Protection of Marine Environment
SDGs	Sustainable Development Goals
SSAP	Single Species Action Plans
TDS	Total dissolved solids
TESSA	The Toolkit for Ecosystem Services Site-Based Aseessment
TK	Traditional knowledge
TSP	Total suspended particles
UNDCC	United Nations Convention to Combat Desertification.
UN-Environmnet	United Nations Environment Program
UNFCCC	UN Framework Convention on Climate Change
WHO	World Health Organization
,, 110	,, one nouter of fundation

## Section I. Information on the targets being pursued at the national level

#### I. Information on the targets being pursued at the national level

My country has adopted national biodiversity targets or equivalent commitments in line with the Strategic Plan for Biodiversity 2011-2020 and the Aichi Targets

Or

L

 My country has not adopted national biodiversity targets and is reporting progress using the Aichi Biodiversity Targets.

## National Biodiversity Target 1 (NBT1): By 2020, 25% of urban and rural people have awareness of the status of biodiversity, its benefits for people, the pressures that affect it, and the actions they can take for its conservation and sustainable use.

#### Rationale for the national target

This target aims to achieve a better knowledge about biodiversity and its importance for the well-being of people, it involves consistent nationwide promotion and education efforts to build public consensus and raise awareness of the importance of biodiversity conservation, the wise use of biological resources and of the actions they can take to conserve and use it sustainably, which in turn enhances the conditions for securing biodiversity for the future.

This target set a deadline of 2020 to raise awareness about biodiversity for at least 25% of urban and rural populations in Iraq. The awareness about biodiversity in a sample of the urban and rural population must be assessed with robust sampling in order to assess the 25% threshold that will allow meeting the target.

There is a need to understand the current levels of biodiversity awareness and develop and implement effective and targeted communication plans that explain the diverse values of nature.

#### Level of application

National/federal Subnational – KRG

#### Relevance of the national targets to the Aichi Biodiversity Targets

#### Main related Aichi Biodiversity Targets

$\boxtimes 1$	6	11	16	
$\Box 2$	7 [	12	17	'
3	8 [	13	18	
4	9[	14	19	)
5	10 [	15	$\Box 20$	)

ABT 1: By 2020, at the latest, people are aware of the values of biodiversity and the steps they can take to conserve and use it sustainably. Addressing the direct and underlying drivers of biodiversity loss will ultimately require behavioural changes by individuals, organizations and governments.

#### **Other related Aichi Biodiversity Targets**

1	6	] 11	16
2		]12	17
3	8	] 13	🖂 18
4	9	] 14	🖂 19
5	10	] 15	$\Box 20$

#### Other relevant information

This target is based on the importance of raising the level of awareness of environmental issues to society, establishing a sense of individual and collective responsibility for preserving and improving biodiversity. In addition, the target encourages national voluntary efforts to preserve biological diversity and catalyses the role of the media in educating members of society about the need to care for the environment. Understanding gender differentiated biodiversity practices could potentially enhance conservation as well as the evidence needed to ensure future equality. Biodiversity conservation efforts become more effective and efficient when women and vulnerable groups are empowered to participate as equals (examples of tasks and actions: information sharing and generation; education and training; technology transfer; organizational development; financial assistance; policy development).

If gender is not taken into consideration, this will risk an increase in the loss of biodiversity, due to mismanagement and unsustainable use, and the loss of important traditional knowledge, skills and experiences.

Among men and women, biodiversity is closely connected to development, access to resources, incomegenerating activities, food, and essential household products., from this perspective, the disciplines of biodiversity and gender overlap and are clearly linked.

**Stakeholders involved in this target** are Governmental institutions from national and local levels and a range of, non-governmental associations are as follows:

MoHEnv, MoHESR, MoE, MoC, IMN, MoAg, MoWR, MoP, Governmentes Councils, KRG/EPIB, NGOs.

#### Strategies and Plans in which this national target has been included:

Environmental awareness is included in the NESAP (2013-2017) in a wide range of perspectives and in the main strategic goals namely: (i) protection and sustainable use of biodiversity; (ii) development of an institutional and legal frame work in the environmental sector which includes increased awareness; (iii) many planned programs to increase environmental awareness in other areas like air pollution, climate change and desertification.

#### Relevant websites, web links, and files

NESAP (2013-2017). Pdf <u>www.moen.org</u>/6NR/strategies and plans

## National Biodiversity Target 2 (NBT 2): By 2020, 50% of policy makers and planners have awareness of the status of biodiversity, its benefits for people, the pressures that affect it, and the actions they can take for its conservation and sustainable use.

#### Rationale for the national target

This objective aims to target policy makers, planners and officials to better understand the biodiversity and its importance to people's well-being. The threshold of 50% (higher than for the general public) has been set to signify that the level of awareness on biodiversity issues by those people influencing the choices and future economic development of the country must reach much higher standards because their actions are crucial to achieving rapid change in natural resource management. These officials in the government are categorised as "drivers of change". They will have the potential to mainstream biodiversity in the relevant Ministries' plans and strategies to promote sustainable environment management and economic development.

Engagement by decision makers from the ministries responsible for the environment and biodiversity management can be achieved through capacity building (e.g. training, workshops, networking etc.), which will lay the foundation for change in the understanding of the value of biodiversity and the solutions to ensure effective conservation and sustainable use.

#### Level of application

⊠National/federal ⊠ Subnational – KRG

Relevance of the national targets to the Aichi Biodiversity Targets Main related Aichi Biodiversity Targets

1 🛛	6	] 11	16
$\square 2$	7 [	12	17
3	8 [	] 13	18
4	9 [	14	19
5	10	] 15	20

ABT 1: By 2020, at the latest, people are aware of the values of biodiversity and the steps they can take to conserve and use it sustainably. Addressing the direct and underlying drivers of biodiversity loss will ultimately require behavioural changes by individuals, organizations and governments.

#### **Other related Aichi Biodiversity Targets**

1		6	] 11	16
2		7 🖂	]12	17
3	$\boxtimes$	8	] 13	18
4		9	] 14	19
5		10	] 15	20

#### Other relevant information

#### Stakeholders involved in this target:

All Ministries in Federal Government and KRG related Ministries.

#### Strategies and Plans in which this national target has been included:

Refer to NBT1

### National Biodiversity Target 3 (NBT 3): By the end of 2015, a national survey of tools used for public awareness of biodiversity is completed.

#### Rationale for the national target

In order to ensure effective management of biodiversity people need awareness of the values of biodiversity and the steps they can take to conserve and use it sustainably. Addressing the direct and underlying drivers of biodiversity loss will ultimately require behavioural changes by individuals, organizations and governments. In order to plan for a programme that addresses this gap, there is a need for production of various communication tools that are effective and target oriented. There is a need to conduct a comprehensive review of all available awareness tools used by related institutions including media and NGOs to disseminate information on biodiversity.

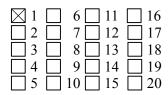
NESAP (2013-2017) referred to component IV on environmental awareness and education related to modern technologies of communications (e.g. social networking) as a strategic goal.

#### Level of application

⊠National/federal ⊠ Subnational – KRG

Relevance of the national targets to the Aichi Biodiversity Targets

#### Main related Aichi Biodiversity Targets



ABT 1: By 2020, at the latest, people are aware of the values of biodiversity and the steps they can take to conserve and use it sustainably. Addressing the direct and underlying drivers of biodiversity loss will ultimately require behavioural changes by individuals, organizations and governments.

#### **Other related Aichi Biodiversity Targets**

1	6 🗌 11	16
$\Box 2$	7 🗌 12	17
3	8 🗌 13	🖂 18
4	9 🗌 14	🖂 19
5	10 🗌 15	$\Box 20$

#### Other information

#### Stakeholders involved in implementing this target:

MoHEnv, MoC, MoWR, MoHESR, MoE, KRG, IMN, NGOs

**Strategies and Plans in which this national target has been included:** Refer to NBT1

National Biodiversity Target 4 (NBT 4): By 2020 the use of tools (films, publications, educational programmes, guidance materials, and training) for raising awareness of biodiversity is improved with locally defined, area based and targeted awareness programs (e.g. governorate level).

#### Rationale for the national target

Increasing knowledge in environmental sciences plays a crucial role in the future of society. Therefore, improving the means of awareness of the environment will contribute effectively to increasing knowledge for a sustainable future society. In order to develop an effective action plan for raising awareness, the programs have to be specifically tailored to the needs and particular situations that exist across various governorates, and target people, needs and priorities; therefore context-dependent tools are important in achieving effective action.

#### Level of application

⊠National/federal ⊠ Subnational – KRG

Relevance of the national targets to the Aichi Biodiversity Targets

#### Main related Aichi Biodiversity Targets

1	6 🗌 1	l 🗌 16
$\Box 2$	7 🗌 12	2 🗌 17
3	8 🗌 1	3 🗌 18
4	9 🗌 14	4 🗌 19
5	10 🗌 1:	5 🗌 20

ABT 1: By 2020, at the latest, people are aware of the values of biodiversity and the steps they can take to conserve and use it sustainably. Addressing the direct and underlying drivers of biodiversity loss will ultimately require behavioural changes by individuals, organizations and governments.

#### **Other related Aichi Biodiversity Targets**

1	6	] 11	16
$\square 2$	7	] 12	17
3	8	] 13	🖂 18
4	9 🖂	] 14	19
$\boxtimes 5$	10	] 15	20

#### Other information

#### Stakeholders engaged with the implementation of this target

MoHEnv, MoC, MoHESR, MoA, MoE, KRG, IMA, (e.g. Nature Iraq, IGCO).

#### Strategies and Plans in which this national target has been included:

Refer to NBT1.

National Biodiversity Target 5 (NBT 5): By the end of 2020, produce a GIS database of the extent, condition (i.e. healthy or degraded) and protection status of the natural (not altered by human intervention), semi-natural and human modified habitats of Iraq has been developed.

#### **Rationale for the national target**

Sustainable long-term functioning ecosystems in Iraq require urgent action to conserve, protect and restore high quality habitats and to reduce the multiple pressures on them. NBT 5 was designed in order to aid progress in positive management for the natural environment in Iraq. The GIS database is aimed at enabling multiple different metrics to be compared across the same land area in order to make informed management and policy decisions.

The aim is to include threats and protection status of habitats within the geographic information system which will facilitate the monitoring of the assessment of the rate of loss and degradation. This goal will help those interested in acquiring technical skills to create and maintain the geographical database.

#### Level of application:

National/federal

#### Relevance of the national targets to the Aichi Biodiversity Targets

#### Main related Aichi Biodiversity Targets

1	6	11	16
$\Box 2$	7 [	12	17
3	8	13	18
4	9	14	19
$\boxtimes 5$	10[	] 15	20

ABT 5: By 2020, the rate of loss of all-natural habitats, including forests, is at least halved and where feasible brought close to zero, and degradation and fragmentation is significantly reduced.

#### **Other related Aichi Biodiversity Targets**

1		6 🛛 11	16
$\Box 2$		7 🗌 12	17
3		8 🗌 13	18
4	$\boxtimes$	9 🗌 14	🖂 19
5		10 🗌 15	20

#### Other relevant information

In order to assess the rate of loss and the degradation of the habitats in Iraq there are key points to address. Habitats in Iraq are not all 'natural' meaning that most of them have been partially or totally modified by human intervention, nevertheless they are providing essential services to people; for this reason, all habitats need to be included in the assessment foreseen by this target. Their extent is relatively easy to be assessed using spatial mapping tools like GIS. However, this necessitates capacity building in Iraq of technological skills in order to build and maintain suitable GIS databases.

#### Stakeholders involved in this target:

There is a need to involve an array of stakeholders in this target which included: MoHEnv, MoP, MoA, MoWR, Universities and Research Institutions, KRG and NGOs (e.g. Nature Iraq and Iraqi Green Climate Organization).

#### Strategies and plans for which this national objective has been incorporated:

NDP (2018-2022), chapter 10 on Environmental Sustainability/situation analysis, on Biological Diversity

#### Relevant websites, web links, and files

NDP 2018-2022 https://mop.gov.iq/en/page/view/details?id=88 KBA report 2017 https://www.amazon.com/Key-Biodiversity-Areas-Iraq-Nature/dp/0988651467 National Biodiversity Target 6 (NBT 6): By the end of 2020, the reasons for loss and degradation (i.e. the species that used to be present in that habitat are not there anymore, and the services that the people expected or used are reduced or absent) of each of the natural (not altered by human intervention), semi-natural and human modified habitats of Iraq have been identified to inform conservation actions.

#### Rationale for the national target

Iraq needs to assess the status, trends and distribution of species and key natural habitats in order to protect the natural capital of the country and the associated ecosystem services that are of benefit to people. An understanding of the drivers of loss and degradation of these species and habitats is needed to guide action (such as policy instruments and land management) to safeguard against further loss and degradation.

#### Level of application

National/federal

#### Relevance of the national targets to the Aichi Biodiversity Targets

#### Main related Aichi Biodiversity Targets

1	6 🗌 11	16
$\Box 2$	7 🗌 12	17
	8 🗌 13	
4	9 🗌 14	19
$\boxtimes 5$	10 🗌 15	20

ABT 5: By 2020, the rate of loss of all-natural habitats, including forests, is at least halved and where feasible brought close to zero, and degradation and fragmentation is significantly reduced.

#### **Other related Aichi Biodiversity Targets**

1		6 🗌 11 🔲	16
2		7 🗌 12 🔲	17
		8 🗌 13 🔲	
4	$\boxtimes$	9 🗌 14 🗌	19
5	$\boxtimes$	10 🗌 15 🗌	20

#### Other relevant information

One starting point for the assessment of threats to biodiversity in Iraq comes from the IUCN Red List of Threatened Species. Six hundred and forty-eight species occurring in Iraq have had the threats to them assessed and the top 10 threats associated with those 648 species are shown in Figure 1-1. The three commonest (identified) major categories of threat come from "Pollution", "Biological Resource Use"

and from "Human and Commercial Development". These categories are those used in the Red List assessment process and it is important to note that multiple threats can be linked to the same species as well as to habitats (see Fig 1-2). The latter links to the value of different habitats in one way (the species they support) but further work is needed.

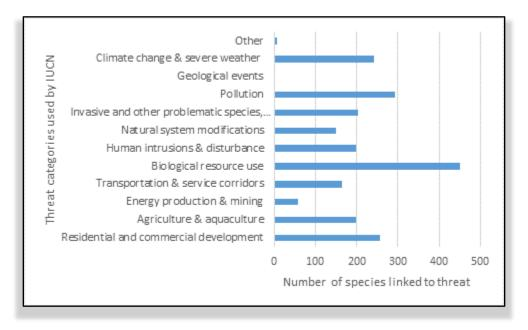
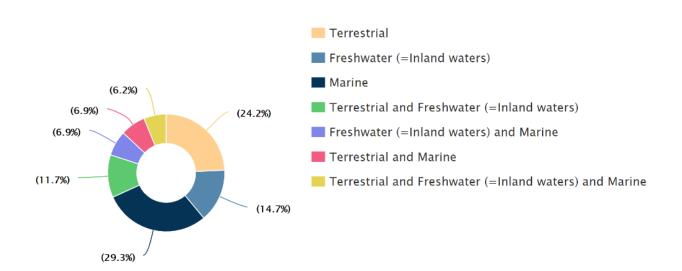


Figure 1-1 Top 10 threats associated with the 648 species for which threats have been assessed on the IUCN Red List of



Systems

Figure 1-2 Breakdown of the 648 species on the IUCN Red List of Threatened Species in Iraq (data downloaded on 10/04/2019) by habitat.

Six hundred and forty-eight species occurring in Iraq have had the threats to them assessed and the most frequently cited threats are shown in Figure 1-1 above. The three commonest (identified) major categories of threat come from "Pollution", "Biological Resource Use" and from "Human and Commercial Development".

#### At a national level the creation of a target for threats has involved the following stakeholders:

MoHEnv, MoP, MoA, MoWR, MoHESR, KRG, NGOs.

### National Biodiversity Target 7 (NBT 7): By the end of 2016, major pressures on forest ecosystems have been identified and studied.

#### **Rationale for the national target**

Forests are considered renewable resources that can provide provisioning services for humans and support higher levels of biodiversity than other terrestrial ecosystems. They play an important role in the conservation of natural resources, in addition to the many environmental, social and economic benefits provided by forests (e.g. carbon stores, firewood for cooking, enhanced soil structure relative to unforested slopes). Deforestation is a major driver in the loss of biological resources and a major contributor to climate change. Forests in Iraq are currently facing several threats such as windthrow and fires, serious forest pests or diseases, damage by livestock and wild animals. Climate change is associated with reductions in annual rainfall rates and therefore increases in drought which threaten forests and increase fire risk.

Some examples of the forests benefit in Iraq:

- Preserving the aesthetics of nature and the environment is one of the pillars of development and instrumental in the promotion of tourism, which contributes to the national economy.

- Preserving the soil of the lands, mountains and valleys of the Kurdistan region from erosion because of rainfall and floods.

- Provide jobs opportunities for local people through forest investment, like (timber), one of the ecosystem services.

This target aims in the short-term to review the main threats and pressures that the few forest ecosystems of Iraq are suffering. As a first step all the forest ecosystems must be identified and possibly mapped, then through both field and desktop surveys the pressures and threats that are affecting them will be identified, listed and studied (meaning that the drivers of these pressures and the possibilities to remove them also will be identified).

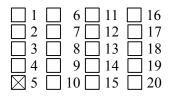
According to statistics of the Ministry of Agriculture and water resources in KRG 56% of the forests and pastures of the province of Sulaymaniyah have been exposed to fires during the last eight years, and that the largest proportion of fires were located in the province of Halabja (*Source: Rudaw satellite channel* <u>,http://www.rudaw.net/arabic/kurdistan/110720184).</u>

#### Level of application

⊠National/federal ⊠ Subnational – Kurdistan Region

#### Relevance of the national targets to the Aichi Biodiversity Targets

#### Main related Aichi Biodiversity Targets



ABT 5: By 2020, the rate of loss of all-natural habitats, including forests, is at least halved and where feasible brought close to zero, and degradation and fragmentation is significantly reduced.

#### **Other related Aichi Biodiversity Targets**

🖂 1		6	] 11	16
$\square 2$	$\boxtimes$	7	] 12	17
3	$\boxtimes$	8	] 13	18
4		9	] 14	19
5		10	] 15	$\Box 20$

#### Other relevant information

Where are the forests in Iraq?

The distribution of forests in Iraq is focussed in the north and east of the country and is illustrated in Figure 1-3 below.

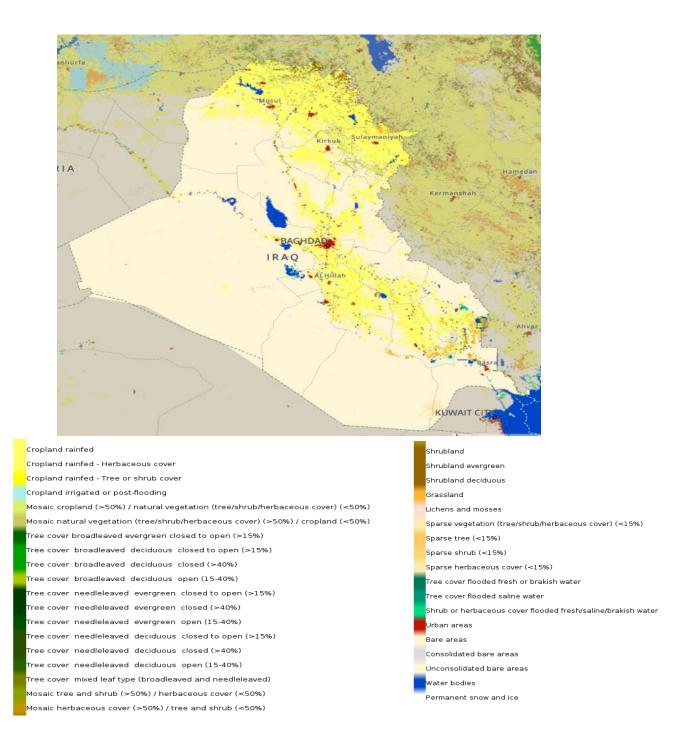


Figure 1-3 The forest cover in Iraq is limited to a small area in parts of the east and north of the country. European Space Agency Climate Change Initiative, Land Cover Project. 2017. 300m Annual Global Land Cover Time Series from 1992 to 2015. Retrieved from <u>http://maps.elie.ucl.ac.be/CCI/viev</u>. Accessed through UN Biodiversity Lab, (05/12/2018). www.unbiodiversity.org.

**Main stakeholders involved in this target**: MoHEnv, MoA, MoP, MoHESR, MoWR, KRG, NGOs

#### Plans and Strategies related to this Target:

NESAP (2013-2017). NDP (2018-2022). KRG vision 2020. MoA strategic plan 2015-2025.

#### Relevant websites, web links, and files

NESAP (2013-2017) <u>www.moen.org</u>/6NR/ Strategies and plans

*KRG vision 2020* <u>http://cabinet.gov.krd/p/page.aspx?l=12&s=000000&r=409&p=325&h=1&t=0</u>

NDP 2018-2022 https://mop.gov.iq/en/page/view/details?id=88

## National Biodiversity Target 8 (NBT 8): By the end of 2020 legislation has been enacted to address major pressures on forest ecosystems and their local species and to promote their sustainable management, restoration and conservation.

#### **Rationale for the national target**

One mechanism for the protection of forests, the rationale for this target, is through legislation to protect forests and reduce the threats to them.

The achievement of the target will only involve the issuance of the legislation; however, it is essential that every new legislation act issued, or any review of existing legislation, is carefully monitored both in its implementation and enforcement. The target links directly with two national challenges:

- Addressing the pressures that affect forest ecosystems through the updating of existing legislation.
- Applying protection and enforce the legislation that has been enacted.

#### Level of application

National/federal Subnational – Kurdistan regional Government/Iraq

#### Relevance of the national targets to the Aichi Biodiversity Targets

#### Main related Aichi Biodiversity Targets

1	6[	11	1	6
$\Box 2$	7 [	12		17
3	8 [	13		18
4	9 [	14		19
$\boxtimes 5$	10 [	15		20

ABT 5: By 2020, the rate of loss of all-natural habitats, including forests, is at least halved and where feasible brought close to zero, and degradation and fragmentation is significantly reduced.

#### **Other related Aichi Biodiversity Targets**

$\boxtimes 1$		6[	🛛 11	16
$\square 2$	$\boxtimes$	7 [	12	17
3		8 [	13	18
4		9 [	14	19
5		10 [	15	20

#### Other relevant information

Although there is relatively little forest cover in Iraq, as many ecotypes are unsuitable for trees (refer to Sec II NBSAP A.4.d, which found 1.4 % is the percentage of Forest Area (Artificial & Nature) to the Iraqi land, there is some evidence which suggests a decline in tree cover (see Figure 1-4).

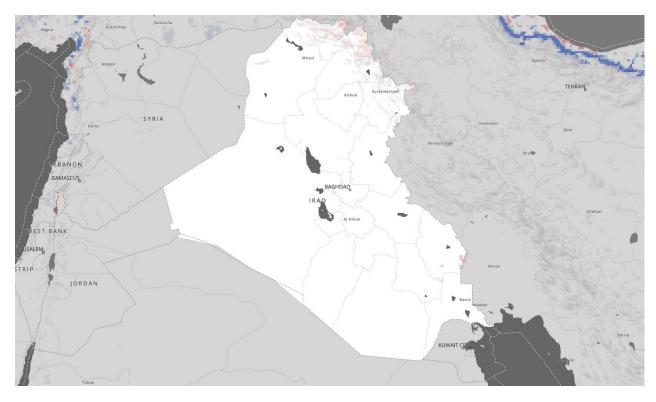


Figure 1-4 Change in tree canopy coverage from 1982-2016. Iraq is shown in white and surrounding countries in grey (white areas show no change in cover) but some areas in the north-east and south-east have lost tree cover over this period. Areas in

red indicate tree cover change: the darker the red the more canopy lost with most areas showing a loss of c10-20%. Data downloaded from UN Biodiversity Lab on 05/12/2018 with original data presented in <u>https://www.nature.com/articles/s41586-018-0411-9</u>.

There is therefore a need to control the decline of forests due to natural and human factors through legislation. Underlying reasons for this include:

- The need to provide protection to forests from a number of human interventions (overgrazing, logging, accidents like fire, etc.)
- The need to protect forest biodiversity from loss.

#### Main stakeholders:

MoHEnv, MoA, KRG / MoAWR.

### National Biodiversity Target 9 (NBT 9): By the end of 2020, about 1,000 square km of desertified shrub land and grassland have been restored

#### **Rationale for the national target**

Desertification refers to land degradation in arid, semi-arid and dry sub-humid areas which arise due to various factors (e.g. climate, anthropogenic activities). Important to note that desertification does not refer to the natural expansion of existing deserts. Desertification has increased over recent decades, creating negative impacts on environmental, economic and social levels for many world nations. Iraq has been affected by desertification due to several drivers: climate change, low rainfall levels, overgrazing of natural pastures, illegal urban expansion to agricultural land, unsustainable farming practices and old irrigation techniques. The increasing deterioration of Iraqi rivers (e.g. reductions in water flow due to upstream dams) have also increased desertification which has now reached areas that once were among the world's most fertile agricultural areas.

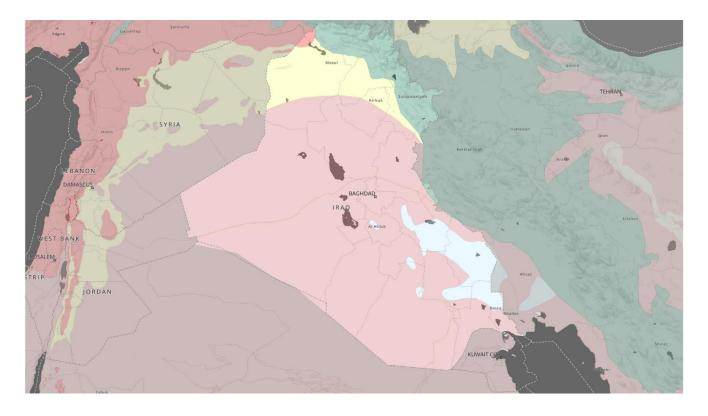


Figure 1-5 Ecoregions of Iraq as defined by Ecoregions 2017 (Dineirstein et al. 2018) – downloaded from UN Biodiversity lab website on 30/10/2018) (Iraq is covered by three different Biomes: pale yellow shows temperate grasslands, savannas and grasslands; pink shows deserts and xeric shrublands; light blue shows flooded grasslands and savannas).

#### The following stakeholders have been involved in this target,

#### MoHEnv, MoA, MoWR, MoP, MoT/IOMS, MoHESR.

A key action that has resulted from this Target is a GEF funded project entitled "Sustainable Land Management for Sustainable Livelihoods in the Degraded Areas of Iraq". The project planned to commence implementation on Aug 2019. Its main goal is to identify approximately 1000 square kilometers of desert shrubs which will be subsequently repaired with the latest advanced technologies, maintained in the long term and act as a demonstration for reclamation of desertified areas in Iraq.

#### Level of application.

X National/federal

#### Relevance of the national targets to the Aichi Biodiversity Targets

#### Main related Aichi Biodiversity Targets.

1	6	] 11	16
2	7 [	12	17
3	8	13	18
4	9 [	14	19
$\boxtimes 5$	10 [	] 15	20

ATB 5: By 2020, the rate of loss of all-natural habitats, including forests, is at least halved and where feasible brought close to zero, and degradation and fragmentation is significantly reduced.

#### **Other related Aichi Biodiversity Targets**

1		6	] 11	16
2	$\boxtimes$	7 🗌	] 12	17
3		8	] 13	18
4		9 🛛	14	19
5		10 🖂	15	20

#### Other relevant information

The lack of reclamation of agricultural land has led to the deterioration of the land through the exacerbation of salinization of soil and deterioration of natural vegetation which led to the formation of sand dunes, especially in the central and southern areas, as well as the impact of wars on the surface crust of the land.

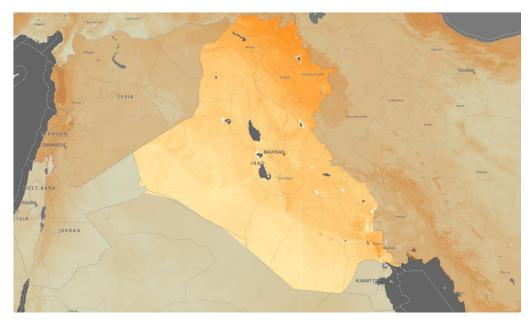


Figure 1-6. The distribution of carbon in the soil in Iraq is high in the north and east (part of UN Biodiversity lab website on 30/10/2018).Note the darker the orange color the higher the Soil Organic Carbon content (with highest values in the north-east of 100 Tons per hectare and lowest in the west and south of 5-10 Tons per hectare).

#### Strategies and Plans in which this national target has been included

NESAP (2013-2017)

Strategic Objective III: Reduce land degradation and combat desertification.

National Action Program to Combat Desertification in Iraq (2015) includes a national plan on drought, desertification and a sand combat management framework with lists of proposed projects for sand dune stabilization, land cover and ecosystem rehabilitation.

NDP (2018-2022) chapter 8 focused on agriculture development challenges; chapter 10 considered the development of the use of alternative sources in agriculture (clean agriculture) as an objective.

#### Relevant websites,

- The Strategic Plan of the United Nations Convention to Combat Desertification (2008-2018).pdf
- NESAP (2013-2017) .pdf
- National Action Program to Combat Desertification in Iraq (Arabic).pdf

www.moen..org/6NR/strategies and Plans

NDP (2018-2022).pdf https://mop.gov.iq/en/page/view/details?id=88

# National Biodiversity Target 10 (NBT 10): By the end of 2016, a national monitoring programme is established for identification of the main sources and diffusion paths of chemical and physical pollutants in the natural ecosystems and the effects of pollution on natural ecosystems.

#### **Rationale for the national target**

Issues linked to both water scarcity and pollution have been reported in Iraq. Known sources of pollution include industrial wastewater, effluents from agricultural runoff, and sewage discharge. Climate change exacerbates water scarcity through high temperatures, low rainfall and high evaporation rates, and frequent implications on water resources in terms of consumption and pollution and consequently deterioration of water quality. These factors tend to increase the rate of salinity in rivers and cause land desertification and drought. Pollution has been frequently mentioned as one of the threats to a range of species and protected areas (refer to Sec II NBSAP A.4.b).

Iraq's coastal waters are characterized by high fertility which attracts fish during the breeding period. Migratory fish migrate from the Gulf to Iraqi waters entering via the Shatt al-Arab, Khor al-Zubayr and the marshes during high sea levels. In recent years, the issue of oil pollution in Iraq's ports has increased significantly. There have been many factors which have caused great damage to Iraq's territorial waters

and may cause disruption of the biodiversity through the spread of hydrocarbons into the aquatic environment.

In light of the armed conflicts experienced by Iraq over recent decades, oil pollution was frequently noted as a result of acts of sabotage of oil transport lines, the outbreak of fires, the production and transport and leakage of large quantities of hazardous and toxic chemicals, and the spread of mines in large areas of military action zones and their impact on ecosystems.

Air pollution in Iraq is considered a major environmental problem and faces many challenges such as the increase in population accompanied by an increase in transportation. In addition, there are a range of other factors associated with increased human population growth including: more factories (e.g. to produce construction materials like cement, bricks, asphalt); power generation plants; construction work; industrial pollution generated mainly from oil refining and extraction. Other impacts of climate change include weather fluctuations, such as dust and sand storms, resulting in the emission of large amounts of solid suspended particles that impact on the ecosystem and human health.

The issues linked to pollution described above necessitate actions to reduce emission levels. Actions need to be based on sound evidence of the quantities and spatial patterns of pollution and its impact on natural ecosystems. There is a network of both water and air quality monitoring stations (refer to Sec II NBSAP action A.4.e) which are can be used to guide actions. Both networks require expansion to increase coverage across Iraq.

#### Level of application

National/federal Subnational – Kurdistan region

#### Relevance of the national targets to the Aichi Biodiversity Targets

#### Main related Aichi Biodiversity Targets

1	6	] 11	16
2	7 [	12	17
3			18
4	9 [	14	19
5	10 [	15	20

ABT 8: By 2020, pollution, including from excess nutrients, has been brought to levels that are not detrimental to ecosystem function and biodiversity.

#### **Other related Aichi Biodiversity Targets**

$\boxtimes 1$	6[	11		16
2	7 [	12	2	] 17
3	8 [	13	; [	] 18
$\boxtimes 4$	9[	14		19
5	10 [	🛛 15	; [	20

#### Other relevant information

-

Additional reasoning for the creation of this target included:

- Absence of studies on the impact of the pollutants on the natural ecosystems in Iraq.
  - Environmental pollution impact on economic growth rates, for example:
    - 1. Discharge of pollutants into rivers and the subsequent uptake into fish tissues leading to the deterioration of this resource;
    - 2. Water scarcity and its consequences for increasing salinity rates in inland parts of Iraq, which cause the destruction of species (such as endemic and migratory birds and the extinction of native plant species);
    - 3. Unsustainable land management and over-exploitation of the soil through the unsustainable use of chemical fertilizers and pesticides.

#### Main stakeholders involved with this target:

MoHEnv, MHEST, MoA, MoWR, MoP, Governorates councils, KRG related institutions.

#### Strategies and Plans related to this Target:

NESAP (2013-2017). NDP (2013-2017).

#### Websites and links

NESAP 2013-2017.pdf www.moen.org/6NR /strategies and plans

NDP 2013-2017.pdf https://mop.gov.iq/en/static/uploads/9/pdf

## National Biodiversity Target 11(NBT 11): By the end of 2018 environmental standards are issued and enforced for prevention and control of priority pollutants in the natural ecosystems (not altered by human intervention).

#### Rationale for the national target

Environmental standards are necessary to protect the environment from pollution. Pollution is one of the main threats to individual species and ecosystems. Such standards are a key component of sustainable development. The criteria used for standards need to be based on scientific principles aimed at mitigating environmental hazards and risks to the environment. Iraq is one of the first countries in the region to prepare legislation that preserves the environment (e.g. for water resources where the regulation of river conservation from pollution was adopted in 1967 and subsequent legislation on air pollution, noise and

protecting soil from solid waste pollution). The aim of this target is to develop and enforce water and air quality guidelines/standards, and pollution concentration thresholds to protect natural ecosystems.

#### Level of application

National/federal Subnational – Kurdistan region

#### Relevance of the national targets to the Aichi Biodiversity Targets

#### Main related Aichi Biodiversity Targets

1		6[	11	16
2		7 [	12	17
3	$\boxtimes$	8 [	13	18
4		9 [	14	19
5		10 [	15	20

ABT 8: By 2020, pollution, including from excess nutrients, has been brought to levels that are not detrimental to ecosystem function and biodiversity.

#### **Other related Aichi Biodiversity Targets**

$\boxtimes 1$	6[	11	16
2		12	17
3		13	18
$\boxtimes 4$		14	19
5	10 🛛	3 15	20

#### Other relevant information

The idea behind creating the target was to reduce the negative environmental impacts to accepted levels in accordance with national legislation and international environmental standards.

The country needs to:

- 1. Determine pollution levels in natural ecosystems.
- 2. Reduce pollution to levels that are not detrimental to natural ecosystems.
- 3. Identify highly polluted sites in natural ecosystems.
- 4. Establish protected areas to improve the quality of the environment.

#### Stakeholders involved in this Target:

MoHEnv, KRG/ EPIB, legal Authorities, Environment and health Parliament Committee, councils of Ministries.

#### Strategies and plan related to the Target:

NESAP (2013-2017). KRG vision 2020. NDP 2018-2022.

#### Websites and links

NESAP (2013-2017) www.moen.org/6NR/strategies and reports

*KRG vision 2020* http://cabinet.gov.krd/p/page.aspx?l=12&s=000000&r=409&p=325&h=1&t=0

NDP 2018-2022 https://mop.gov.iq/en/page/view/details?id=88

KRG legislation <u>www.moen.org</u>/6NR/legislation

### National Biodiversity Target 12 (NBT 12): By the end of 2014, a regulation is issued for the establishment of protected areas in Iraq.

#### Rationale for the national target

Protected areas are a key tool for the protection of the natural environment (including biodiversity) and the associated benefits for humans (e.g. ecosystem services) that are derived from natural resources. Most protected areas have been established for the protection of terrestrial animals, woodlands, wetlands or other habitats. This target is already accomplished since the protected areas law was issued in March 2014 (Law No 2 of 2014). In the same year, according to the law and as a step forward for its implementation, the National Committee of the Natural Protected Areas (NC-NPA) was established.

#### Level of application

National/federal Subnational -Kurdistan region

#### Relevance of the national targets to the Aichi Biodiversity Targets

#### Main related Aichi Biodiversity Targets

1	6 🖂	] 11	16
2	7	] 12	17
3		] 13	
4	9	] 14	19
5	10 🗌	] 15	20

ABT 11: By 2020, at least 17 per cent of terrestrial and inland water areas, and 10 per cent of coastal and marine areas, especially areas of particular importance for biodiversity and ecosystem services, are conserved through effectively and equitably managed, ecologically representative and well-connected

systems of protected areas and other effective area-based conservation measures and integrated into the wider landscapes.

#### **Other related Aichi Biodiversity Targets**

1	6[	11		16
2	7 [	12	$\boxtimes$	17
3	8 [	13	$\boxtimes$	18
4	9[	14		19
$\boxtimes 5$	10 [	15		20

#### **Other relevant information**

Two pieces of legislation underpin the establishment of protected areas in Iraq. The Environment Law No. 27 of 2009. The Protected Areas Law was enacted and became effective in March 2014 (Law No. 2 of 2014).

Law No.8 in 2008 related to environmental protection and improvement in KRG and the regulation of establishment of natural reserves in KRG with the establishment of regulation No 9 in 2011. A committee from MOAWR, MoI, MOFE, EPIB with experts are responsible for assessing the nominations related to establishment of protected areas and approvals in KRG.

Stakeholders involved in the process of establishing protected areas in Iraq:

MoHEnv, MoA, MoWR, MoP, MoTA, MoHESR, MoE, IMA, Civil Society Organizations, KRG related institutions.

Action by these stakeholders resulted in the formation of the National Committee of the Natural Protected Areas (NC-NPA) which was established in 2015. The committee meets regularly and studies the proposals of sites put forward as protected areas, and other steps to be taken by following up site management after declaration and establishment of a protected area.

#### Strategies and plans in which this national target has been included:

NESAP (2013-2017). NSPE (2018-2022)/ Activity 4.4 Environmental Tourism in Protected Areas. NDP 2018-2022, chapter 10 Environmental Sustainability / Goal 3 Protection of Ecosystems.

#### Relevant websites, web links, and files

NESAP (2013-2017) <u>www.moen.org</u>/6NR/strategies and plans

NSPE (2018-2022).pdf (in Arabic) <u>https://mop.gov.iq/static/uploads/1/pdf/</u> NDP 2018-2022 <u>https://mop.gov.iq/en/page/view/details?id=88</u>

## National Biodiversity Target 13 (NBT 13): By the end of 2014, at least three training workshops on protected areas management have been conducted.

#### **Rationale for the national target**

The management plan for protected areas aims to identify actions, measures and choices to be implemented to achieve the goals and objectives for each protected area. Management plans are characterized by the flexibility that covers a specific period of time and is updated at regular intervals. These management plans require training courses for those responsible for implementation of actions ; the commitment and organizational skills from institutional bodies includes the financial allocations for the process; and finally, to build capacity in protected area management by developing regulatory expertise of stakeholders. It is also necessary to prepare training workshops for decision makers to highlight the importance and increase capacity in knowledge of how to designate protected areas for the conservation of biological diversity and their associated ecosystem services.

#### Level of application

National/federal

#### Relevance of the national targets to the Aichi Biodiversity Targets

#### Main related Aichi Biodiversity Targets

1	6	11	16
2	7 [	12	17
3	8 [	13	10
4	9[	14	19
5	10[	15	20

ABT 11: By 2020, at least 17 per cent of terrestrial and inland water, and 10 per cent of coastal and marine areas, especially areas of particular importance for biodiversity and ecosystem services, are conserved through effectively and equitably managed, ecologically representative and well connected systems of protected areas and other effective area-based conservation measures, and integrated into the wider landscape and seascapes.

#### **Other related Aichi Biodiversity Targets**

$\boxtimes 1$	$\square$	6	] 11	$\square$	16
$\boxed{2}$			12		17
3		8	] 13	$\square$	18
4		9	] 14		19
5		10	15	$\square$	20

#### Other relevant information

#### Stakeholders involved in action for this target:

MoA, MoWR, Civil Society Organizations, Provincial Councils, MoHEnv with the directorates of Environment in the Governorates, NGOs, KRG and related institutions.

#### **Relevant strategies and plans**:

NESAP (2013-2017). NDP (2018-2022). NSPE 2018-2022)/ Activity 4.4 Environmental tourisms in protected areas. KRG vision 2020.

#### Relevant websites, web links, and files

NESAP (2013-2017).pdf KRG vision 2020 www.moen.org/6NR/strategies and plans

NSPE (2018-2022).pdf (in Arabic) https://mop.gov.iq/static/uploads/1/pdf/

NDP 2018-2022 https://mop.gov.iq/en/page/view/details?id=88

# National Biodiversity Target 14 (NBT 14): By the end of 2016 a study and GIS maps of the most sensitive habitats (i.e. under high level of threats and containing high numbers of globally threatened species) have been developed.

#### **Rationale for the national target**

Similar to many parts of the world there are clear drivers of loss to biodiversity in Iraq. The threats to both habitats and species are the subject of action in Iraq and are further outlined in (refer to Sec II NBSAP A.4.b). Examples of fragile environments along with the sensitive habitats and threatened species they support include the following areas: the Zagros Mountains Forest Steppe, Middle East Steppe, Mesopotamian Shrub Desert and Tigris-Euphrates alluvial Salt Marsh.

Progress has been made in the development of a GIS database. For example sources of information have been identified: (i) spatial coordinates entered into GIS for Protected Areas (already designated by Iraqi government; global protected area database) and those proposed or waiting to be designated (e.g. as identified by Nature Iraq in 2017 Key Biodiversity Area assessment report); (ii) sources for a range of datasets for environmental variables such as forest cover, biome, threats to biodiversity have been identified from <u>https://unbiodiversitylab.org/</u>); (iii) GIS spatial maps available for 1388 species (83 of which are threatened as of 10/04/2019) are available to downloaded from <u>https://www.iucnredlist.org/</u>.

#### Level of application

X National/federal

#### Relevance of the national targets to the Aichi Biodiversity Targets

#### Main related Aichi Biodiversity Targets

1	6	$\boxtimes$	11	16
$\Box 2$	7		12	17
3	8		13	18
4	9		14	19
5	10		15	20

ASBT 11: By 2020, at least 17 per cent of terrestrial and inland water areas, and 10 per cent of coastal and marine areas, especially areas of particular importance for biodiversity and ecosystem services, are conserved through effectively and equitably managed, ecologically representative and well connected systems of protected areas and other effective area-based conservation measures and integrated into the wider landscapes and seascapes.

#### Other related Aichi Biodiversity Targets.

1	$\square$	6[	11	16
2		7 [	∑ 12	17
3		8 [	13	18
4		9[	14	19
$\boxtimes 5$		10 [	15	20

#### Other relevant information

Due to the large number of environmental threats to habitats and important species, assessment of sensitive habitats and threatened species is required throughout the country for the preparation of a database and mapping of sensitive habitats. However, the lists of data sources identified above are a good start to identifying key data sets.

#### Stakeholders involved in this work include:

MoHEnv, MoP, MoA, and a range of academic institutions. We have also incorporated information from international organizations (namely International Union for the Conservation of Nature and United Nations Development and United Nations Environment Programme).

#### **Relevant strategies and plans:**

- NDP (2013-2017) - NESAP (2013-2017)

#### Relevant websites, web links, and files

NESAP (2013-2017).pdf

www.moen.org/6NR/Strategies and plans

NDP 2013-2017.pdf https://mop.gov.iq/en/static/uploads/9/pdf

## National Biodiversity Target 15 (NBT 15): By the end of 2020, ten new protected areas have been gazetted and established.

#### Rationale for the national target

Protected areas are an important tool for preserving biodiversity, reducing extinction risk of threatened species and ensuring ecosystem services, in the areas designated, can provide multiple benefits to humans. Earth is currently undergoing the 6<sup>th</sup> Extinction Phase of species (with man contributing substantially to it through a range of activities such as deforestation, farming intensification, hunting etc.) and so protected areas are a vital way to help slow or halt these declines.

Protection of biodiversity also helps to conserve genetic resources for current and future generations, through drawing borders around these sites and granting them formal legal protection. Such areas also need suitable management plans to maximize the gains that can come from them. A network of sites is needed to ensure robust and resilient protection.

#### Level of application

X National/federal

Relevance of the national targets to the Aichi Biodiversity Targets

#### Main related Aichi Biodiversity Targets

1	6 🖂 11	16
$\Box 2$	7 🗌 12	17
3	8 🗌 13	18
4	9 🗌 14	19
5	10 🗌 15	20

ABT 11: By 2020, at least 17 per cent of terrestrial and inland water areas, and 10 per cent of coastal and marine areas, especially areas of particular importance for biodiversity and ecosystem services, are conserved through effectively and equitably managed, ecologically representative and well-connected systems of Protected Areas and other effective area-based conservation measures and integrated into the wider landscapes and seascapes.

#### **Other related Aichi Biodiversity Targets**

1	$\boxtimes$	6 🗌 1	16
$\Box 2$		7 🖂 12	2 🗌 17
3		8 🗌 13	3 🗌 18
4		9 🗌 14	4 🗌 19
$\boxtimes 5$		10 🗌 15	5 🗌 20

#### Other relevant information

Several pieces of legislation underpin the establishment of protected areas in Iraq. First, the Environment Law No. 27 of 2009. Second, the Protected Areas Law was enacted and became effective in March 2014 (Law No. 2 of 2014). Third, Law No. 8 of 2008 is for the environmental protection and improvement in KRG and the regulation of establishment of natural reserves in the Kurdistan Region of Iraq and its management No. 9 of 2011. The speed with which protected areas are being formally ratified would benefit from a more streamlined approach. The current area of land under legal protection in Iraq is only 2% and while a long list of sites (17 of world protected areas database and 82 from the Key Biodiversity Area assessment report, published in 2017) await formal designation they are, yet, not legally protected.

The stakeholders involved in action for this target include:

MoHEnv, MoA, MoWR, MoP, MoTA, MoHESR, MoE, IMA, Civil Society Organizations, KRG related institutions.

#### **Relevant strategies and plans:**

NESAP (2013-2017).

KRG vision 2020.

#### Relevant websites, web links, and files

NESAP (2013-2017) <u>www.moen.org</u>/6NR/ strategies and plans

*KRG Vision 2020* <u>http://cabinet.gov.krd/p/page.aspx?l=12&s=000000&r=409&p=325&h=1&t=0</u>

The Environment Law No. (27) of 2009 Protected Area Law No. (2) of 2014 KRG legislation www.moen.org/6NR/Legislation National Biodiversity Target 16 (NBT 16): By the end of 2016, a national assessment is published of the state of provisioning, regulating and cultural services supplied by natural ecosystems and their importance for rural and urban people and on management options to be developed for the sustainable supply of ecosystem services.

#### Rationale for the national target

Ecosystems in Iraq provide a wide range of services for humans living in both urban and rural environments. Examples of ecosystem services provided by the natural environment include clean air and water, food, raw materials for fuel and building like woods & reeds, medicinal plants and genetic resources. These services are usually categorized into four categories: (i) provisioning services such as the fish that is obtained from a marsh or from the sea; (ii) regulating services, such as those provided by marshes which naturally absorb seasonal floods, and moderation of drought at local scales; (iii) supporting services, such as those provided by pollinating insects to crops; and (iv) cultural services such as aesthetic and heritage values.

Ecosystems in Iraq are exposed to many threats, such as climate change and water scarcity, that have led to a degradation of these natural systems. The ability of natural habitats to provide these key ecosystem services is continuing to decline, due to their loss and degradation, and compounded by stresses from climate change (examples provided in Table 1-1 below). It is necessary to know the services provided by the major ecosystems in Iraq, to categorise their type and beneficiaries, and to develop a methodology for managing and using them in a sustainable manner that reduces threats to them. These are presented in the NBSAP and later in this document. The objective of this target is to list and assess, according to this categorization, all the services provided by Iraqi natural systems, together with suggesting possible options for their sustainable use.

#### Level of application

☑ National/federal
 ☑ Subnational – Kurdistan region

#### Relevance of the national targets to the Aichi Biodiversity Targets

#### Main related Aichi Biodiversity Targets

1	6[	11	16
2	7 [	12	17
3	8 [	13	18
4	9 [	∑ 14	
5	10 [	15	20

ABT 14: By 2020, ecosystems that provide essential services, including services related to water, and contribute to health, livelihoods and wellbeing, are restored and safeguarded, taking into account the needs of women, indigenous and local communities, and the poor and vulnerable.

#### **Other related Aichi Biodiversity Targets**

$\boxtimes 1$	$\square$	6 🗌 1	11	16
2		7 🗌 1	12	17
3		8 🗌 1	13	18
4			14	19
5		10 🗌 1	15	20

#### Other relevant information

This national target has been established and adopted based on the information and data contained in the Fourth National Report and the Fifth National Report namely:

- 1. The existence of major environmental systems "core environmental zones" covering most of the country, these systems contain important and key biodiversity and ecosystems that provide services to the people of Iraq.
- 2. Ecosystems are rapidly deteriorating and are being eroded in non-sustainable ways although the environmental quality of some areas have been improved, such as the Marshlands.
- 3. Exposure to the effects of climate change, desertification and lack of water imports from neighbouring countries that have degraded the environment.

#### Main stakeholders engaged in this Target are:

MoHEnv, MoA, MoWR, MoP, Universities and researches institutions, NGOs, KRG/ MoAWR and EPIB, Governorate/Provincial Councils.

#### This Target is included in national plans and strategies:

-Consolidated Management Plan of The Ahwar of Southern Iraq (2014). -NSPE 2018-2022 / First Outcome: Higher and sustainable income from work for the poor with related activities that are consistent with sustainable development. -NDP plan 2018-2022/ Chapter 4: Environmental Sustainability/ Biodiversity.

#### **Examples of Ecosystem Services** (e.g. to illustrate Table 1-1)

Examples in rural areas are presented below include: (i) provisioning services provided by reeds for Marsh Arabs for housing, boats and other infrastructure; (ii) provisioning services from natural pest enemies, for example those living in natural habitats surrounding wheat fields (e,g, in 2016 49% of agricultural land area in Iraq were used for growing wheat (FAO statistics http://www.fao.org/faostat/en/#data/QC) are plagued by Sunn Pest (particularly *Eurygaster Integriceps*); (iii) regulating services are provided by marshlands by removing pollution from river water flowing into the marshes. Examples in urban areas include: (a) the cultural services provided by parks in urban areas (mental and physical well-being of using parks); (b) the role of green infrastructure in reducing pollution levels in urban areas which has associated benefits for human health.

Ecosystem Service	Threats	Proposed action
(1) Pollination of crops by insects (see Figure 2-33)	Climate change, pesticides, lack of natural habitats in surrounding areas	Increase the extent of natural habitats surrounding crops to enable insect- pollinators to visit crops
(2) Water quantity	Upstream dams blocking quantity of water in key river systems and restricting flow to downstream agricultural areas and marshlands	Sustainable water resources management and bilateral cooperation with riparian countries
(3) Water quality	Pollution from waste water effluents and agricultural run-off	Environmental Law enforcement and public awareness
(4) Green infrastructure in urban areas	New developments	Integrate green infrastructure into national development planning
(5) Use of reeds for human buildings and other buildings (Marsh Arabs)	Climate change (increased droughts)	Formal protection of marshland areas

Table 1-1 some key ecosystem services in Iraq, key threats to them and proposed broad actions

#### Relevant websites, web links, and files

Consolidated management plan of the Ahwar of Southern Iraq: Refuge of Biodiversity and Relict Landscape of the Mesopotamian Cities .pdf www.moen.org/6NR/strategies and plans

NSPE (2018-2022).pdf (in Arabic) <u>https://mop.gov.iq/static/uploads/1/pdf/</u>National Development Plan 2018-2022 (Arabic).pdf

NDP 2018-2022 https://mop.gov.iq/en/page/view/details?id=88

#### National Biodiversity Target 17 (NBT 17): By the end of 2018 a national strategy/subnational strategy are established for the sustainable management of ecosystems to supply important ecosystem services for rural and urban people.

#### Rationale for the national target

The purpose of this target is to develop a national strategy and local strategies for the purpose of conservation of natural habitats to ensure viable functioning ecosystems that can provide services for the benefit of people in Iraq. This step comes after the main ecosystem services and the natural habitats that supply them have been identified nationally (refer to Sec II NBSAP A.2.g).

#### Level of application

National/federal

#### Relevance of the national targets to the Aichi Biodiversity Targets

#### Main related Aichi Biodiversity Targets

1	6 [	1	1	16
2	7 [	1	2	17
3	8 [	1	3	18
4		∑ 1		
5	10 [	1	5	20

ABT 14: By 2020, ecosystems that provide essential services, including services related to water, and contribute to health, livelihoods and wellbeing, are restored and safeguarded, taking into account the needs of women, indigenous and local communities, and the poor and vulnerable.

#### **Other related Aichi Biodiversity Targets**

$\boxtimes 1$	$\square$	6[	11	16
$\square 2$		7 [	12	🖂 17
3		8 [	13	18
4		9[	14	19
5		10 [	15	20

#### Other relevant information

National target 17 has been established and adopted based on the information and data included in the fourth and fifth national reports. In brief this includes the following:

- 1. The mapping of major ecosystems "main ecoregions" covering the vast majority of the country.
- 2. These ecosystems services are rich in biodiversity and provide environmental services to the community (refer to Sec II NBSAP A.4.f).
- 3. Description of the rapid deterioration of natural ecosystems whilst, in contrast, some ecosystems have been enhanced in recent times (e.g. through reflooding of the Iraqi Marshes).
- 4. Impact of climate change, desertification and lack of water resources from neighboring countries has been outlined.

#### Relevant stakeholders involved in this target:

MoHEnv, MoA, MoWR, KRG/EPIB, Universities and research institutions, NGOs.

#### This Target is included in the national plans and strategies:

Integrated Management Plan for the Marshlands of Southern Iraq: a haven for biodiversity and ancient landscapes in the cities of Mesopotamia (see section one: action plans-strategic objective 3-1).

4<sup>th</sup> National Report on Biodiversity.
5<sup>th</sup> National Report on Biodiversity.
Relevant websites, web links, and files

iq-nr-04-en.pdf iq-nr-05-en.pdf <u>www.moen.org</u>/6NR/Reports

Integrated Management Plan for the Marshlands of Southern Iraq: A haven for biodiversity and ancient landscapes in the cities of Mesopotamia.).pdf <a href="http://www.moen.org/6NR/Strategies">www.moen.org/6NR/Strategies</a> and Plans

# National Biodiversity Target 18 (NBT 18): By the end of 2017, legislation is enacted to control the introduction and diffusion of non-native species into the natural environment.

#### **Rationale for the national target**

Iraq is connected to the wider international community through the importation of goods and materials. There are relatively weak controls of non-native species transmission across the Iraqi borders. This may have been the cause of several alien species occurring in Iraq, therefore it is necessary for legislation to prevent the spread of invasive species which can be effectively implemented . The effectiveness of the legislative provision depends on the commitment of the involved institutional bodies and on the capacity of the institutional power to implement and enforce the provisions.

There are 14 species listed in the IUCN Red List under the category 'introduced' in Iraq (refer to Table 1-2 below).

			Red List	
Class	Genus	Species	status	Population trend
AVES	Acridotheres	tristis	LC	Increasing
MAGNOLIOPSIDA	Bauhinia	purpurea	LC	Stable
MAGNOLIOPSIDA	Bauhinia	variegata	LC	Stable
ACTINOPTERYGII	Clarias	gariepinus	LC	Unknown
MAGNOLIOPSIDA	Eclipta	prostrata	LC	Stable
ACTINOPTERYGII	Heteropneustes	fossilis	LC	Stable
ACTINOPTERYGII	Hypophthalmichthys	nobilis	DD	Decreasing
MALACOSTRACA	Macrobrachium	nipponense	LC	Stable
LILIOPSIDA	Paspalum	distichum	LC	Unknown
GASTROPODA	Potamopyrgus	antipodarum	LC	Stable
AVES	Psittacula	krameri	LC	Increasing
MAGNOLIOPSIDA	Robinia	pseudoacacia	LC	Increasing
MAGNOLIOPSIDA	Sphaerophysa	salsula	LC	Stable
MAMMALIA	Suncus	murinus	LC	Stable

Table 1-2 List of species classified as 'introduced' in Iraq on the IUCN Red List (<u>https://www.iucnredlist.org/</u>). The class of each species and its Latin name are shown here. Also shown are the Red List status (LC = Least Concern;). The trends in populations of each species (as assessed by the IUCN) are shown in the final column. Not all introduced species have been either assessed on the IUCN Red List, or even if they are, have not (yet) been linked with Iraq. Non-native species are sometimes well adapted and rapidly spread across native ecosystems which can result in a large number of environmental and economic problems. Two species that have had significant impacts (that are not on the IUCN Red List) are the blooming of the water hyacinth *Eichhornia crassipes* and the spread of the fish *Coptodon zilli*. Due to the potential negative impacts of non-native species on the indigenous biological diversity in Iraq, national cross-border control and surveillance is required to reduce the spread of non-domestic species in the natural environment is required. The effectiveness of the legislative depends on the commitment of the institutional bodies involved and on their capacity to implement and enforce the provisions.

Article 8E of the Convention on Biological Diversity (CBD) calls on the Member States to prevent the introduction of invasive species that threaten ecosystems, habitats and species, and to control their spread and disposal.

#### Level of application

⊠National/federal

#### Relevance of the national targets to the Aichi Biodiversity Targets

#### Main related Aichi Biodiversity Targets

1		6	11	16
$\square 2$		7 [	12	17
3		8 [	13	18
4	$\boxtimes$	9[	14	19
5		10 [	15	20

ABT 9: By 2020, invasive alien species and pathways are identified and prioritized, priority species are controlled or eradicated, and measures are in place to manage pathways to prevent their introduction and establishment.

#### **Other related Aichi Biodiversity Targets**

1		6		11	16
$\Box 2$		[	$\ge$	12	17
3	$\boxtimes$	8 [		13	18
4		9 [		14	19
5		10		15	20

#### Other relevant information

Some invasive alien species can have devastating effects on native animal and plant species, causing extinction and impact on natural capital and ecosystem services. Many alien species have been recorded

in Iraq, some of which have become threatened with native species and competition for habitat. Iraq does not have national legislation regulating the trade of transboundary species or controlling the presence of invasive alien species, and therefore there is a pressing need for the establishment of legislation to support this target.

#### Main stakeholders involved with the implementation of this Target:

MoHEnv, MoA, MoT, MoWR, MoF / General Customs Authority, MoI, KRG related institutions.

#### This Target is included in national plans and strategies:

NESAP (2013-2017) / Component III: Bio safety and security/ Alien invasive species within Iraqi environments/p46

NDP (2013-2017) / Chapter4 / Sectoral Development

#### Relevant websites, web links, and files

NESAP (2013-2017) <u>www.moen.org</u>/6NR/strategies and plans

NDP 2013-2017.pdf https://mop.gov.iq/en/static/uploads/9/pdf

## National Biodiversity Target 19: (NBT 19): By the end of 2020 the list of invasive species of Iraq and their impacts and invasion pathways have been published.

#### **Rationale for the national target**

Invasive Alien species are one of the causes of extinction of native species. Local species may be classified as invasive if they are not native to a specific location, and the species reaches sufficient abundance to cause damage to the environment, human economy or human health. Invasive species are considered one of the drivers of biodiversity loss in many ecosystems. Also, they may cause economic and social losses through its threat to food security and drinking water supply as well as to human health and economic development.

Good progress in achieving this target has already been achieved by compiling a national list of non-native or invasive species with the support of ISSG (Invasive Species Specialist Group) of IUCN within the framework of the Iraqi 5th National Report to the CBD. This list needs to be further refined and completed, especially in relation to the invasiveness status of many non-native species. Invasion pathways need to be described in order to target actions to control focal species.

#### Level of application

X National/federal

Subnational – KRG

#### Relevance of the national targets to the Aichi Biodiversity Targets

#### Main related Aichi Biodiversity Targets

1		6[	11	16
2		7 [	12	17
3		8 [	13	18
4	$\boxtimes$	9 [	14	19
5		10 [	15	20

ABT 9: By 2020, invasive alien species and pathways are identified and prioritized, priority species are controlled or eradicated, and measures are in place to manage pathways to prevent their introduction and establishment.

#### **Other related Aichi Biodiversity Targets**

1		6 [	11	16
$\Box 2$		7 [	$\boxtimes 12$	17
3	$\boxtimes$	8 [	13	
4		9 [	14	19
5		10 [	15	20

#### Other relevant information

Main stakeholders involved with implementation this target

MoHEnv, MoA, MoWR, Universities and Research Institutions, KRG related institutions, NGOs (e.g. Iraqi Green Climate Organisation, Nature Iraq).

#### This Target is included in national plans and strategies:

NESAP (2013-2017) /Strategic objective V/ Protection and sustainability use of Biodiversity

#### **Relevant websites**

NESAP 2013-2017. pdf <u>www.moen.org/</u>6NR/strategies and plans

# National Biodiversity Target 20 (NBT 20): By the end of 2020 the list of threatened species of Iraq has been published and an action plan for the conservation of priority species is produced

#### Rationale for the national target

The Earth is entering the 6<sup>th</sup> extinction phase of biodiversity loss and so protection of species threatened with extinction is important. The set of threatened species, at a global scale, that is supported by Iraq is determined by the IUCN Red List of Threatened Species. The IUCN classifies species into different codes for their risk of extinction. Those species classed as either "Critically Endangered", "Endangered" or "Vulnerable" are collectively referred to as threatened (refer to Figure 1-7 below).

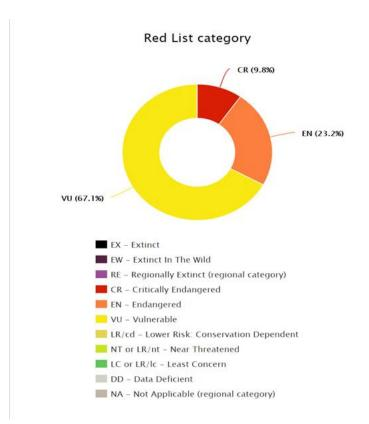


Figure 1-7 There are 82 species classified as threatened at the global scale (classified as either Critically Endangered, Endangered or Vulnerable) in Iraq. Data downloaded from IUCN Red List on 12/11/2018.

The national target focuses on the state of each species within country. Some species not included in the IUCN Red List for Threatened Species (i.e. not included in the 82 species shown in Figure 1-2) are included in the National List (e.g. because they are threatened within Iraq but may be common elsewhere). For each species on the national Native Threatened Species List, drafting of Single

Species Action Plans SSAP are in process. These plans are aimed at improving habitats status and, reducing pressures on these species that could provide more protection for the native threatened species in Iraq and improve the conservation status of the species. Actions are also linked with other targets, for example, there are also five designated protected areas in Iraq, 18 in the process of designation and 82 sites identified that could be future such areas for species conservation (refer to NBSAP A.2.a).

This target requires the continued collection of new knowledge about Iraqi species, an update and analysis of recent assessments and surveys, in order to evaluate the conservation status of species whose status is recognized as critical nationally. At the national level there is also a need for action plans for species conservation.

Iraq is a signatory state to several environmental international conventions such as the Convention of Migratory Species (CMS), Convention of International Trade of Endangered Species of Fauna and Flora (CITES), and Ramsar Convention which is closely linked to this national target.

#### Level of application

X National/federal

Relevance of the national targets to the Aichi Biodiversity Targets

#### Main related Aichi Biodiversity Targets

1	6	] 11	16
$\Box 2$	7 🖂	] 12	17
3	8	] 13	18
4	9 🗌	] 14	19
5	10	] 15	20

ABT 12: By 2020 the extinction of known threatened species has been prevented and their conservation status, particularly of those most in decline, has been improved and sustained.

#### **Other related Aichi Biodiversity Targets**

1	6	11	16
2	7	12	17
3		🖂 13	18
4	9	14	19
5 🖂	10	15	20

#### **Other relevant information**

The main source of information concerning endangered species in Iraq are derived from:

- 1. Peer-reviewed and grey literatures. Both come from a combination of NGOs, government and academics.
- 2. Data from check-lists from amateur naturalists.

3. Global data sets (e.g. IUCN Red List of Threatened Species)

## At a national level, the development of a target for threatened species has involved the following stakeholders:

MoHEnv, MoA, MoWR, Universities and Research Institutions, KRG related inistitutions, NGOs.

## National Biodiversity Target 21 (NBT 21): By 2020 legislation for the conservation of threatened species is issued and enforced.

#### Rationale for the national target

National environmental challenges and threats have increased significantly in the last ten years. This issue has influenced the country's national environmental strategies. The exploitation of natural resources, development pressures (e.g. building infrastructure), climate change and habitat degradation are the main threats that led to biodiversity loss and changing of species conservation status (Fig 1-1 above). Lack of specific legislation concerning threatened species and the weakness of the environmental legislation's enforcement are additional challenges that led to the formation of this national target. Implementation of the NBT 21 and enforcing the legislation until 2020 is expected to enhance and improve conservation of threatened species.

#### Level of application

National/federal

#### Relevance of the national targets to the Aichi Biodiversity Targets

#### Main related Aichi Biodiversity Targets

1			16
$\square 2$	7 🖂	12	17
3	8	] 13	18
4		14	
5	10	] 15	20

ABT 12: By 2020 the extinction of known threatened species has been prevented and their conservation status, particularly of those most in decline, has been improved and sustained.

#### **Other related Aichi Biodiversity Targets**

	6 🖂	11	16
2	7	12	17
3	8 🖂	13	18
4	9 🗌	14	19
$\boxtimes 5$	10	15	20

#### Other relevant information

The Fourth National Biodiversity Report (2010) in chapter II (page 69-72) provided detailed information about the environmental legislation status, which helped to identify gaps and needs for adoption of specific legislation for threatened species. This was also mentioned in the Fifth National Biodiversity Report and NBSAP (2014).

After the ratification of Iraqi Environment law, issued in 1997, several laws and bi-laws were issued by the Iraqi Parliament from 2006 to 2010. Specifically, law on the protection of wild animals No. 17 in 2010 included regulations prohibiting the (illegal) hunting activities of threatened Iraqi species.

The stakeholders involved in this target include:

MoHEnv, MoA, KRG/MoAWR and EPIB, MoHESR.

#### Strategies and Plans related to this Target

NBSAP (2015-2020)

#### Relevant websites, web links, and files

law on protection of wild animals No. 17 for 2010. Pdf (in Arabic) <u>www.moen.org</u>/6NR/legislation

NBSAP (2015-2020).pdf <u>www.moen.org</u>/6NR/strategies and plans

# National Biodiversity Target 22 (NBT 22): By the end of 2020, a survey of indigenous and local communities' traditional knowledge, use and practices relevant for the conservation and sustainable use of biodiversity is published.

#### **Rationale for the national target**

TK includes the body of knowledge built by indigenous and local communities over generations. Traditional Knowledge (TK) can contribute to both the conservation and the sustainable use of biodiversity. TK is especially important in ensuring the variety of biodiversity and natural resource management practices required for adaptation to climate change impacts. To achieve ABT 18, Iraq must

assess how well TK has been integrated and reflected in different phases of the implementation of the CBD convention, assess the degree of participation of indigenous and local communities, identify mechanisms for improving the integration of indigenous and local communities, and adopting participatory approaches to local-level decision making.

This target involves the participation and cooperation of the local authorities and institutions besides local conservation groups and NGOs. The first step is to carry out surveys that will cover the whole country, as much as is feasible. Target questionnaires have been used to collect the relevant information about the way in which local communities are using and benefitting from the services provided by ecosystems and on their traditional ways to conserve and improve the environment.

#### Level of application

National/federal

Subnational – KRG

#### Relevance of the national targets to the Aichi Biodiversity Targets

#### Main related Aichi Biodiversity Targets

1		] 11		
2	7 [	12		17
3	8 [	13	$\boxtimes$	18
4	9[	14		19
5	10 [	15		20

ABT18: By 2020, the Traditional Knowledge, innovations and practices of indigenous and local communities relevant for the conservation and sustainable use of biodiversity, and their customary use of biological resources, are respected, subject to national legislation and relevant international obligations, and fully integrated and reflected in the implementation of the Convention with the full and effective participation of indigenous and local communities, at all relevant levels"

#### **Other related Aichi Biodiversity Targets**

21	6 🛛 11	16
$\Box 2$	7 12	17
3	8 13	
4	9 🖂 14	19
5	10 15	20

#### Other relevant information

RUTZOLIJIRISAXIK<sup>(1)</sup> provides voluntary guidelines for the preparation of TK relevant for the conservation and sustainable use of biological diversity. This document is based on: (i) an ad-hoc openended inter-sessional working group on article 8(j) and related provisions of the Convention on Biological Diversity /Tenth meeting on Dec,2017 taking into account the development in various international bodies, instruments, programmes strategies, standard, guidelines, reports and processes of relevance; (ii)

<sup>&</sup>lt;sup>(1)</sup>Rutzolijirisaxik means Returning to one's place of origin" in the local traditional language, Maya Kaqchikel

#### Sixth National Report to Convention on Biological Diversity

an analysis of the information received on good practices and actions undertaken at various levels, including through community-to-community exchanges, to repatriate, receive and restore relevant for the conservation and sustainable use of biological diversity; (iii) the report of the experts meeting on the preparation of TK relevant to the conservation and sustainable use of the biological diversity; (iv) the annex to the decision XII/19, containing the objective, purpose, scope and guiding principles for repatriation.

#### Stakeholders engaged with development and adoption of this Target:

MoHEnv, MoC, MoTA, Environment Researchers, Governorates Councils, KRG relevant institutions, NGOs.

## National Biodiversity Target 23 (NBT 23): By 2016 a Resource Mobilization Plan for implementation of the NBSAP is established and implemented.

#### Rationale for the national target

This target is essential to achieve all nationabtl targets and to implement the NBSAP. To achieve this target there is a need to understand the current national actions relating to biodiversity (and their economic costs), including expenditures that harm biodiversity and identify the full costs of implementing NBSAP and associated actions. There is also a need to develop a detailed resource mobilization plan based on the resource mobilization strategy (2015-2020) (refer to <u>http://www.biodiv.be/iraq</u>), that identifies a wide range of finance actors, mechanisms and opportunities for mobilizing biodiversity resources.

#### Level of application

National/federal

#### Relevance of the national targets to the Aichi Biodiversity Targets

#### Main related Aichi Biodiversity Targets

1		6	11	16
$\square 2$		7	12	17
3		8	13	18
4	$\square$	9	14	19
$\Box 5$	$\square$	10	15	20

#### **Other related Aichi Biodiversity Targets**

1		6	] 11	16
$\square 2$		7 🖂	] 12	17
3	$\boxtimes$	8	] 13	18
4		-	] 14	19
5		10	] 15	20

#### Other relevant information

Although there is no action identified in the National Strategy of Biodiversity and Action Plan 2015-2020 for this target, a range of actions have, nevertheless, been undertaken which are outlined below.

There is no special budget allocated for NBSAP implementation as Iraq faced after 2015 economy crises with low international oil prices and a poorly diversified economy, vulnerable security situation and political instability that continue to slow economic growth and divert government expenditures for social and economic services to defence, thus negatively affecting Ministries annual budget allocation.

Survey cost and staff salaries are covered by their Ministries (for example the Environment Fund in MOHENV) or from the budget of governorates that uses finances collected from fines and taxes resulting from an application of the law.

External funds from donors or global facilities like GEF, contributed to support countries including Iraq on projects concerned with biodiversity. For example, the GEF funded project "Project for the establishment of a network of Protected Areas in Iraq (Tayeb and Dalmaj)" (2018-2020) with \$4,680,365 GEF funded project "Preparation of the Special National Report -The United Nations Convention on Desertification UNCCD" (2018) with \$70,000. GEF funded project "Sustainable Land Management for Sustainable Livelihoods in the Degraded Areas of Iraq" (2018-2022) with: US \$ 3,410,000. Building

Resilience of the Agriculture Sector to Climate Change in Iraq (BRAC) (2018-2024) funded by IFAD with US \$ 9,999,660.

#### Stakeholders involved with this Target:

MoHEnv, MoF, KRG related Ministries.

Section II. Implementation measures taken, assessment of their effectiveness, associated obstacles and scientific and technical needs to achieve naional targets

# NBSAP A.1.a: By the end of 2016 a national survey is completed to know how many awareness tools (films, documentaries, publications, educational programs, guidance materials and trainings) on environment and biodiversity exist.

## Describe a measure taken to contribute to the implementation of your country's national biodiversity strategy and action plan

An inventory (refer to Annex 1) was established to catalogue existing awareness tools that the Ministries and civil society organizations have developed. These tools were used as part of their efforts of achieving their biodiversity and environment awareness programs. MoHEnv in coordination with related Ministries and NGOs will update this inventory to include all publications, materials, education programs related to the environment in general with a particular focus on biodiversity.

- 1. Two NGOs (Nature Iraq and Iraqi Green Climate Organization) described awareness activities through their web sites and social media.
- 2. MoHEnv and other Ministries published a range of brochures and booklets.
- 3. For a description of training and workshops (refer to NBSAP Action A.1.b and A.1.c).
- 4. Conferences are listed also in Annex 1.

## For the implementation measure, please indicate to which national target or Aichi targets it contributes

NBT 3: By the end of 2015, a national survey of tools used for public awareness of biodiversity is completed.

#### Assessment of the effectiveness of the implementation measure taken in achieving desired outcomes:

Measure taken has been partially effective.

## Please explain the reason of selection and where possible indicate the tools or methodology used for the assessment of effectiveness above

Measure taken has been partially effective because:

The national survey was not completed within the specified period; more efforts are needed for coordination between all stakeholders involved with environmental awareness to update the inventory with awareness tools.

Numbers of awareness tools compiled in the inventory are limited and do not describe in detail the complexities of the environmental issues in Iraq.

#### Other relevant information

**Case Study** 

#### <u>The Role of social media on environmental awareness by undergraduate students from the</u> <u>University of Sulaymaniyah in Iraq</u>

Social media has grown rapidly as a type of online communication tool whereby users make comments, share comments made by others, and put videos, photos and posts on social networking sites. Environmental issues are progressively of higher priority for humanity. Therefore, social media has the potential to be a substantial tool for raising environmental awareness. A study conducted by the media department at the University of Sulaymaniyah aimed to investigate the role of social media in environmental awareness by undergraduate students as an example of student views at higher education institutions.

Most students used this outlet to express their views on environmental awareness and some have published environmental awareness posts on social media using their individual accounts (as opposed to work related accounts). The most popular social media platforms, linked by students to environmental issues, were as follows: (i) Facebook; (ii) YouTube; (iii) Instagram; and (iv) Twitter. The **video** post was well received by most students and the **text** posts favourablyimpressed many students.

Samples were collected randomly from different students at different stages of their degrees (from stage one to stage four). In total 96 students participated and those sampled were chosen randomly with respect to age and gender. Sixty-nine percent of participants were male.

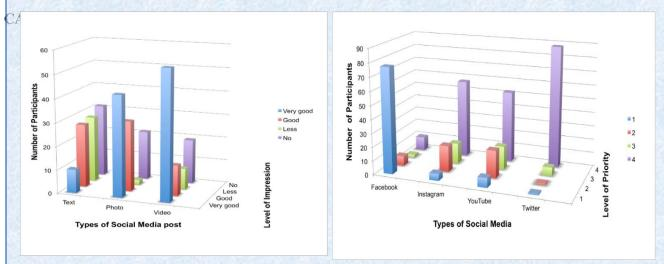


Figure 2-1 Participation by social media post

Figure 2-2 Participation by social media types

For More information

https://www.researchgate.net/publication/307968837 The Role of Social Media on Environmental Awareness of Undergraduate Students in University of Sulaimaniyah in Iraq

#### Obstacles and scientific and technical needs related to the measure taken:

#### Obstacles:

- 1. Financial barriers remain a major hurdle in Iraq as the country is coping with the challenges to recover from the devastation caused by ISIS. Financial allocation for conservation and biodiversity is yet to be considered as a priority.
- 2. Lack of knowledge on biodiversity value and ecosystem services especially at the local level.
- 3. Insufficient work done on achieving the target because of limited coordination between the stakeholders.
- 4. Security conditions across several governorates who were at risk of conflict, was an obstacle, that limited the involvement of these areas.

#### **Requirements:**

- 1. More cooperation is needed between stakeholders (Ministries and NGOs) in conducting advocacy programs.
- 2. Training programs, to relevant NGOs and media institutions on biodiversity conservation and challenges in Iraq.
- 3. Assessment studies are needed on the impact of the awareness tools and programs in changing the behavior of the local communities.
- 4. Technical assistance from international organizations to develop comprehensive locally defined, area based and targeted awareness programs.
- 5. Improved coordination is needed between the research centers and relevant Ministries for sharing information, exchange of ideas on various aspects of conservation and biodiversity management.
- 6. Mainstreaming biodiversity awareness in social media,
- 7. A communication strategy is needed for all related stakeholders to enable effective dissemination of biodiversity awareness to people at national and local levels.

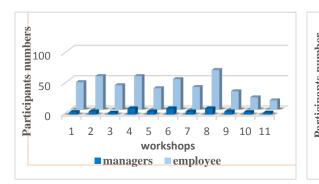
## NBSAP A.1.b :Starting from the Strategy approval (2015), each ministry organizes two annual workshops for their employees and manager in order to raise awareness and update about biodiversity issues.

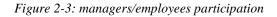
## Describe a measure taken to contribute to the implementation of your country's national biodiversity strategy and action plan

Each ministry was tasked with carrying out two workshops to raise awareness among citizens, especially state employees. Table (2-1) shows the numbers of workshops during the last four years (2015-2018) across ministries including MoHEnv, MoHESR, MoA.

	Workshop Title	Organizers	Date	Participant number
1	Impact of expected drought on plant diversity in Iraq	University of Baghdad / Research Center and Museum of Natural History	21/2/2018	49
2	Biological diversity in the marshes of Iraq	University of Baghdad / Research Center and Museum of Natural History	20/12/2017	60
3	Environment and Biodiversity	Technical Institute / Department of Water Resources Technologies	26/3/2018	43
4	The challenges of the environment and its impact in the Islamic perspective	28/11/2018	65	
5	Scientific symposium on the deterioration of the reality of bees in Iraq	University of Baghdad / Research Center and Museum of Natural History	7/12/2017	40
6	Scientific research is a means to preserve biological diversity and the environment	Society for the Conservation of Genetic Resources and the Iraqi Environment.	25-26/12/2017	60
7	Insects alien to the Iraqi environment	University of Baghdad / Research Center and Museum of Natural History	1/11/2015	42
8	EndangeredIraqiSpeciesMinistry of Health and Environment in cooperationAccording to IUCN listwith the Palm Environment and Agriculture.		14/11/2018	75
9	Convention on International Trade in Endangered Species of Wild Fauna and Flora	rade in Endangered Species of province.		35
10	Convention on International Trade in Endangered Species of Wild Fauna and Flora	Ministry of Health and Environment/ Basra province.	30 /6/2018	24
11	Convention on International Trade in Endangered Species of Wild Fauna and Flora	Ministry of Health and Environment/ Basra province.	24-26/7/2018	18
		Т	otal	511

Table 2-1: workshops undertaken from 2015-2018.





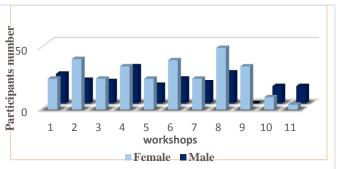


Figure 2-4: Participation by men and women

The results in Figures 2-2 and 2-3 and Table 2-1 show a limited number of Ministries (only five) were engaged in this action; 511 managers and employees participated in 11 workshops since 2015. The rate of participation in Ministries was weighted towards employees (87%) with the remaining number comprising managers. Sixty-two per cent of attendees were women.

## For the implementation measure, please indicate to which national target or Aichi targets it contributes

NBT 2: By 2020, 50% of policy makers and planners have awareness of the status of biodiversity, its benefits for people, the pressures that affect it, and the actions they can take for its conservation and sustainable use.

#### Assessment of the effectiveness of the implementation measure taken in achieving desired outcomes:

Measure taken has been ineffective

## Please explain the reason of selection and where possible indicate the tools or methodology used for the assessment of effectiveness above

Since 2015 few ministries have completed workshops targeted at their staff to raiseawareness about biodiversity challenges, so there is insufficient action to meet this goal.

#### Relevant websites, web links and files

*Workshops folders* <u>www.moen.org/</u>6NR/Awareness

#### Other relevant information,

An example of multi sectors coordination, was an event joining policy makers, academics and experts at a conference on genetic resources conservation held on 27-28 March 2018.

#### Press release Fifth International Scientific Conference on Genetics and the Environment

Under the slogan of scientific research as a means to preserve biological and environmental diversity, the Society for the Conservation of Genetic Resources and the Environment of Iraq held its fifth International Scientific Conference on Genetics and the Environment in cooperation with the Ministry of Health and Environment, the Canadian Institute of Health Sciences and the Palm Environment and Agriculture organization. The conference was held in Baghdad during the period 27-28 March 2018 with the participation of high-level scientific personnel and in the presence of the technical Deputy Minister of the Ministry of Health and Environment of Iraq Dr. Jassim Al-Falahi and the representative of the Canadian Institute Dr. Karim Saher. The conference themes covered the relation between genetic resources and biodiversity, new technology for genetics resources conservation and protection, and the role of government and non-government entities on preserving the genetic resources.



Fig 2-5. Distribution of certificates of attendance at the genetic conference in Baghdad in March 2018.

Refer to http://agerciraq.wixsite.com/agerc/single-post/2018/03/28

#### Obstacles and scientific and technical needs related to the measure taken:

#### **Obstacles:**

- 1. Weak coordination between and among the ministries and the stakeholders as well as the lack of awareness among the decision makers on biodiversity have been major barriers.
- 2. The unstable security situation in many governorates (Kirkuk, Salah al-Din, Mosul, Anbar and Diyala) constrain them in organizing awareness campaigns and technical workshops.
- 3. Awareness programs and capacity building on biodiversity are not considered a priority as Iraq is still recovering from the political and security challenges.

#### Needs:

- 1. More engagement by researchers, academics and experts in relevant conferences and workshops.
- 2. More engagement of NGOs, communities and media in the awareness programs with gender consideration.
- 3. There is a need for financial support to achieve the action.
- 4. More involvement by the international agencies in disseminating good practices and experiences on different biodiversity disciplines.

# NBSAP A.1.c : By 2016 groups, local associations and NGOs have been established to raise awareness among the local and public; also, schools, universities and the media are used to raise awareness among the locals and the public.

## Describe a measure taken to contribute to the implementation of your country's national biodiversity strategy and action plan

1. In 2017, four groups of provincial councils in Muthanna, Babil, Dhi Qar and Baghdad governorates were identified, including the following institutions: Environment Directorates, Directorates of Agriculture, Directorates of Water Resources, Education Directorates, NGOs, Local Media.

The groups mandated on raising awareness of the communities, but due to shortage of financial resources, group members were unable to undertake awareness campaigns.

2. In 2016 the Central Statistical Organization (CSO) and the Kurdistan Region Statistical Office (KRSO) conducted the KAP survey (Knowledge, Attitudes and Practices of the Community Survey) about the uses of water and environmental aspects in Iraq. A total of 5202 people participated in the KAP survey: 3228 from urban areas and 1974 from rural. The survey targeted Iraqi societies in urban and rural areas to assess their knowledge, taking into consideration their sex (male and female), and the different regions in which people lived (south, middle and north). Sampling of participants also accounted for different ages and education backgrounds. All Iraqi's governorates were covered except two (Ninawa and Salah Aldin) because of the security conditions in these governorates at the time of the survey. The full report of KAP is available on the SCO site /Environmental statistics/surveys <u>http://cosit.gov.iq/ar/env-stat/envi-stat.</u>

The KAP survey was conducted during the 1st quarter of 2016, with participation by 552 people, for the specific questions on biodiversity presented in the Table below:

Q1: If yes, what is	QIA	Diversity in living organisms exist in Nature		
biodiversity?	QIB	The difference between terrestrial/land organisms and aquatic ecosystems The diversity of the ecosystems that leads to biological diversity		
	QIC			
	QID	Others, mention		
Q2: What is the importance of	Q2A	Contributes to human well-being and the sustainability of natural resources		
biodiversity to human life?	Q2B	Harms human well-being and the sustainability of natural resources		
	Q2C	Has no impact on human well-being and the sustainability of natural resources		
	Q2D	I don't know		
Q3: How does Q3A		Its effect is beneficial		
biodiversity	Q3B	Its effect is harmful		
affected by water Q3C		Has no effect		
Scarcity?	Q3D	I don't know		

Table 2-2 Examples of the questions on biodiversity in the 2016 KAP survey which sampled communities in both urban and rural areas.

The outcomes of the survey are presented in the Figures below.

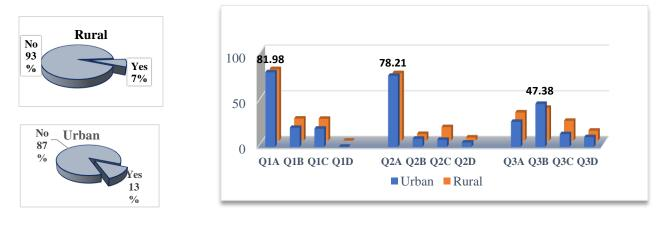


Figure 2-6

Figure 2-7

Figure 2-6: Percentages of responders (Urban, Rural) who reported that they understood the concept of biodiversity Figure 2-7 Percentages of responders (Urban, Rural) to the questions on biodiversity

Presented in figure 2-7 from urban and rural areas (number of participants was 426 for urban and 126 for rural). The y-axis shows percentage of participants who responded positively.

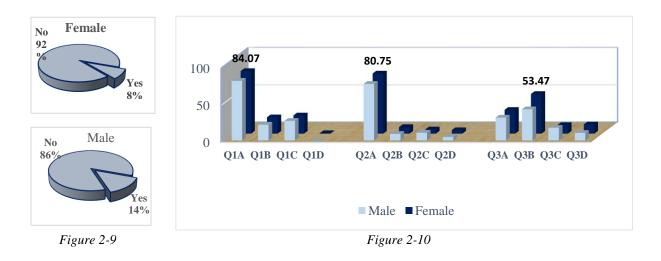


Figure 2-9 Percentages of responders (Male, Female) who self-reporting that they understood the concept of biodiversity, Presented in Figure 2-10 from men and women (number of male participants was 317 and 181 females). The y-axis shows percentage of participants who responded positively.

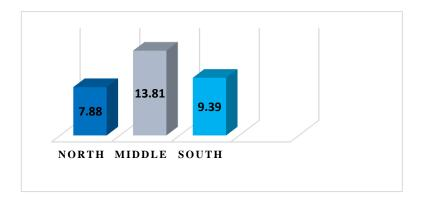


Figure 2-11 Percentage of responses who self-reported understanding the concept about biodiversity in different regions of Iraq.

Key conclusions:

- 1. Low reported rates about understanding of the concept of biodiversity; the average rate from responders was less than 15%.
- 2. The rates of responses based on locations and regions indicates that more efforts are needed on knowledge and awareness at local levels.

## For the implementation measure, please indicate to which national target or Aichi targets it contributes

NBT 1: By 2020, 25% of urban and rural people have awareness of the status of biodiversity, its benefits for people, the pressures that affect it, and the actions they can take for its conservation and sustainable use

#### Assessment of the effectiveness of the implementation measure taken in achieving desired outcomes:

Measure taken has been ineffective

## Please explain the reason of selection and where possible indicate the tools or methodology used for the assessment of effectiveness above

The measures taken to achieve this action was ineffective, because:

Only four groups were involved (four provinces) in raising awareness to the communities.

Although the target deadline was 2016, there is some progress since this date to continue establishing groups identified in this action from different sectors (e.g. other governorates) to undertake actions based on their mandates if enough resources are available.

#### **Other relevant information**

The Agricultural Irshad <sup>(2)</sup> and Training Department in MoA, and through its awareness programs (using different awareness tools /TV, Radio programs, media and publications), advises female farmers about the methods of modern breeding of chickens, domestic birds and animals such as cattle, sheep, fish, and ways of establishing mussels. All these awareness activities are aimed at: (i) improving livelihoods ; (ii) developing knowledge in the use of new techniques and the correct scientific methods to cultivate highly certified varieties of agricultural crops; (iii) working to improve the level of knowledge and skills of farmers females in the field of management and breeding of milk cows; (iv) educating rural women on the importance of benefiting from the plant and animals residues and recycling them. Training the rural women to manufacture and revive heritage and popular products such as weaving rugs, woodwork and pottery and encouraging them to establish small production projects.

<sup>&</sup>lt;sup>(2)</sup> Irshad is an Arabic word mean guidance, Agriculture Irshad is to provide instructions and guidance related to different agriculture activities, mostly to the farmers.

#### Case study on awareness targeted the community

One of the main activities undertaken by Nature Iraq (NGO) in 2016 is to encourage awareness and stewardship of Iraq's environment by promoting community-based environmental centers and clubs, developing education programs in Iraq, and maintaining global awareness of Iraq's environment.

One of the projects undertaken by Nature Iraq was:

#### Report on the state of Birds in Iraq.

This project was implemented through a joint grant from the Aage V. Jensen Charity Foundation (AVJCF) and Nature Iraq, under the direct supervision of Birdlife International. The project aimed to assess the status of birds in Iraq with a focus on globally threatened species (as defined by IUCN) and birds that have national and regional significance. In addition, the report highlighted the endemic bird species in Iraq. This project began in March 2016. The report, once completed, will include recommendations and an action plan for individual bird species of high priority in Iraq. Furthermore, as part of this project, the team conducted awareness campaigns to protect Iraq's aviuna from illegal hunting in Iraq. Other activities were conducted under Birdlife International to assess the illegal killing and taking of birds across the Arab Peninsula, in both Iraq and Iran. The project is ongoing as of December 2018.



Figure 2-12 Awareness campaign on illegal birds hunting targeted local communities

#### Relevant websites, web links and files

http://www.natureiraq.org/uploads/5/2/9/9/52997379/ni activities report 2016 english.pdf

#### Obstacles and scientifi and technical needs related to the measures taken:

#### **Obstacles:**

- 1. Lack of interest by decision makers and wider stakeholders of the importance of biodiversity.
- 2. Lack of concern by some ministries and institutions in responding to the surveys detailed for this action.
- 3. The unstable security situation in some governorates like (Kirkuk, Diyala, Mosul and Anbar) restricted the ability to carry out awareness activities and surveys.

#### Scientific and Technical Needs:

- 1. Capacity building for media institutions on their role in raising the awareness of ecosystem services and biodiversity conservation through communication programs.
- 2. Capacity building on the assessment of the impact of awareness programs in changing the local communities' attitudes towards biological conservation.
- 3. Enhance the role of NGOs and other organizations who can effectively target specific groups (e.g. farmers, fishermen etc), in disseminating environmental awareness.

#### **Financial needs:**

Financial resources are needed to support the implementation of awareness programs such as surveys, awareness tools, workshops and training courses.

## NBSAP A.1.d: By 2018 develop, carry out research and distribute knowledge about the most important plants traditionally used as medicine (drugs).

## Describe a measure taken to contribute to the implementation of your country's national biodiversity strategy and action plan

Ancient Mesopotamians used a wide variety of plants for a range of medicinal, culinary and magical uses (Potts 1997). In modern Mesopotamia, Marsh Arabs also use plants from the marshes for medicinal and healing purposes, including the following species: *Bacopa monniera*, *Cyperus rotundous*, *Ceratophyllum demersum*, *Nymphaea alba*, *Mentha aquatica*, *Nasturtium officinale* and *Phylla nodiflora* (Amudhafar Fawzi, 2016). Herbal medicine is a traditional, or folk, medicine practice based on the use of plants' seeds, berries, roots, leaves, barks, flowers and plant extracts for medicinal purposes. Many surveys have been done by traditional healers from the Erbil-Kurdistan region to highlight the traditional practices in the treatment of various disorders. The indigenous knowledge of local traditional healers and the native plants used for medicinal purposes were collected through questionnaire and personal interviews. Thirty-two plants belonging to 23 families were used to treat various diseases in traditional medicine. (Refer to the Table 2-3 below) (Aladdin Naqshbandi, 2014).

#### Table 2-3. Plants used in traditional medicine in Erbil-Kurdistan region.

Botanical and Vernacular Names	Part used	Preparation Decoction	Medicinal Indications Nephritis, Renal stone, Allergy, Preventing hair loss, Hypertension	
Adiantum capillus- veneris (Adiantaceae), Kaetaran				
Allium cepa (Liliaceae), Pewaz	BU	Decoction	Antioxidant, Enhancing immune defense, Reduce risk of infection	
Allium sativum (Liliaceae), Seer	BU	Decoction	Hypertension , Hypercholesterolemia, Common cold, Antibacterial, Anticancer, Enhancing immunity	
Andropogon sorghum(Gramineae ), Reshale Ganmashame	Cornsilk	Decoction	Cystitis, Nephritis	
Anethum graveolens (Umbelliferae), Shweet	LE	Decoction, Powdered in capsule	Hypercholesterolemia	
Anthemis nobilis (Asteraceae), Gula Hajela	FL	Infusion, Inhalation, soap	Common cold, Antitussive, Reducing body temperature, Bronchitis, sinusitis, Sore throat, Hair tonic, Cleaning and opening pores of skin, healing of wounds, Acne	
Artemisia campestris (Compositae), Sheeh	AP	Decoction, powdered in capsule	Hypercholesterolemia, Hypoglycemic Tonic for body, Analgesic Anthelmintic	
Calendula officinalis (Asteraceae), Hamish Baha	LE	Decoction	Peptic ulcer, Appetizer, Regulation of menstrual cycle	
Cassia acutifolia (Fabaceae), Senamake	LE	Infusion	Hemorrhoid, Laxative	
Cichorium intybus (Compositae), Jakjaka	AP	Decoction	Blood purification, Hypercholesterolemia, Hypoglycemic, Hypertension, Allergy, UTI	
Cinnamomum zeylanicum (Lauracae), Darjeen	BA	Decoction	Antibacterial, General tonic, Diuretic, Renal failure, Anemia, Sexual tonic for men	
Citrus aurantifolia (Rutaceae), Lemo Basre	FR	Decoction	Tonic , Useful for kidney, liver, spleen and heart diseases, Diuretic	
Citrus limonum (Rotaceae), Lemo	FR	Decoction	Renal stone	
Commiphora myrrha (Burseraceae), Bneshta tal	Gum	Decoction	Peptic ulcer, Laxative	
Corcus sativus (Iridaceae), Zafaran	FL	Infusion	Dyspepsia, Delaying menstrual cycle, Arthritis	

#### For the implementation measure, please indicate to which national target or targets it contributes.

NBT 22: By the end of 2020, a survey of indigenous and local communities' traditional knowledge, use and practices relevant for the conservation and sustainable use of biodiversity is published.

#### Assessment of the effectiveness of the implementation measure taken in achieving desired outcomes:

Measure taken has been ineffective

### Please explain the selection and where possible indicate the tools or methodology used for the assessment of effectiveness above

There are only a limited number of research documents about the most important plants traditionally used as medicine (drugs).

#### Relevant websites, web links and files

<u>https://www.researchgate.net/publication/273352295 Plants used in Iraqi traditional medicine in Erbil -</u> <u>Kurdistan region</u>

#### **Other relevant information**

#### Case Study Traditional uses of Kurdish medicinal plant *Pistacia atlantica* subsp. *Kurdica* Zohary in Ranya, Southern Kurdistan

Kurdistan is famous for the biodiversity of plants it supports, particularly the areas in southern Kurdistan. An ethno-botanical field study was conducted in 2016 via semi-structured interviews of 25 elderly informants to document traditional knowledge. The study focussed on the traditional use of the Kurdish medicinal plant *Pistacia atlantica* subsp. *kurdica* Zohary in Ranya city (located in Sulaymaniyah Province, Iraqi Kurdistan). Data was analysed by comparison with the ethno-botanical literature of Kurdistan. The use-value (UVd) index was developed and used to calculate the citation of diseases for single plant species. High UVd values were recorded for peptic and duodenal ulcers, dysentery, cholesterol (1, 0.48, 0.32, respectively). Also, the Kurds used this plant for many purposes, such as for the external application for skin problems, chewing it for cleansing of the mouth, relieving abdominal pain, relieving depression and for stress relief.

https://www.researchgate.net/publication/317003852\_Traditional\_uses\_of\_Kurdish\_medicinal\_plan t\_Pistacia\_atlantica\_subsp\_kurdica\_Zohary\_in\_Ranya\_Southern\_Kurdistan

#### Obstacles and scientific and technical needs related to the measure taken:

#### **Obstacles:**

1- Governorates that are subjected to high-security conditions (like Mosul, Anbar) cannot be covered by surveys.

2- Some communities at the local level have limited levels of TK.

#### Scientific needs:

1- The capacity building is needed for maintaining a database on TK and its value to the local communities.

2- Encourage researchers to integrate TK into scientific studies.

#### Technical needs:

1- Capacity Building on TK awareness for the local communities and across wider public/government.

2- There is a need to develop training programs to support local communities on the sustainable use of ecosystem products.

3- Economic studies on the value of TK to develop the livelihood of local communities and ecotourism.

### Financial needs:

Financial resources are needed to conduct site surveys by the related authorities / researchers, and to support the activities mentioned above.

# **NBSAP A.1.e:** By 2018 develop, research and distribute at all levels (from locals to policy makers) knowledge about the meaning, the importance and the sustainable use and management of ecosystem services.

### Describe a measure taken to contribute to the implementation of your country's national biodiversity strategy and action plan

Few numbers of scientific events:

- 1) A scientific symposium titled "Palm Pests" was held under the slogan "Our Palms Past and Future Wealth" by the Ministry of Higher Education and Scientific Research, University of Baghdad / Center and Museum of Natural History; the symposium discussed the following:
  - Insect pests that infect palms.
  - Palm diseases and control.
  - The most important non-insect pests of the palm.
  - The role of agricultural quarantine in the conservation of palms.
- 2) A seminar was held under the slogan "Protection of Honey Bees: Protection for Man and the Environment" by the Ministry of Higher Education and Scientific Research, University of Baghdad, Center and Museum of Natural History, where the symposium discussed the following axes:
  - Factors affecting bee activity.
  - Pests that affect the production and breeding of bees.
  - Environmental risk on bee's life and its habitat.
  - •

### Assessment of the effectiveness of the implementation measure taken in achieving desired outcomes:

Measure taken has been ineffective

### Please explain the reason of selection and where possible indicate the tools or methodology used for the assessment of effectiveness above

The measures taken was of limited effectiveness as ecosystem services is still a new concept in Iraq, and the national inventory of ecosystems services was not completed. In addition, there was only limited data available on ecosystem services, their values and sustainable resource use.

### Relevant websites, web links and files

Brochure of symposium on Palm pests.pdf Brochure of symposium on protection of Honey bees.pdf <u>www.moen.org</u>/6NR/Awareness

### Obstacles and scientific and technical needs related to the measures taken:

### **Obstacles:**

- 1. Lack of interest by decision makers and wider stakeholders of the importance of ecosystem services and their economic benefits for Iraq. More specifically the development of the ecosystem services concept at all levels from decision makers to the local community, including farmers.
- 2. Lack of awareness on using ecosystem services in a sustainable manner, there have been many cases of using random fishing methods by illegal fishing techniques and fishing out of season.
- 3. Lack of concern by some ministries and institutions in responding to the surveys detailed for this action.
- 4. The unstable security situation in some governorates like (Kirkuk, Diyala, Mosul and Anbar) restricted the ability to carry out awareness activities and surveys on the importance of ecosystem services.
- 5. Limited knowledge on ecosystem services and biodiversity values among local communities.
- 6. Lack of a database on ecosystem services and biodiversity values.

#### Needs:

- 1. Capacity building on the assessments of ecosystem services and its value for the Iraq economy and local communities.
- 2. Capacity building on the assessment of the impact of awareness programs in changing the local communities' attitudes towards biological conservation.
- 3. Capacity building for the media institutions on their role in raising the awareness on ecosystem services and biodiversity conservation through communication programs and social media.
- 4. There is a need to develop an intensive program targeting NGOs and other local communities on the ecosystem values and the sustainable use of its assets.

### Financial needs:

Financial resources are requird to support implementation of above awareness programs.

NBSAP A.1.f: By the end of 2020, estimation has been made to know the percentage of people and policy makers /governmental employees who know about biodiversity by using questionnaires (specific and simple questions to reflect the general knowledge on biodiversity).

### Describe a measure taken to contribute to the implementation of your country's national biodiversity strategy and action plan

Knowledge assessment of basic concepts of biodiversity began in a survey in July 2018 which sampled across a number of governmental institutions and universities with the following steps:

1. A questionnaire consisting of 15 comprehensive questions was prepared, including all the national targets emanating from the Aichi targets for Iraq. These questions covered different concepts about biological diversity such as the importance of protecting endangered species, raising awareness on the importance of natural ecosystems services and the role of protected areas in the protection of habitats and threatened species (refer to Table 1-5 below). Targeted groups who were sampled included policy makers, governmental employees (technicians and administrators), students, academics and teachers with consideration of gender classification.

Table 2-4 The questionnaire given to participants included the following questions on biodiversity.

Question 1: Is Iraq bound by a biodiversity treaty and, if so, what is its name? Does it have a national biodiversity strategy?	Question 9: What are the appropriate awareness tools to raise awareness among the public
Question 2: which of the following is not biological diversity :	Question 10: Local Endangered species mean:
Diversity of living Species	Species threatened with extinction as a result of their competition for
Diversity of living organisms	Species that are threatened with extinction due to rotation seasons
Diversity of ecosystems	Species threatened with extinction due to natural or artificial hazards
Diversity in Climate Factors	
Genetic diversity	Question 11: The biological diversity is affected by pollution of :
Question 3: the benefits of biodiversity is to improve air quality and	Pollution of ecosystems by pests
food quality from the below	Pollution of ecosystems through GMOs
Economic	Contamination of environmental systems with chemical pollutants from
Environmental	Question 12: Are there any declared nature reserves in Iraq at the
Medical	Yes
Question 4: One of the most important forms of recreational and	No
tourism exploitation of	
Collective hunting trips	Yes, under process
Scientific documentary films	Question 13: Give examples of natural reserves declared on the Question 14: Traditional knowledge of local people maintains
National Parks	
Question 5: One of the following reasons does not lead to loss of	Far from modern technologies that result in collateral damage to
Natural Habitat loss	Represents an economic source for the local population
continuous climate change	Far from military threats
Pollution	Question 15: Which of the following services do not represent
Over hunting	Wood production
Question 6 : What do you know about the extinction of species?	Genetic resources
Question 7: One of the reasons does not cause extinction:	Biochemicals
Continental drift	
Meteorites	Resistance to invasive alien species
Sustainable hunting	Recreational sites
Climate Change	atmospheric oxygen production
Question 8:Invasive alien species are: They are authentic species useful to the environment and humans	Capture carbon dioxide from the atmosphere
They are authentic species useful to the environment and humans	forming soil composition
	Fisheries
Are non-indigenous organisms that cause damage to the environment, economy or health of the human being and are propagated outside their natural range	Water Purification

2. The survey is in its preliminary stages, some results received from numbers of universities in four governorates.

Figure 2-13 below shows results from two targeted groups (University students' participation and government institutional staff).



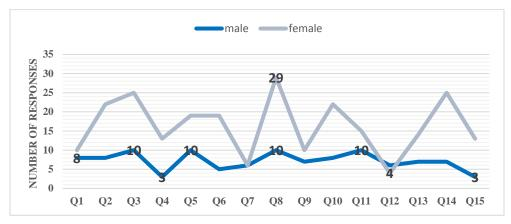


Figure 2-13 Responses from 43 students from the science college in Babel governorate on the questionnaire (11 men and 32 women)..

The results show in figure 2-13 that there was a higher rate of female participation (74%). Based on the lower responses, it is recommended that the topics that would most benefit from knowledge enhancement are ecotourism, ecosystem services and National Parks.

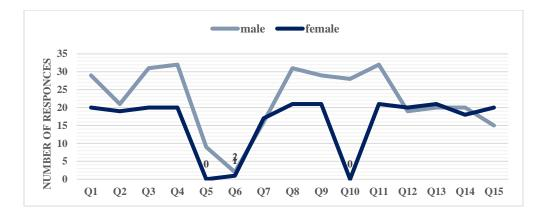


Figure 2-14. Responses from 54 Ministry of agriculture employees on the questionnaire (33 men, 21 women).

Higher rate of responses from men (61%) in the agricultural sector were reported (see Figure 2-14). Knowledge enhancement is needed across a range of areas (e.g. habitat loss, species extinction and endangered) the evaluation will be clearer after more data has been collected; the end of the survey will be in December 2019.

### For the implementation measure, please indicate to which national target or Aichi targets it contributes

NBT 1: By 2020, 25% of urban and rural people have awareness of the status of biodiversity, its benefits for people, the pressures that affect it, and the actions they can take for its conservation and sustainable use.

NBT 2: By 2020, 50% of policy makers and planners have awareness of the status of biodiversity, its benefits for people, the pressures that affect it, and the actions they can take for its conservation and sustainable use.

### Assessment of the effectiveness of the implementation measure taken in achieving desired outcomes:

 $\boxtimes$  Measure taken has been effective

### Please explain the reason of selection and where possible indicate the tools or methodology used for the assessment of effectiveness above.

MoHEnv survey targeting policy makers /governmental employees is in progress. Efforts are ongoing to meet the action deadline in 2020.

### **Obstacles:**

- 1. Lack of interest by decision makers of the importance of biodiversity is the main obstacle.
- 2. Limited concerns of some ministries and institutions on responding to the surveys detailed in this action.
- 3. The unstable security situation in some governorates (e.g. Kirkuk, Diyala, Mosul and Anbar) restricted the ability to carry out awareness activities and surveys and achieving the action related to environmental awareness.

### Scientific and Technical Needs:

- 1. The implementation of this action requires further capacity building for official (governmental) staff.
- 2. An assessment study of the impact of biodiversity knowledge-based programs.
- 3. The results of the awareness surveys on biodiversity knowledge must be taken into consideration by the ministries and academic institutions in the ministries' plans; this will enable proposed advocacy programs to be developed.

### Financial needs:

Financial resources are required to support the implementation of the above.

# NBSAP A.1.g: By 2020 a national survey on the various ethnic groups of Iraq, their specific traditions and practices and their linkage with the conservation and sustainable use of biodiversity is published.

### Describe a measure taken to contribute to the implementation of your country's national biodiversity strategy and action plan

Kurdistan is an important region for human ecological and ethnobiological research, as it is home to significant archaeological sites tracing the history of plant use and is located at the crossroads of four important cultural areas (Turkish, Arabic, Persian, and Caucasian). In addition, the region still has diverse ethnic, linguistic, and religious minority groups who have lived peacefully together for centuries.

An ethnobotanical field study focusing on traditional wild vegetables was conducted in 22 villages of Central Kurdistan among three ethno-religious groups: Yazidis, Christian Assyrians, and (Sunni) Muslim Kurds. Through 91 interviews with elderly informants, the uses of 54 different botanical taxa were recorded. The results of the interviews also noted important differences among these groups in the use of wild vegetables that reflect the historical prevalence of pastoralism versus horticulture among Kurds and Assyrians, respectively. The preservation of the peaceful co-existence of different cultural and religious groups in the study area is crucial for the maintenance of the rich wild plant food local heritage. For more details review the website:

https://www.academia.edu/36043108/Celebrating\_Multi-Religious\_Co-

Existence in Central Kurdistan the BioCulturally Diverse Traditional Gathering of Wild Vegetables among Yazidis Assyrians and Muslim Kurds

### For the implementation measure, please indicate to which national target or Aichi targets it contributes

NBT 22: By the end of 2020, a survey of indigenous and local communities' traditional knowledge, use and practices relevant for the conservation and sustainable use of biodiversity is published.

### Assessment of the effectiveness of the implementation measure taken in achieving desired outcomes:

Measure taken has been effective

### Please explain the reason of selection and where possible indicate the tools or methodology used for the assessment of effectiveness above

There is no national survey on ethnic groups as they are locally distributed in certain regions in Iraq, so some surveys achieved by interested researchers were used to provide information (see above). More efforts are needed to achieve this action as there is a shortage of research information about the relationships between the historical uses of native biodiversity by local communities.

### Obstacles and scientific and technical needs related to the measures taken:

#### **Obstacles:**

- 1. Lack of interest on this specific subject among researchers and decision makers.
- 2. Absence of adequate knowledge base about TK.

#### Needs:

- 1. More studies and surveys are needed about the engagement by local communities on the conservation and sustainable use of biodiversity; which needs to be replicated across different ethnic groups.
- 2. There is a need for financial support to expand the number of surveys and to cover a wider geographical spread across Iraq.
- 3. Capacity building on community levels on the sustainable used of biodiversity services.
- 4. Capacity building for the survey team to enable more data collection.

NBSAP A.1.h: By 2020, every governorate to produce a report about the traditional knowledge of their provincial-level local communities (such as the traditional crafts and any other traditional manifestation); to support initiatives for the launching and spreading of traditional components and to support the establishment of local NGOs of the traditional communities.

Describe a measure taken to contribute to the implementation of your country's national biodiversity strategy and action plan

- Five Environmental Directorates were involved in this target (Basra, Myssan, Thi-Qar, Ninawa and Kirkuk). Basic reports regarding TK were drafted by ethnic groups (Arab, Kurd and Turkman). A report from Kirkuk province outlined the TK of Arabic, Turkman and Kurdish communities living in different areas and how they interacted with the ecosystem.
- 2. A survey on economic and social status of inhabitants in the Arab Marshes from Basra, Maysan and Thi-Qar governorates in southern Iraq was achieved by the MoHEnv (refer to the link on the full study) captured information on TK of the Marsh Arabs. The survey explained the integrative relationship between the indigenous locals of the Mesopotamian Marshes and their habitat. It also included how TK contributes to sustain biodiversity and ecosystem services in order to establish resilience towards environmental challenges. Craft manufacturing is an indicator of the originality and sustainability of the Marsh Arabs who still use methods developed many centuries in the past. The reed is considered a significant raw material for rugs and hand-made carpets (Bariyah). However, some factories use Typha in paper manufacturing and special hand-made rugs.

Academic research artciles concerning TK use in relation with native biodiversity and ecosystem have been published. However, few studies have explored the traditional use of native flora (medicinal plants) by the indigenous Kurdish local communities, particularly in southern Kurdistan.

### For the implementation measure, please indicate to which national target or Aichi targets it contributes

NBT 22: By the end of 2020, a survey of indigenous and local communities' traditional knowledge, use and practices relevant for the conservation and sustainable use of biodiversity is published.

### Assessment of the effectiveness of the implementation measure taken in achieving desired outcomes:

Measure taken has been partially effective

### Please explain the reason of selection and where possible indicate the tools or methodology used for the assessment of effectiveness above

There were relatively few and sporadic national reports/surveys related to TK conducted. TK surveys were mainly confined to traditional practices by the Marsh Arabs (indigenous people of Mesopotamian Marshes). There was also a shortage of information provided by academic research concerning the relationships between TK of local communities with native biodiversity in Iraq. More work is required in the next two years to meet the targets deadlines in 2020.

### Relevant websites, web links and files

- Traditional Knowledge in Kirkuk province.pdf
- Traditional Knowledge in Babel Province.pdf
- Economic and social status of Marshland villages in Mysan, Thi Qar and Basra provinces.pdf

https://www.moen.org/6NR /studies and reports

### **Other relevant information**

Case Study

### Effects of Mesopotamian Marsh (Iraq) desiccation on the cultural knowledge and livelihood of Marsh Arab women

The desiccation of the marshes has caused a drastic change in how Marsh Arab women interact with their environment; specifically, in comparison to the pre-desiccation period. Women's roles in the marshlands are increasingly limited to domestic rather than marshdependent activities. With the exception of raising water buffalo and limited horticulture activities, most families today have little opportunity to utilize women's ability to generate income by applying their traditional ecological knowledge and skills. Furthermore, these women are no longer transmitting their marsh-specific knowledge and skills to the next generation, and these valuable and ancient cultural memories are being lost. Upstream dam construction, drought, and regional climate change is depriving Marsh Arab communities of marsh ecosystem services such as potable water, water buffalo forage, fish yields, and reed production. In marsh areas, where enough water remains to sustain ecosystem services (such as in Chibayish and the Iraq Marshlands National Park), cultural knowledge has been retained and passed on to the next generation. It was recommended that programs be implemented to preserve these traditional skills such as boat manufacturing, hunting equipment, house building, use of plants to cure disease (i.e. medicinal plants) and hand crafts to develop a market for handicrafts to support women and their families, and to support cultural knowledge. Otherwise, with the passing of the older generation, these remnants of ancient Sumerian knowledge and traditional ways of life will soon be forgotten.

https://esajournals.onlinelibrary.wiley.com/doi/full/10.1002/ehs2.1207

### Obstacles and scientific and technical needs related to the measure taken:

### **Obstacles:**

- 1. Security condition in numbers on Iraqi governorates (e.g. Mosul, Anbar) is the main obstacle to conducting surveys, and engaging local communities.
- 2. TK is considered a relatively new concept for research and so more interest is needed by researchers and NGOs.

### Scientific needs:

1. A comprehensive database about TK is required and joint efforts by NGOs, local communities and related stakeholders.

- 2. TK needs to be integrated into ecological science.
- 3. Assessment studies on the economic benefits of natural habitats (incorporating TK) so as social benefits to the local communities.

### **Technical needs:**

- 1. Capacity Building/education program on TK issues needs to target local communities and can be facilitated by NGO groups.
- 2. Capacity building for the youth, women in local communities on the economic feasibility of the ecological benefits provided by natural habitats (including traditional assets) in each governorate.
- 3. Site surveys, assessment studies need to be published on the knowledge, attitudes and practices of communities related to traditional knowledge in different areas in Iraq.
- 4. Need capacity building to document case studies and undertake advocacy programs.

### **Financial needs**

There is a need for financial support to expand the experiences and practices outlined above.

### NBSAP A.2.a: By the end of 2014 a decree is issued for the establishment of protected areas in Iraq.

### Describe a measure taken to contribute to the implementation of your country's national biodiversity strategy and action plan.

By the end of 2014, legislation was issued to establish protected areas in Iraq. A national committee of relevant Iraqi ministries was formed including MoHEnv, MoA, MoWR, MoHESR and MoTA, in cooperation with NI (NGO) to draft legislation about protected areas. The official procedures were adopted in the ratification of the legislation and then the law was published in the Iraqi Gazette No. 2 of 2014. The legislation included the institutional structure for the nomination and approval of protected areas, plans to manage them and the preparation of awareness programs in coordination with the local population and related organizations.

### For the implementation measure, please indicate to which national target or targets it contributes

NBT 12: By the end of 2014, a regulation is issued for the establishment of protected areas in Iraq.

### Assessment of the effectiveness of the implementation measure taken in achieving desired outcomes:

 $\boxtimes$  Measure taken has been effective

### Please explain the selection and where possible indicate the tools or methodology used for the assessment of effectiveness above

Completion of legislation for the establishment and protection of protected areas was became law in 2014. **Relevant websites, web links and files** 

Protected areas law No. 2 of 2014 .pdf www.moen.org/6NR/Legislation

### Other relevant information,

The next stage of establishing a protected area network is the formal ratification of more sites. Currently there are 23 protected areas in Iraq listed in <u>https://www.protectedplanet.net/country/IQ</u> (refer to Figure 2-15). In total these 23 sites protect 2% of the land area of Iraq (which equates to a land area Protected of 6714km<sup>2</sup> of total land area 437,831 Km<sup>2</sup>). The 23 sites comprise the following: 2 National Parks and 16 Nature Reserves (protected at the National level) and 4 RAMSAR sites (Hammar Marsh; Haweezah Marsh; Central Marsh; and Sawa Lake) and 1 World Heritage Site (both RAMSAR and World Heritage site are protected at the International level). The only areas that have been designated so far are the following 5 sites: Sawa Lake; Central Marsh; Hammar Marsh; Haweezah Marsh; and the Barzan Area. The remaining 18 sites have been proposed but have not so been formally ratified.

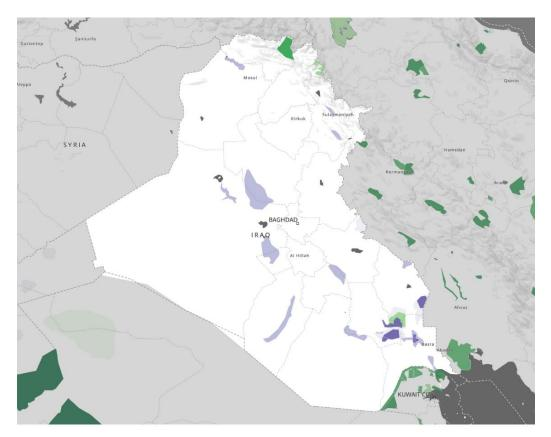


Figure 2-15 Map showing the 23 protected areas in Iraq as shown on the IUCN protected areas database (data downloaded on 05/11/2018).Important to note that only 5 of these sites are shown as designated whilst the other sites are proposed but not reported as designated (as of 05/11/2018). Dark Green = Category IV site (Barzan Nature reserve); light Green = Category II site (Sakran Mountain and Central Marshes National Parks); the light and dark blue sites are not assigned to specific IUCN Categories

### Obstacles and scientific and technical needs related to the measure taken:

There were no obstacles to the establishment of the legislation.

### NBSAP A.2.b: By end of 2015 assess the forestry legislation currently in force and identify the gaps.

### NBSAP A.2.i: By 2018 amend the old forestry legislation and enforce the new provisions

### Describe a measure taken to contribute to the implementation of your country's national biodiversity strategy and action plan

These two actions are related to each other, measures taken are as follows:

The MoA is the entity responsible in Iraq for the protection, maintenance and improvement of lands and forests, to increase the extent of green areas (and thus improve the environment and combat desertification). In the federal Government, the responsibility covered 15 governorates.

In the regional government of Kurdistan in the north of Iraq, MoAWR is the entity responsible to protect and maintain the forests in that region.

Existing and effective forest legislation have been compiled and reviewed by both entities mentioned above, as follows:

- Legislation of the Forestry and Trees Area Law No. 30 of 2009 issued by the Federal Government / Ministry of Agriculture.
- Legislation of the Kurdistan Forest Law No. 10 of 2012 issued by the Kurdistan Regional Government/Ministry of water resources and agriculture.
- Instruction No 8. of 2013 issued based on article (25) of Kurdistan Forest Law, stated that the concerned authorities must complete studies on identifying the forests area for developing the green area through planting trees. It also spelt out the legal commitments and obligations for establishment of any project near the forest and on compensation in case of damages such as tree-logging or forest-fire.

Diagnosis of gaps in the laws set out above revealed the following:

- No gaps in the Law No. 30 of 2009 by the opinion of the Ministry's experts, measures taken by the Council of Ministers to enforce this law is authorizing the Minister of Interior to form a regiment or special group called (Forest Police) to protect forests from abuses.in KRG also the police are involved on law enforcement in the forest areas.
- No gaps in the Law no.10 of 2012.

### For the implementation measure, please indicate to which national target or targets it contributes

NBT 8: By the end of 2020 legislation has been enacted to address major pressures on forest ecosystems and their local species and to promote their sustainable management, restoration and conservation.

### Assessment of the effectiveness of the implementation measure taken in achieving desired outcomes:

 $\boxtimes$  Measure taken has been effective (for both A.2.b and A.2.i)

### Please explain the reason of selection and where possible indicate the tools or methodology used for the assessment of effectiveness above

The existence of laws in force in both the federal government and the Kurdistan Regional Government are sufficient to maintain forests and according to the opinion of the competent authorities in both governments.

### Relevant websites, web links and files

Forest and trees area law no 30 on 2009 .pdf Forest law in KRG no 10 on 2012.pdf <u>www.moen.org</u>/6NR/legislation

### Obstacles and scientific and technical needs related to the measure taken:

### **Obstacles:**

- 1. Awareness on the importance of forest biodiversity by communities is an obstacle, as most of the local people think of forests services as their own assets.
- 2. Legal enforcement against the abusers of forests has been very weak.

### Technical needs:

- 1. More studies and adequate reflection of laws concerning forests in the legislative approach to ecotourism and climate change.
- 2. The existing laws need to be revisited based on the updated context in terms of forest degradation trends and forest database.
- 3. Exchange knowledge and experiences from other countries in the field of forest management and legislation.
- 4. Awareness campaigns for the forest communities about conservation and laws for protection and associated guidelines.

### Financial needs:

Inadequate financing to support above needs.

NBSAP A.2.c: By the end of 2016 identified all the governmental bodies concerned with the control and management of invasive alien species

### NBSAP A.2.e: By 2017 Issue legislation to control the introduction and dispersal of non-native species

### Describe a measure taken to contribute to the implementation of your country's national biodiversity strategy and action plan

The two actions are related to each other, measures taken are:

Governmental authorities responsible for the control and management of invasive alien species are: MoHEnv, MoA, MoHESR, MoTrade, MoF/ General Authority of Customs. After the NBSAP (2015-2020) was adopted officially. A technical team from the mentioned authorities was formed in 2017 (there was a delay in populating this team after the administrative change that occurred in the MoHEnv) and achieved the following:

- 1. Collection of available data (including expert opinions) on alien and invasive species.
- 2. Draft of instructions for the control of alien and invasive species (IAS) in Iraq that include:
  - a. Establishment of a registry of alien and invasive species, to be updated every two years;
  - b. Instructions on the import of IAS such as the prohibition of any admissions of AIS that have impacts on ecosystems and habitats, IAS risk analysis, import/export AIS certifications;
  - c. Assignment authorities on conducting researches and studies about IAS;
  - d. Regulations on IAS control measures, and
  - e. Monitoring /inspections across the Iraqi borders.

In this legislation, the roles of each responsible entity were identified.

Progress - The draft legislation that resulted from this work described above was sent to the relevant authorities in the Iraq government in 2017 but has not yet been adopted.

### For the implementation measure, please indicate to which national target or targets it contributes.

NBT 18: By the end of 2017, legislation is enacted to control the introduction and diffusion of non-native species into the natural environment.

NBT 19: By the end of 2020 the list of invasive species of Iraq and their impacts and invasion pathways have been published.

### Assessment of the effectiveness of the implementation measure taken in achieving desired outcomes:

Measure taken has been effective for the A.2c action

Measure taken has been partially effective for the A.2.e Action

### Please explain the reason of selection and where possible indicate the tools or methodology used for the assessment of effectiveness above

### For Action A.2.c

The governmental authorities from key stakeholders were identified in 2017 not 2016 for the reason stated above.

### For Action A.2.e

The draft legislation has been drafted and sent to the relevant authorities of the Iraqi Government for review in 2017 but it has not yet been adopted.

The difference in time between the completion of the draft legislation and the formal adoption of the legal documents was because of the differences in legal and administrative procedures required to pass the legislation. The legislation is currently still under review by the State Consultative Council (which will enable formal ratification in Iraq and declaration in the official Gazette).

### Obstacles and scientific and technical needs related to the measure taken:

### For A.2.e Action

### **Obstacles:**

The legislative process in Iraq has been very slow and the legal requirement for effective conservation and biodiversity management is yet to be considered as a high priority.

### Needs:

Awareness and capacity building by the legal departments and the parliamentarians have become an urgent need. Support from the international community and access to best-practice is an important requirement to facilitate drafting IAS legislation in Iraq.

# NBSAP A.2.d: By 2016 assessing current environmental standards and identify gaps that need to be addressed. By 2020 environmental standards and limitations are issued to address the identified gaps.

Describe a measure taken to contribute to the implementation of your country's national biodiversity strategy and action plan

The issuance and updating of environmental legislation to protect the environment from physical and chemical contaminants that directly or indirectly harm the environment and cause damage to humans or other living organisms is a clear priority. Iraq has national policies and strategies to control pollutants, but this is an on-going process.

Identifying permissible limits for the concentration of each pollutant are based on Environmental Protection and Improvement Law no. 27 of 2009 in Federal Government. and on Law No 8 for 2008 in KRG.

Main legislation related to pollutants that have impacts on the environment and to natural ecosystems are listed below, including the new and updated legislation.

- 1. Water Conservation Regulations No. 2 of 2001: the regulation aims to protect water resources from all kinds of pollution (liquid or solid) disposed by any industry (including agriculture) or service activity, including imposition penalties against those accused of dumping pollutants (such as toxic, dangerous or radioactive waste) into water resources or services networks. Local authorities are engaged in establishing environment protection local plans.
- 2. **Regulations on rivers conservation No. 25 of 1967**: includes the permissible concentrations of physical and chemical substances (SO4, TDS, CL, and heavy metals etc.) disposed into rivers (e.g. Tigris, Euphrates, and Shatt al-Arab), streams, lakes and marshes.
- **3.** National regulations of permissible limits of air pollutants in ambient air No.2 of 2018 (updated recently) emitted from any activity such as, solid waste incinerators, hazardous and medical waste incinerators, sources of hydrocarbon combustion, including (SO2, NO2, CO, O3, TDS, Pb dioxins and furans).
- 4. National regulations for the use of treated sewage water in agricultural irrigation No. 3 of 2012: includes several conditions related to the use of treated wastewater in agricultural irrigation and the standards of treated wastewater used for agricultural irrigation to prevent surface and groundwater pollution.
- 5. **Regulation on ambient air protection from pollution No.4 of 2012:** identifies the role of the MoHEnv in reducing pollution, including establishing the national monitoring program, air pollutants guidelines and measuring methods, instructions for reducing pollutants and details the mandate of the Environment Observer.

- 6. **Instructions for the use of treated sludge in agriculture No. 1 of 2016:** aims to clarify the treatment of sludge resulting from wastewater treatment and the most suitable conditions for using sludge in agriculture.
- 7. Hazardous Waste Management Regulations No. 3 of 2015: these regulations specify the procedures to be followed when disposing of hazardous waste products and the obligations resulting from the transfer of hazardous wastes, as well as the necessary precautions and procedures to ensure that no environmental damage occurs.
- 8. The Environmental Protection Regulations of Municipal Waste No. 2 of 2014: includes procedures to be used for the environmentally sound management of solid wastes and the prevention of dumping them randomly, especially into rivers.
- 9. Law No. 8 of 2008 Environmental Protection and Improvement in the KRG: aims to maintain the environment of KRG by protecting, improving, developing and preventing it from pollution.
- 10. Instructions No. 2 of 2011 for Ambient Air Quality Protection from hazardous and common air pollutants in KRG: this identified the permissible levels of air pollutants in ambient air, pollutants from industry and fuel incineration, hazardous air pollutants including measures needed to reduce air pollution.

National standards for the concentrations of contaminants in the soil are being prepared by the MoHEnv in coordination with the Geological Survey Board through the survey of Iraqi soil for all governorates in Iraq and measuring concentrations of soil trace elements (e.g. Pb, Ni, Hg, Cr, Co.etc.). The analysis of results from this sampling is currently under review in order to agree on the national thresholds for the acceptable levels of these elements in the soil.

### For the implementation measure, please indicate to which national or Aichi Biodiversity Target(s)it contributes.

NBT 11: By the end of 2018 environmental standards are issued and enforced for prevention and control of priority pollutants in the natural ecosystems (not altered by human intervention).

### Assessment of the effectiveness of the implementation measure taken in achieving desired outcomes:

Measure taken has been ineffective

### Please explain the reason of selection and where possible indicate the tools or methodology used for the assessment of effectiveness above

There is no comprehensive assessment for all environmental standards held up to 2016, but each standard is treated individually and updated in case of any gaps raised.

### Sixth National Report to Convention on Biological Diversity

#### Relevant websites, web links and files.

- Water Conservation Regulations No. 2 of 2001 .pdf
- Rivers Conservation Regulation No.25 of 1967.pdf
- National Regulations for Permissible Limits of Air Pollutants in Ambient Air No.2 of 2018.pdf
- National Regulations of the Use of Treated Sewage Water in Agricultural Irrigation No.3 of 2012.pdf
- Regulation on Ambient Air Protection from Pollution No.4 of 2012 .pdf
- Hazardous Waste Management Regulations No.3 of 2015.pdf
- Instructions for the Use of Treated Sludge in Agriculture No.1 of 2016.pdf
- The Environmental Protection Regulations of Municipal Waste No.2 of 2014.pdf
- Environmental Legislation Guides in KRG Region .pdf <u>www.moen..org</u>/6NR/legislation

### Obstacles and scientific and technical needs related to the measure taken

### **Obstacles:**

- 1. Lack of national expertise on drafting legislation for pollutants affecting natural, semi-natural and modified ecosystems.
- 2. Continued changes in staff and expertise in key stakeholders' organisations is considered a major barrier.
- 3. Database of pollutants are the main basis for new/updated legislation and guidelines; shortage of a central database repository is identified as a challenge.
- 4. Routine procedural processes contribute to the delay in the adoption of any legislation.

### Scientific needs:

- 1. Historical data and information on pollutants are needed to inform updated legislation.
- 2. More research and studies on pollutant concentrations in Iraqi ecosystems, which are considered as key background information for the legislation.

### **Technical needs:**

Capacity building for the development of biodiversity-related laws and bylaws are needed.

### Financial needs:

Financial resources are required to support the above actions.

NBSAP A.2.f: By 2016 an evaluation of the effectiveness of the legislation currently in force about threatened species is carried out and by 2020 legislation for the conservation of threatened species is issued and enforced.

### Describe a measure taken to contribute to the implementation of your country's national biodiversity strategy and action plan

This action is supported by a number of enforced national policies and legislation that include information on species status and conservation in Iraq up to date such as:

- 1. The Iraqi Environmental Law No.27 of 2009.
- 2. Law of Protection of Wild Animals No.17 of 2010.
- 3. Regulation and instructions to arrange ecotourism in the Marshlands) drafted in 2018.
- 4. Law of National Parks No.2 of 2014.
- 5. Issuing Hunting Instructions in Marshlands No.2 of 2017 on conservation of biodiversity in Marshes
- 6. The Republic of Iraq acceded/ratified to the Convention on the Conservation of Migratory Species of Wild Animals (CMS) in 2016.
- 7. Issuing the law of Iraq's accession to the Convention on International Trade in Endangered Species of Wild Fauna and Flora (CITES) No. 29 of 2017. Iraq is a signatory state for the Convention on International Trade in Endangered Species of Wild Fauna and Flora (CITES) which aims to ensure that international trade in specimens of wild animals and plants does not threaten their survival.

Measures taken to implement NBSAP/action A.2.f include:

- 1. National committee was established to review and evaluate the applicable laws and addressing the weakness in their application.
- 2. A technical team of stakeholders was established to draft a legislation on conservation of threatened species, the draft covered the following items:
  - a. Initiation list of local endangered species, to be updated on annual basis.
  - b. Measures taken by authorised entities on:
    - Prevention of overexploitation and trafficking of local endangered species in local market.
    - Revocation of the hunting certificates for the of local endangered species.
    - Monitoring/confiscation of locally threatened species taken from the environment to be return to their original habitat.
  - c. Consideration of threatened species risk during development projects establishment in natural habitats.
  - d. Evaluation and consideration of remediation of the habitats exposed to damage caused by disasters.

Legislation has been drafted (focused on the above) and submitted to the Council of Ministers for approval.

Through Waterkeepers Environmental Law and advocacy project, related legislation adopted by (KRG), as follows:

- 1. Environmental Protection and Improvement in KRG Law No. 8 of 2008.
- 2. Law on Protection of Wild Animals and Birds No. 21 of 1979.
- 3. Act of Natural Pastures No. 2 of 1983.
- 4. Instructions No.117 of 1987, for organizing of grazing at natural pastures.
- 5. Resolution No.463 of 1989 to ban deer hunting all over Iraq.
- 6. Regulation No.9 of 2011 for establishment of Natural Reserves in KRG and its management.
- 7. Act of Forests in KRG No.10 of 2012.

No updated actions have been taken in KRG.

Measure taken has been partially effective.

### Please explain the reason of selection and where possible indicate the tools or methodology used for the assessment of effectiveness above

Some of the legislation are in place but whether it is effective or not is not yet known.

The legislation for threatened species was drafted in 2018 and will be adopted by the Council of Ministries, issued and enforced before the Target deadline 2020.

### For the implementation measure, please indicate to which national or Aichi Biodiversity Target(s) it contributes.

NBT 21: By 2020 legislation for the conservation of threatened species is issued and enforced.

### Obstacles and scientific and technical needs related to the measure taken:

### **Obstacles:**

- 1. Inadequate legal capacity and limited experience in drafting legislation for the conservation of threatened species.
- 2. Limited information base and the challenge to treat biodiversity as a national priority when the country is still recovering from the worst level of devastation caused by ISIS.

### **Technical needs:**

- 1. Technical assistance and support from the specialised organistions are urgently required to build capacities of the legal departments for drafting legal provisions for threatened species in Iraq.
- 2. Access to examples of international best-practice are an important requirement for this process.

- Page 93
- 3. A comprehensive assessment of the effectiveness of current legislation is important to determine the gaps and barriers for effective enforcement of the environmental laws in Iraq.

### Financial needs:

Iraq will need external financial assistance to support the above actions. The country's economy is still coping with the challenge to address the urgent need for reconstruction, peace and stability.

### Relevant websites, web links and files

Law No 27 of 2009 for protection and improvement of environment .pdf Law of Protection of Wild Animals No.17 of 2010 Iraq Waterkeeper Environmental Law and Advocacy Project.pdf Protected Areas Law No 2 of 2014.pdf Regulation of hunting instructions in Marshlands No 2 of 2012 on conservation of biodiversity in Marshes pdf The law of Iraq's acceded to CMS No 29 of 2016.pdf <u>www.moen.org</u>/6NR/legislation

# NBSAP A.2.g: By 2016 determine the services provided by natural ecosystems that are used by rural and urban people and by 2018 a strategy should be developed and in place to use sustainably the ecosystems that supply important services to urban and rural people.

Describe a measure taken to contribute to the implementation of your country's national biodiversity strategy and action plan.

Most ecosystem services that contribute to the well-being of people living in urban and rural areas were identified in Table 7 of the NBSAP (2015-2020). Updated information (not included in the NBSAP) is shown in yellow in the Table 2-5 below.

Table 2-5 Updated list of ecosystem services from different ecoregions in Iraq.

Ecosystem Service	Tigris-Euphrates Alluvial Salt Marsh	Arabian Desert AndEastSahero-	Mesopotamian <mark>Shrub Desert</mark>	<mark>Middle East</mark> Steppe	Zagros Mountains	Maritime coast (Somali -	
		Arabian Xeric Shrublands			<mark>Forest</mark> Steppe	Arabian province)	
	PROVISIONING (FC	OOD, FRESH WATER,	FUEL, WOOD A	ND FIBER)			
1.Food production Including crops, livestock, fisheries, aquaculture and wild foods	Fish and cattle Meat, , Poultry Eggs, Vegetables and Beans, Summer Fruits, Dates, Wheat and Barley Crops, rice Crop, Maize Crop, Plant Products, Milk and Dairy Products	Pasture for livestock, orchards, Vegetables and legumes, Summer fruits, Citrus fruits, Dates, Agricultural fields Wheat and barley crops, Shrub crops, Sun flower, Cotton crop, Maize crop, Poultry breeding fields, Milk and dairy products	Agricultural products and forage for livestock, vegetables and legumes, summer fruits, citrus fruits, dates, wheat and barley crops, sun flower crop, potato crop, poultry breeding fields, milk and dairy products	Agricultural products and forage for livestock, vegetables, legumes and oil crops, summer fruits, wheat and barley crops, sun flower crop, potato crop	Agricultural products, vines, nuts, Pistachio, wild onion, The young leaves of some Wild herb plants, seeds and the acorns	Fish and sea food Seaweeds as o important sources o macronutrients such as protein, fiber carbohydrates lipids, minerals and vitamins	
2. <mark>Water for</mark> domestic needs	A plentiful source of fresh surface water (swamps) Fresh rivers	Ground sources, <mark>fresh</mark> water	River catchment area, storage reservoirs	River, catchment area, lakes	Catchment area, mountain rivers and streams	Nearby marshes and Shatt-al-Arab	
3.Fisheries	Large freshwater fish stocks	-	Fish stock and Aquaculture	Fish stock and Aquaculture	-	Diverse marine fisl fauna	
4. Fresh water Inland water bodies, groundwater, rainwater and surface water for agricultural uses.	Surface water (Swamps) Fresh rivers	Ground sources, <mark>fresh</mark> water	Rain and storage reservoirs, Fresh rivers, Seasonal rainwater, Groundwater	Freshwater rivers, Seasonal rainwater, Groundwater	Rain and storage reservoirs	Nearby marshes and Shatt-al-Arab, Ground water	
5. Resources of raw industrial materials Biological raw materials of timber and other wood products, fibers, resins, animal skins, sand and prnamental resources	Various plant and animal products	Desert plants	Industrial crops and animal products	Industrial crops and animal products	Plant and animal products	Materials fo industrial production	
	<ol> <li>Raw materials</li> <li>Raw materials in intern</li> <li>Raw materials in small</li> <li>Raw materials in indust</li> <li>Raw materials in indust</li> </ol>	industries ries for the year 2015					
6. Genetic resources Genetics and genetic information used for animal breeding, plant improvement, and Biotechnology	Plant and animal endemic species	- Plant and animal endemic Species, Insects used in criminal detection	Plant and animal endemic species	Plant and anima endemic species	al Plant and animal endemic species	Plant and anima endemic species.	
7. Biochemicals, natural medicines and pharmaceuticals	From natural plants	From natural plants	Natural and medicinal plants	Natural an medicinal plants	d Natural and medicinal plants	Natural and medicinal plants Seaweeds	

8. Biofuels	Animal residues	Shrubbery		
<b>Biological materials</b>				
derived from living				
organisms - plants				
and animals - used				
as energy sources				
Examples:				
fuelwood, coal,				
dung, and grain for				
ethanol production				

### **B.** Regulating Services

Ecosystem	Tigris-	<b>Arabian</b>	<b>Mesopotamian</b>	Middle East	Zagros Mountains	maritime
Service	<b>Euphrates</b>	<mark>Desert And</mark>	Shrub Deser	Steppe	Forest Steppe	coast
	Alluvial Salt Marsh	East Sahero- Arabian Xeric Shrublands				(Somali - Arabian provice)
	REGULATING PURIFICATIO	<b>`</b>	TE, FLOOD,	DISEASE	AND CONTROL,	WATER
1.Regulate the water cycle and maintaining long-term water cycling	Large reserves of fresh and ground water	Large reserves of ground water	Large reserves of fresh and ground water	Large reserves of fresh and ground water	Large reserves of fresh and ground water	Large water volume reserve
2.Regulate floods	Managed wetlands to absorb floods	Man-made small dams	Reservoirs with high storage capacity	Reservoirs with high storage capacity	Reservoirs with high storage capacity	Natural tidal wetlands to regulate flooding events
3.Reduce climate change impacts	Hydrological cycle, freshwater reservoir, flood absorption, carbon storage	-	-	-	Hydrological cycle, carbon storage	Coastal wetlands protect from storms and sea-level rise and erosion
4.Regulation of soil leaching	Effective role	-	Effective role	Effective role	Effective role	Effective role
5.Filtering and water purification	Surface water	Ground water	-	-	Surface water	Surface water
6.Capturing carbon dioxide from the atmosphere	Effective	-	Moderate	Moderate	Effective	Effective
7. Fisheries	Large natural stocks	-	Large stocks	Large stocks	Large stocks	Large stocks
8.Invasion Resistance	Diverse habitat but highly vulnerable	Harsh environment less vulnerable to alien species	Vulnerable to alien species	Vulnerable to alien species	Vulnerable to alien species	Vulnerable to alien species
9. Sewage treatment	Biological water treatment plants and agricultural uses of waste	Biological water treatment plants and agricultural uses of waste				
<b>10.</b> Pollination plants	Effective by insects	Effective by insects	Effective by insects			
<b>11.Biological control</b>	Effective by insects	Effective by insects	Effective by insects		Effective by insects	

Ecosystem Service	Tigris- Euphrates Alluvial Salt Marsh	Arabian Desert And East Sahero- Arabian Xeric Shrublands	Mesopotamian Shrub Desert	Middle East Steppe	Zagros Mountains Forest Steppe	maritime coast (Somali - Arabian provice)
1.Natural	3. CULTURA	AL (AESTHETI High quality	C, SPIRITUAL, E	DUCATIONA High quality	L, RECREATI	ONAL) High quality
surrounding 2.Scenic values	Very high value	High value	High value	High value	Very High value	High value
3.Tranquility	High	High	High	High	High	Tranquil
· ·	Ũ	U	Various shrine sites	Ũ	Various shrine	
4.Religious values	Various shrine sites	Various shrine sites	various simile sites	Various shrine sites	sites	-
5.Recreation sites	Potentially high quality	Ecotourism and game birds and mammals	Ecotourism and game birds	Ecotourism and game birds	Ecotourism and game birds and mammals	Ecotourism and fishing

### C. Cultural and Supporting Services

#### **D.** Supporting Services

Ecosystem	Tigris-	<mark>Arabian</mark>	<b>Mesopotamian</b>	Middle East	<b>Zagros</b>	maritime coast
a •	<b>Euphrates</b>	Desert And	<mark>Shrub Desert</mark>	<mark>Steppe</mark>	<b>Mountains</b>	<mark>(Somali - Arabian</mark>
Service	Alluvial	East Sahero-			Forest Steppe	<mark>provice)</mark>
	<mark>Salt Marsh</mark>	<b>Arabian</b>				
		<b>Xeric</b>				
		<b>Shrublands</b>				

### 4. SUPPORTING (NUTRIENT CYCLING, SOIL FORMATION, PRIMARY PRODUCTION)

1.Nutrient cycling	High	Low	Medium	Medium	Medium	High
2.Production of atmospheric oxygen	High	Low	Low	Medium	High	Medium
3.Soil forming	Fast	Slow	Normal	Normal	Fast	Fast
4.Primary production	High	Low	Medium	Medium	High	High
<mark>5 - scientific</mark> indication	Insects used as indicators of environmental quality	Insects used as indicators of environmental quality			Insects used as indicators of environmental quality	

The updated information is based on the following references:

- I. World Wild Life organization for the ecosystems adopted in Iraq.
- II. Academic researches

- Augul, R. S., 2016. Insect pollinators in different regions of Iraq. Journal of Entomology and Zoology Studies; 4(2): 391-402
- Augul, R. S., 2018. Study on diversity of Bees (Hymenoptra, Apoidea) from different regions of Iraq Bull. Iraq nat. Hist. Mus. (2018) 15 (1): 57-75.
- Al –Saffar, H. H., 2016. A revised checklist of the Robber fly genera (Diptera, Asilidae) from Iraq.Bull. Iraq nat.Hist.Mus.14(1):215-222A
- Augul, R. S., Al –Saffar, H. H., 2018. Survey and Taxonomical Study of Ants that collected from indoor in different regions of Iraq. Journal of Biodiversity and Environmental Sciences (JBES). Vol. 12, No. 3, p. 93-97.
- Al –Saffar, H. H., 2017. Survey to the species of family swpsidae (Insecta: Diptera) in Iraq International Journal of Science and Research (IJSR), Volume 6 Issue 6, p. 1086-1088.
- Augul, R. S., Al-Hashmi, A. H., Al–Saffar, H. H., 2016.New record of the Epaulet skimmer: Orthetrum Chrysostigma (Burmeister) (Odonata: Libellulidae) from Iraq:. Journal of Biodiversity and Environmental Sciences (JBES), Vol. 8, No. 5, p. 233-238.

III. Ministry of planning / central board of statistics-Environmental and agriculture statistic <u>http://cosit.gov.iq/ar/agri-stat</u>

### Strategy for implementing sustainable use of ecosystem Services in Iraq

There is no strategy drafted but the following legislation are considered as supporting materials in developing a strategy to safeguard the long-term sustainable use of ecosystem services as described here.

The measures (legislation) below (1-3) relate specifically to the environmental zone of the Spiny Saline Marshes of the Tigris and Euphrates rivers.

- 1. The regulations governing hunting in marshes No.2 of 2017, is issued to prevent overhunting of endangered species, sustainable use of natural resources (e.g. birds and fish) to ensure food security for local people.
- 2. Issuing the instruction of granting approval for environmental projects that potentially impact World Heritage properties (e.g. marshland sites selected by UNESCO) to preserve the safety of the property and its ecosystem.
- 3. Preparation of a draft on (2018) of the regulation on environmental tourism in natural sites and properties of the World Heritage, to be adopted soon.
- 4. Drafting the guidelines to control the presence of alien invasive species in Iraq, to maintain ecosystems and services in Iraq from the threats of alien invasive species. This legislation is currently under review by legal council.
- 5. Regulations on control of fish breeding (aquaculture) using floating cages in the water bodies and closed lakes in Iraq to reduce the impacts on wild-caught fish; these regulations are under the control of agriculture, environment and water resources authorities.

### For the implementation measure, please indicate to which national or Aichi Biodiversity Target(s) it contributes.

NBT 16: By the end of 2016, a national assessment is published of the state of provisioning, regulating and cultural services supplied by natural ecosystems and their importance for rural and urban people and on management options to be developed for the sustainable supply of ecosystem services.

NBT 17: By the end of 2018 a national strategy/sub-national strategy is established for the sustainable management of ecosystems to supply important ecosystem services for rural and urban people.

### Assessment of the effectiveness of the implementation measure taken in achieving desired outcomes:

Measure taken has been ineffective

### Please explain the reason of selection and where possible indicate the tools or methodology used for the assessment of effectiveness above.

This measure was set as ineffective as the list of ecosystem services was only updated, with no classification of their use by rural and urban people. No strategy was developed for the use of ecosystems services in a sustainable way; instead the quantity of different legislation was used as an indicator.

### Relevant websites, web links and files.

- 1. The Fishing regulations in the Marshlands No 2 of 2017. (In Arabic).pdf.
- 2. Controls for granting environmental approval to environmental projects that affect the World Heritage property (in Arabic).pdf
- 3. Draft Regulations for the Regulation of Tourism in the Natural and World Heritage Sites of 2018. (In Arabic).pdf
- 4. Controls and mechanisms for the installation of floating cages to raise fish in the water bodies in Iraq. (Arabic).pdf
- 5. Control on Fish breeding using closed system. (Arabic).pdf www.moen.org/6NR/regulations

### Other relevant information

#### **Case Study**

### Ethnobotany of the Hawraman region of Kurdistan Iraq

The medicinal plants represent one of the provisioning services supplied by ecosystems in Iraq. In the Hawraman region, southern Kurdistan, which is located in the Zagros mountains forest steppe Ecoregion, 64 plant species, belonging to 30 families, were studied through an ethnobotanical survey which characterized various traditional uses, including local foods, medicines, tools, gums, fodder, tanning, and dyes. The ethnobotanical compilation presented is based on information from the local elderly generation via recorded interviews, the purchase and photography of artefacts from craftsmen shops, and documentation throughout the year of the native wild plants on sale in the markets of Hawraman towns and villages. Medically, the leaves, rhizomes, root, leaves, and flowers are used in treatments for many diseases. Some examples of medicinal plants in Hawraman region: *Adiantum Capillus-Veneris L.* (Pteridaceae), *Ammi Majus L.* (Apiaceae; K: danpakrawa), *Alcea Kurdica* (Schlecht.) *Alef., Althaea Officinalis L.* (both Malvaceae) Althaea *Cannabina L., Anchusa Italica* (*Boraginaceae; K: Gozrwan*).

Reference: https://huh.harvard.edu/files/herbaria/files/20 1 85 ahmad askari.pdf

### Obstacles and scientific and technical needs related to the measure taken

### **Obstacles:**

- 1. Poor level of knowledge, information and understanding of the concept of ecosystem services and the economic value derived from the biodiversity.
- 2. Lack of assessment and studies on ecosystem services and their uses by rural and urban communities.
- 3. Lack of national expertise on drafting strategies about ecosystem services.
- 4. Funding support is the main obstacle to achieve the above actions.

### **Requirements:**

- 1. Undertake studies and assessment of critical ecosystem services in Iraq.
- 2. Establishment of a geographical database of major ecosystem services in Iraq and identify threats to natural ecosystems and their services.

# NBSAP A.2.h: By 2018 Amend existing legislation or develop a new regulation for the protection of lands from desertification risk and restoration of desertified lands, thereby providing special measures to protect restored lands.

Describe a measure taken to contribute to the implementation of your country's national biodiversity strategy and action plan

A regulation draft entitled "**Reducing Desertification for the Conservation of Biological Diversity**" has been prepared through the formation of a technical team of stakeholders (MoHEnv/ / Natural Ecosystems Department and Water and Soil Monitoring Department), MoHESR/ University of Baghdad, MoA/ Forestry and Desertification Control, MoWR). The draft highlighted the specificity of desertification as a threat to biodiversity and established a number of requirements to protect biodiversity from the desertification impact. The draft highlighted:

- The measures to be taken by the executive entity to reduce desertification, for example sand dune stabilization, planting trees, use of modern irrigation and harvesting technologies.
- Mandates of each entity (Environment, water resources and agriculture) to combat desertification.
- List of actions to protect biodiversity and land from degradation.
- The draft is currently under review by the relevant authorities of the Iraqi Government.
- On providing special measures to protect restored lands, GEF funded project (Sustainable Land Management for Sustainable Livelihoods in the Degraded Areas of Iraq) is initiated to implement this action. The aim of the project is to sustainably manage and use globally significant ecosystems, and to reduce land degradation and conserve marshland ecosystems in Iraq for improved livelihoods and ecosystem resilience and services. It will also develop a package of modifications

in agricultural policies and legislation for conservation agriculture as mentioned in Project Component 1/Outcome 1.1.

The project will be implemented with FAO support in August, 2019.

### For the implementation measure, please indicate to which national target or targets it contributes

NBT 9: By the end of 2020, about 1,000 square km of desertified shrub land and grassland have been restored.

NBT 6: By the end of 2020, the reasons for loss and degradation (i.e. the species that used to be present in that habitat are not there anymore, and the services that the people expected or used are reduced or absent) of each of the natural (not altered by human intervention), semi-natural and human modified habitats of Iraq have been identified to inform conservation actions.

### Assessment of the effectiveness of the implementation measure taken in achieving desired outcomes:

Measure taken has been partially effective

### Please explain the reason underpinning selection and where possible indicate the tools or methodology used for the assessment of effectiveness above

Draft legislation has been prepared. It is still in the process of ratification, and land restoration project imlementation has been delayed for some technical issues, both measures did not meet the action deadline.

### Relevant websites, web links and files

Project Identification Form: Sustainable Land Management for Sustainable Livelihoods in the Degraded Areas of Iraq. Pdf www.moen.org/6NR/studies and reports

### Obstacles and scientific and technical needs related to the measure taken:

#### **Obstacles:**

- 1. Limited experience in drafting legislation.
- 2. Endorsement of legislation concerned with biodiversity is a major challenge because the issue is not a high priority.

#### Needs:

- 1. Capacity building in drafting legislation: support is needed from related specialized organizations.
- 2. Assessment of the effectiveness of current legislation to identify areas of strength and weakness.
- 3. Building capacity of government employees from the relevant authorities on the assessment of current legislation related to land degradation and desertification.
- 4. Technical and financial support by the international organizations to address the above actions.

# NBSAP A.2.j: By 2018 Cross-sectoral Guidelines for sustainable use (of natural resources) and sustainable production and consumption methods are drafted to be integrated into relevant sectoral policies

### Describe a measure taken to contribute to the implementation of your country's national biodiversity strategy and action plan.

Iraq has a solid base of legislation aimed at protecting and using natural resources in a sustainable manner. In the (NBSAP A .2. g), a variety of different legislation included information about the sustainable use of natural resources. The regulations on control hunting in marshes No. 2 of 2017, is to sustain use of natural resources (e.g. fish and birds), also the instruction on fish breeding (aquaculture) using floating cages in the water bodies and closed lakes as a method of sustainable production for food security in addition to reducing the threat impact on the wild-caught fish in Iraqi waters.

In MoA who is responsible for food security, there are legislation concerned with use of aquatic resources and local wildlife (Law No. 48 of 1976 & Law No.21 of 1979). There is also legislation about exploitation of agricultural lands, and on crops and other dietary products, highlighted in the MoA annual plans and water resources policies. To ensure the water quantities required for domestic, agriculture and industrial consumption, in addition to the water allocation in the marshland, water balance is considered in the MoWR plans and strategies.

So, each sector has its own policies and benefits; a comprehensive cross-sectorial policy is recommended to realise potential synergies.

### For the implementation measure, please indicate to which national or Aichi Biodiversity Target(s) it contributes.

NBT16: By the end of 2016, a national assessment is published of the state of provisioning, regulating and cultural services supplied by natural ecosystems and their importance for rural and urban people and on management options to be developed for the sustainable supply of ecosystem services. Assessment of the effectiveness of the implementation measure taken in achieving desired outcomes.

NBT 17: By the end of 2018 a national strategy/sub-national strategy are established for the sustainable management of ecosystems to supply important ecosystem services for rural and urban people.

### Assessment of the effectiveness of the implementation measure taken in achieving desired outcomes:

Measure taken has been ineffective

Please explain the reason of selection and where possible indicate the tools or methodology used for the assessment of effectiveness above

The action was not achieved within the deadline.

### Obstacles and scientific and technical needs related to the measure taken:

### **Obstacles:**

- 1. Lack of interest among policymakers.
- 2. Poor capacities in drafting the guidelines.
- 3. Financial support is a obstacle.
- 4. Weak coordination and limited cooperation amongst and between relevant insitutions and stakeholders.

### Needs:

Technical support will be required to embark on an initaitve for stakeholders' engagement.

NBSAP A.3.a: By 2016 the purposes and values of the ten proposed PAs have been identified and by the end of 2020 ten new protected areas have been gazetted and established. Within one year from the PAs establishment the management plan is defined (in accordance with the National legislation on PAs and with international guidelines, including identification of values and criteria, the PAs qualifying for AZE18 sites, the management authority, the funds, the staff, the social aspects etc.).

### Describe a measure taken to contribute to the implementation of your country's national biodiversity strategy and action plan

Nineteen protected areas (refer to the table 2-6 below) were proposed through a vote of the National Commission for protected areas, which is formed under the Protected Areas Law No.2 of 2014. These proposed areas are still under ratification by the related authorities for declaring them officially in the official Iraqi gazeteer. However, one of the sites listed below (Central Marshlands) was declared a protected area in 2013 under the name of the National Park in the Marshlands of Mesopotamia. Five sites are formally designated as protected sites (see Figure 2-15).

#	Proposed site	Ecoregion	Classification by IUCN
1	Dalmaj Marsh	Arabian desert and east Sahero- Arabian Xerik Shrubland	Natural reserve
2	Mosul Lake	Middle east Steppe	Natural reserve
3	Peramagroon Mountain	Zagros Mountain forest Steppe	Natural reserve
4	Razzaza Lake	Arabian desert and east Sahero- Arabian Xerik Shrubland	Natural reserve
5	Tharthar Lake & Dhebaeji Field	Mesopotamian Shrub desert	Natural reserve
6	West Hammar	Tigris-Euphrates alluvial salt Marsh	Natural reserve
7	Khor Al-Zubair Marshes	South Iran Nubo- Sindian desert and semi desert	Natural reserve
8	Qara Dagh	Zagros Mountain forest Steppe	Natural reserve
9	Wadi Al-W'eir & Sh'eeb Abu-Talha	Arabian desert and east Sahero- Arabian Xerik Shrubland	Natural reserve
10	Haditha Wetland and Baghdadi	Mesopotamian Shrub desert	Natural reserve
11	Teeb Oasis & Zubaidaat	South Iran Nubo- Sindian desert and semi desert&Tigris- Euphrates alluvial salt Marsh	Natural reserve
12	Barzan Area and Gali Balnda	Zagros Mountain forest Steppe	Natural reserve
13	Al-Qosh	Zagros Mountain forest Steppe	Natural reserve
14	Badra and Zurbatiyah	South Iran Nubo- Sindian desert and semi desert& Mesopotamian Shrub desert& Tigris-Euphrates alluvial salt Marsh	Natural reserve
15	East Hammar	Tigris-Euphrates alluvial salt Marsh	Natural reserve
16	Coral reef in marine area (new site)	Arabian Gulf	n/a
17	Suwaibaat (or Sleibaat)	Arabian desert and east Sahero- Arabian Xerik Shrubland& Tigris-Euphrates alluvial salt Marsh	Natural reserve
18	Sakran Mountain	Zagros Mountain forest Steppe	National Park
19	Sawa lake	Arabian desert and east Sahero- Arabian Xerik Shrubland	Ramsar site
20	The Ahwar of Southern Iraq		World heritage site
21	Hawizeh Marsh		Ramsar site
22	Hammar lake		Ramsar site
23	Central Marshes		National Park and Ramsa site

Table 2-6: showing the proposed natural protected sites and the name of the environmental zone (KBA).

Please note that some of these sites are not (yet) shown in the Protected Area database.



Fig 2-16 Team from the project "Preliminary Steps to Form a Network of National Protected Areas in Iraq" Nov 2017. Representatives from the International Union for the Conservation of Nature (IUCN)/ the Regional Office for West Asia, MoHEnv, UN-Environment, and (GEF) met in Amman in 23 Nov 2017, to launch the "Initial Steps to Form a Network of National Protected Areas in Iraq". The GEF-funded project aims to ensure effective management improvement of existing and future protected areas in Iraq as a means of preserving biodiversity and sustainable use in the country

### For the implementation measure, please indicate to which national target or targets it contributes

NBT 15: Establish ten new protected areas.

### Assessment of the effectiveness of the implementation measure taken in achieving desired outcomes:

 $\boxtimes$  Measure taken has been partially effective.

### Please explain the reason of selection and where possible indicate the tools or methodology used for the assessment of effectiveness above

Measure taken has been partially effective due to:

- There are five Protected Areas already ratified (refer to World Protected Database accessed on 24/04/2019).
- Nineteen further Protected Areas were proposed by the National Committee for Protected Areas and submitted to the Council of Ministers (in 2017) for approval. This represents the achievement of the first part of the executive program for this target.
- The second part of the implementation program for this target, which relates to the identification of protected area management plans, in accordance with national legislation on protected areas and international guidelines, including the definition of values and standards, competent local authorities for sites, management authority, funds and personnel, has not been achieved.

Moving forward it is helpful to use the connectedness between protected areas as a measure of the linkages between the network of sites (e.g. see Figure 2-18).

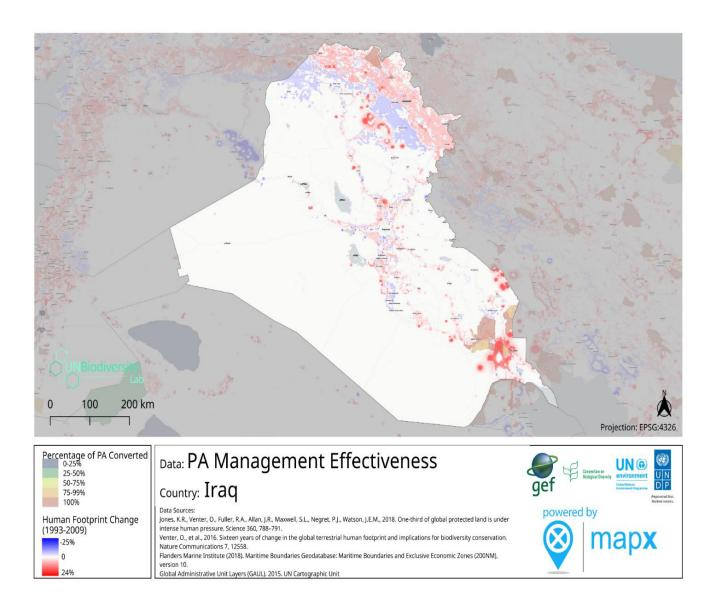


Figure 2-17 small proportion of Iraq's land area currently covered by protected areas. Note areas in brown show locations of protected areas; areas in white, pink and blue also indicate the absence of protected areas. The management plans are only available for three protected areas in the protected area database, <u>https://www.protectedplanet.net/country/IQ</u>, accessed on 24/04/2019).

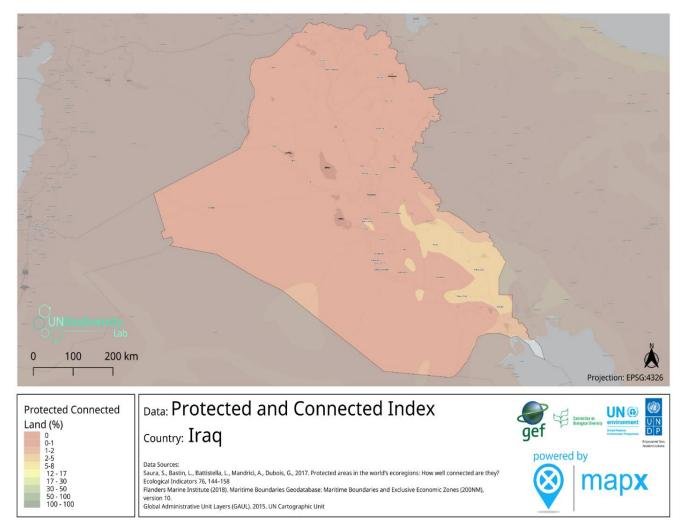
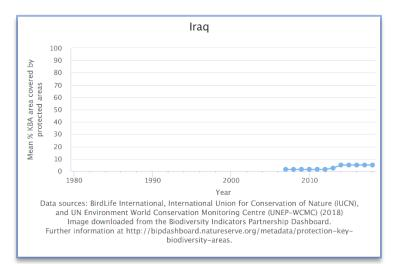


Figure 2-18 the connectedness between protected areas in Iraq is either absent or very low. This metric is a useful tool to indicate progress (now and in the future) of connectedness (an important measure of resilience for a protected area to support wildlife populations).

Figure 2-19 The percentage of Key Biodiversity Areas (KBAs) that are afforded protection within the protected area network in Iraq.

The small land area protected will grow as more sites are identified and then formally ratified.



#### **Other information**

#### Case study on local communities' engagement in protecting their Protected Site

One site in Iraqi Kurdistan, the Barzan Area, in Kurdistan region is noteworthy for having, until recently, only informal environmental protection. Protected since the early 20th century through tribal prohibition and controls on hunting and habitat use, this KBA site covers an area of over 110,000 hectares representing approximately 4% of the Zagros Mountains Forest Steppe (PA0446) ecoregion in Iraq. The benefit of long-term protection for this extensive area can be seen in the fact that this is one of the few sites in Iraq where a large population of the globally Vulnerable Wild Goat *Capra aegagrus* can easily be seen. It is a noteworthy lesson that the Barzan protected area, which has achieved a relatively high level of protection since the beginning of the last century, was created only by local community agreement.

(Source: KBA assessment 2017)



Fig 2-20 Road sign upon entering the Barzan Area (IQ004) posted by the KEPIC in Erbil @A Bachmann/NI

#### Obstacles and scientific and technical needs related to the measure taken:

#### **Obstacles:**

- 1. The length of time it takes for the process of ratification of new protected areas (PAs) is a major obstacle.
- 2. Limited experience of creating comprehensive management plans for PAs.
- 3. Security conditions restricted field surveys, especially in Mosul and Anbar governorates.

#### Scientific needs:

- 1. Surveys and data collection programs on more parts of Iraq for potential future protected areas.
- 2. Monitoring programs for existing biodiversity areas sites identified by the KBA study.
- 3. Research on natural resources in PAs.

#### **Technical needs:**

- 1. Intensive capacity building program for all stakeholders (on national and local levels) on PAs (social, environment and economic) assessment, and the sustainable natural resources management and planning, including engagement of NGOs, media and local communities with due consideration given to gender in processes.
- 2. Training on drafting project proposals.
- 3. Decision makers involvement for better understanding of the value of PAs.

#### Financial needs:

Financial support to achieve the actions listed above.

NBSAP A.3.b: By 2017, the list of endangered species in Iraq has been published, the data on their numbers and the primary threats affecting these species are provided for the conservation measures and the formulation of plan of action. By 2020, the Action Plan had been finalized.

Describe a measure taken to contribute to the implementation of your country's national biodiversity strategy and action plan

(1) Programmes and Initiatives

Five programmes are related to the action (some of them are directly related, refer to (a) and (b) below however, (c), (d), (e) are indirectly related)

(a) The first step in implementing action A.3.b was forming a national committee chaired by MoHEnv in August 2017 to produce a national list of threatened species in Iraq.

(b) Biodiversity data collection was carried out for species of flora and fauna, for endemic plants that exist in Iraq, and the classification of those species threatened with extinction are shown in the Table 2-7 below. Please note that on this information differs from that presented in the IUCN Red List database (<u>https://www.iucnredlist.org/search</u> - accessed on 22/05/2019) which reports the following totals in each threat category across all taxa: Critically Endangered (7); Endangered (20); Vulnerable (56); with a further 76 classified as 'Near-Threatened'.

Class	Threatened			Near	Total of
	Critically	Endangered	Vulnerable	Threatened	Threatened
	Endangered	_			and Near
	( <b>CR</b> )	(EN)	( <b>VU</b> )	(NT)	Threatened
					species
Vertebrates					
Mammals	-	4	13	8	25
Birds	3	6	11	23	43
Reptiles	2	4	3	2	11
Amphibians	1	-	1	-	2
Fresh Water Fishes	4	1	6	-	11
Marine Fishes	2	9	14	23	48
Plants (including	8	27	57	7	99
endemic plants)					
Invertebrates					
Anthozoa	-	-	13	27	40
Insects	-	-	3	3	6
Bivalvia	1	-	-	2	3
Total	21	51	121	95	288

Table 2-7 List of Flora and Fauna in Iraq with degree of threats based on published research.

Based on this list, the total number of threatened and near-threatened species (fauna and flora including endemic plants) in Iraq total 288 species (193 species are classified as either "Critically Endangered", "Endangered" or "Vulnerable", and 95 species are "Near Threatened").

The checklists were seen in the KBA surveys in Iraq included:

Table 2-8 Iraq's Key Biodiversity Areas book in 2017, which highlights threatened species conservation status.

Critically Endangered	Endangered	Vulnerable	Near Threatened	Total
	2	5	2	9
	1	2	1	4
1		1	1	3
			Total	16
	•	•	•	EndangeredThreatened252121111

Eighty-five fish species (59 freshwater and 26 marine species) were recorded by the KBA surveys and by subsequent surveys conducted by Dr. Jorg Freyh of the Leibniz-Institute of Freshwater Ecology and Inland Fisheries in Germany, which included

	Critically Endangered	Endangered	Vulnerable	Near to Threatened	Total	
Freshwater fish	3	-	5	1	9	
Marine Fish	-	-	-	1	1	

(c) Protected Areas (PAs) have a major role in species conservation. Iraq has developed a program to create and expand a protected area network (refer to NBSAP A.3.a).

(d) The ecotourism regulations will be crucial to minimize the main threats and impacts on threatened species and habitats. Measures taken included forming a national committee to develop regulations and best practice for ecotourism in the Mesopotamian Marshes (the first site designated as a PA). This committee is populated by representatives of relevant NGOs and relevant Ministries: Tourism and Archaeology; Planning; Higher Education; Agriculture.

(e) The impact of climate change on species was evaluated in the adaptation and vulnerability measures section of Iraq's Initial National Communication INC, one of Iraq's national requirements to UNFCCC; in addition a committee for National Adaptation Plan has been formed by MoHEn in June 2018.

#### (2) Policies and Legislation

Further information about policies and legislation of threatened species is covered in (NBSAP A.2.f).

#### For the implementation measure, please indicate to which national target or targets it contributes

NBT 20: By the end of 2020 the list of threatened species of Iraq has been published and an action plan for the conservation of priority species is produced

#### Assessment of the effectiveness of the implementation measure taken in achieving desired outcomes:

Measure taken has been partially effective

# Please explain the reason of selection and where possible indicate the tools or methodology used for the assessment of effectiveness above

Pressures on biodiversity in Iraq have increased since the publication of the last national biodiversity report (5<sup>th</sup> national report and NBSAP). For example, the highest temperatures ever recorded in Iraq were in 2014 and 2015 and these were associated with substantial decreases in precipitation. In addition, Iraq has faced severe water scarcity issues due to hydrological projects in adjacent countries (where discharge from upstream has fallen dramatically due to the infractrucures projects, such as dams), which caused drought, habitat loss, and subsequent changes in socio-economic conditions.

According to the changes outlined above there is an urgent need to update the list of threatened species of the country. However, the ability to complete all the necessary actions taken to achieve the National Target requirements were impacted by the critical security circumstances in Iraq. Therefore, the effectiveness of the action A.3.b was scored as "partial effectiveness". The timeline of National Target 20 was an implementation phase between 2017 to 2020. Therefore, progress is approximately 50% in 2018 with two years left for completion. Despite the difficulties mentioned above, the government succeeded in

completing a list of the threatened species of fauna in Iraq which includes lists of national and global threatened species in Iraq (see Annex 2).

In addition, the government has developed legislation regarding the threatened species of Iraq (refer to NBSAP Action A.2.f) and taken important steps to protect the species and their habitat (for instance, the Mesopotamian Marshlands were selected and nominated as a World Heritage site in 2016).

Despite the existence of effective wildlife/environmental protection legislation/laws, the implementation still is not fully applied due to weak enforcement and incomplete up-to-date checklists of species. Therefore, more field research/surveys, capacity building, and financial resources are needed in the next two years of the implementation process.

#### Relevant websites, web links and files

KBA <u>https://www.amazon.com/Key-Biodiversity-Areas-Iraq-Nature/dp/0988651467</u> Iraq's initial national communication to UNFCCC.pdf <u>www.moen.org</u>/6NR/studies and reports <u>https://reliefweb.int/sites/reliefweb.int/files/resources/Climate%20change%20In%20Iraq%20Fact%20sheet%20-</u> <u>%20English.pdf</u>

https://www.researchgate.net/publication/280606885\_Checklist\_of\_the\_Mammals\_of\_Iraq\_Chordata\_Mammalia

<u>http://www.Moen.Gov.Iq/Portals/11/Status-Of-Euphrates-Soft-Shelled-Turtle-Rafetus-Euphraticus-In-The-Iraqi-Central-Marsh%20.Pdf</u>

https://www.researchgate.net/publication/320076208 Annotated Checklist to the Birds of Iraq

https://www.researchgate.net/publication/325879533\_Annotated\_checklist\_of\_reptilian\_fauna\_of\_basrah\_south\_of\_Iraq

https://www.researchgate.net/publication/328650602 Checklist of the fishes of the newly discovered coral reef in Iraq north-west Arabian Gulf with 10 new records to the Arabian Gulf

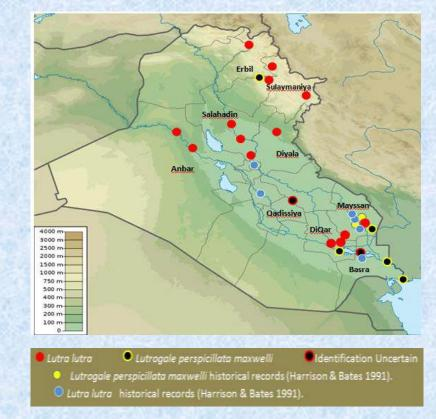
#### Other relevant information,

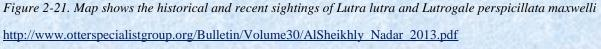
#### Case Study

The Mesopotamian Marshes were nominated as a UNESCO World Heritage site based on its biological and archaeological values. Prior to 2014, the Iraqi authorities nominated four wetlands as Ramsar sites. In addition, Iraq's first national park (Central Marshes) was declared in 2013. As a result of this designation MoHEn recommended that the Marshes component was selected within the heritage list due to the outcomes of many studies, and many academic articles focused on species and habitat published between 2014 and 2018.

The occurrence of many animal and plant species have been an important part of the nomination of the Mesopotamian Marshes as a UNESCO World Heritage site. The persistence in occurrence of Iraq's Smooth-coated Otter, *Lutrogale perspicillata maxwelli*, after the marshlands flooded again in 2003 represented a remarkable recovery of this endemic flagship species in Iraq. The study of the Al- Sheikhly et al. (2013) recorded the persistent occurrence of this taxon in four provinces in southern Iraq during 2005-2012, with a rediscovery (which was a a large range extension) at one site in northern Iraq (Kurdistan).

The Map below shows the occurrence of Iraq's Smooth-coated Otter (shown by the red dots).





#### Obstacles and scientific and technical needs related to the measure taken:

Following the publication of the fifth national biodiversity report and NBSAP, a range of initiatives to develop biodiversity by the Iraqi authority have been advanced. Scientific and technical cooperation between the stakeholders and MoHEnv in several fields has occurred between 2014 and 2018 including threatened species, protected areas, impact of climate change, ecotourism, and desertification.

#### **Obstacles:**

- 1. High security conditions in some governorates (e.g. Mosul, Anbar) cannot be covered by field surveys.
- 2. More interest and concern needed by decision makers about threatened species in Iraq.

#### Scientific needs:

- 1. Data collection (surveys) across many parts of the country and regular monitoring of biodiversity. This is important to address the gaps in the existing database of some taxa, especially flora. This type of discrepancy is common amongst different taxa globally, for example all mammals and birds have been assessed multiple times but only a small proportion from some groups have even been assessed once <sup>(3)</sup>, Such relative differences are mirrored in data from field surveys and scientific publications.
- 2. There have been substantial efforts by the Iraqi government since 2009 when Iraq ratified the UN Framework Convention on Climate Change, UNFCCC. Iraq has formed several national committees to tackle climate change. However, the data regarding impact of climate change on threatened species is limited. Such work requires high scientific and academic expertise with high modelling and prediction capability for assessing the impact of climate change on threatened species.
- 3. Increasing ecotourism activities can have a direct impact on threatened species. In recent years, there was a focus by the Iraqi government to develop national plans of ecotourism in the country's Protected Areas such as the Mesopotamian Marshlands. One of the main obstacles that faced this area is lack of legislation and guidance on best practice.
- 4. Drought is one of 11 threats to threatened species in Iraq (KBA assessment report, 2017); however, the extent of this threat has not been assessed in the report due to lack of information. Iraq faced a severe drought which had negative consequences on the Iraqi environment. Despite cooperation at the national and regional levels to tackle drought and desertification in Iraq, there remain serious obstacles to tackling this issue due to lack of data (e.g. regarding Land Cover Classification) and limited financial allocations.

#### **Technical needs:**

- 1. Training of field survey methods (for biodiversity and threat recording).
- 2. Capacity building for individuals and communities for actions to preserve biodiversity.

<sup>(3)</sup> (Brooks et al. 2016 https://www.nature.com/articles/sdata20167.pdf).

NBSAP A.3.c: By 2017 identify the desertified areas of Iraq, by comparison with historical data and evaluate the total surface of these lands and select among all the inventoried desertified lands 1000 Km<sup>2</sup> of ecologically valuable shrub land-grassland to be restored. By 2018 draft an action plan for restoration of the selected lands; by 2020 the action plan is on-going.

Describe a measure taken to contribute to the implementation of your country's national biodiversity strategy and action plan.

MoA is considered the main agency responsible for implementing the actions to combat desertification in Iraq. There are two main areas of focus: (i) to stabilize sand dunes; (ii) the development of vegetation cover and forests. Action was originally intended between 2010 - 2016, and 60% of the MoA's project outcomes were achieved, but this was suspended because of the cessation of financial resources caused by a combination of the drop-in oil prices (and associated economic problems) and the budget needed to fight terrorism (e.g. ISIS attack on Mosul).

The total area of arable lands is 51,616,179 donum <sup>(4)</sup> (32.6% of total land), and the cultivated land is 14,024,111donum (27% of the arable land) on 2014 (excluding KRG)

(*Reference: Ministry of agriculture /agriculture statistics*,2014)<sup>(5)</sup> <u>http://www.zeraa.gov.iq/index.php?name=Pages&op=page&pid=98</u>

(4)  $1 \text{ Km}^2 = 400 \text{ Donums}$ 

<sup>(5)</sup> Note: After 2014, no statistical data available for governorates under conflict

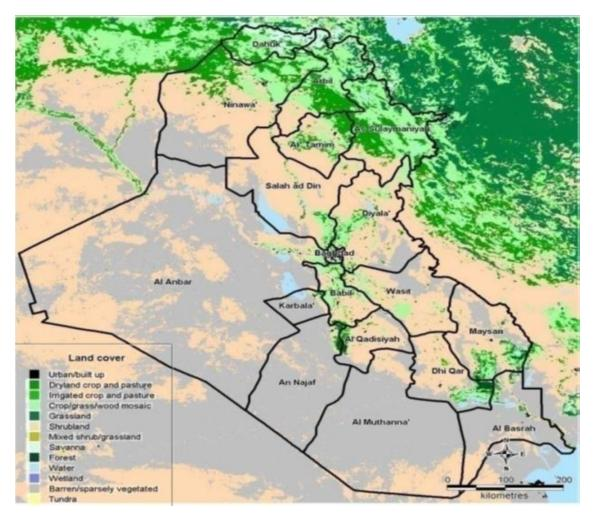


Figure. 2-22 Distribution of the main types of land cover in Iraq

Where it is found that the arid barren lands occupy large areas, especially in the western plateau, with important areas for land covered with brush and shrubs. The land cover, which includes agricultural areas, are small areas located only around the irrigation areas, except for the northern areas. As shown in Figure 2-22 shows the different land cover types including water and wetland distribution in Iraq.

Source: National Program of sand and dust storm combat in Iraq (2015-2020) <u>www.moem.org</u>/6NR/studied and reports

The area of desertified land area in Iraq was identified, except for the Kurdistan region, which is 26,778,563.1 Donums (66,946 Km<sup>2</sup>), as shown in the table issued by the Ministry of Agriculture / Directorate of forests and combating desertification.

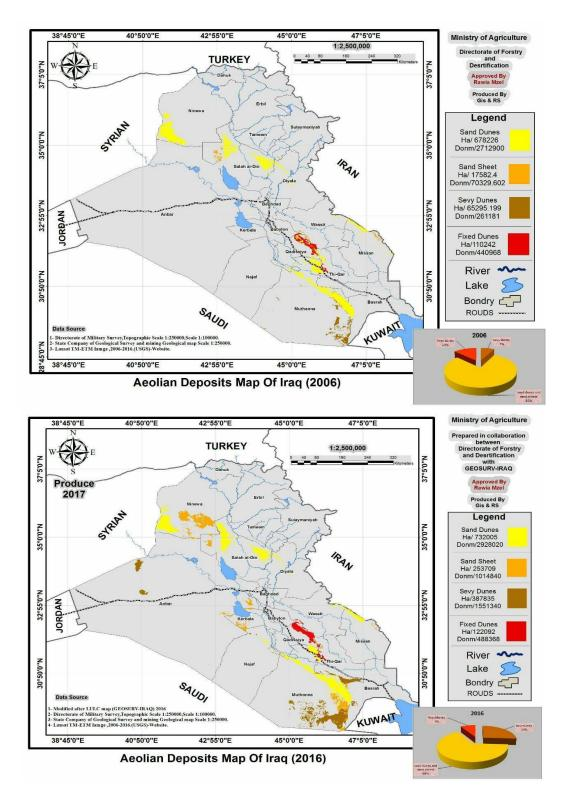
Land in Iraq faced deterioration, land desertification and degradation specially the movement of sand dunes and a frequent occurrence of dust and storms in the middle and south of Iraq. According to the Ministry of Agriculture in 2016, sand dunes constitute four million donum (1000km<sup>2</sup>) in the middle and south of Iraq, and around 5.5 million donum (13,7500km<sup>2</sup>) in all Iraq (see Table 2-9 below).

Table 2-9 shows the area of degradation land in Iraq, details of the desert land area on governorates level and the type of the status in donum.

(Kurdistan region is not included in this Table)

Governorates	Desertified Land/donum	Lands threatened by desertification /donum	Area of sand dunes/donum	Area of salty and plowed lands/donum
Muthanna	6515160	13796000	1486770	7283000
Najaf	666568	10287900	31597.301	369067
Qadissiya	338226	1300360	59516	102796
Missan	1439960	2423940	91724.398	1162620
Anbar	7467920	45804400	72126	2344330
Babylon	26921.801	317202	2656.24	40510
Baghdad	87973.602	414612	NIL	NIL
Salah al-Din	929360	4982240	1235420	585488
Basrah	3348780	2920310	10781.8	626952
Thi-Qar	1459660	1759030	68566.398	539384
Diyala	657476	1737990	49147.602	103204
Wassit	1106680	2093360	25764.699	269713
Kerbala	428932	1094350	29768.199	89255.203
Karkuk	11725.7	661980	NIL	NIL
Mousl	2293220	4137640	1078000	NIL
Total	26,778,563.1	93,731,314	5,494,200	13,516,319.2
% from total land area	15.3 %	53.5 %	3%	8%
land area without cover in Iraq	139,520,396.3			
% of land without cover in Iraq	79.8%			

An increase of 70% in the total area of net dynamic change of sand dune in Iraq within 10 years after 2006 (see Figure 2-23).



*Fig* 2-23 *Change in sand dune and sand sheet areas between* 2006-2016. (Source: Ministry of agriculture/Directorate of forests and combating desertification)

Desertification area in KRG was considered a small area compared to the rest of the other areas of Iraq as most of the territory of Kurdistan is located in rain-secured areas.

The desertification exists in the Kurdistan region, especially in the areas that fall within the regions that are non-rain-secure and semi-secure areas. MoAWR in KRG has estimated that more than 7000 donum of agricultural, forests and pastoral areas in Erbil are affected by desertification and drought. Karimyan is the area most affected by desertification in KRG, about 1,550,000 donum is considered rocky lands (not suitable for agriculture), other pastoral areas in KRG have also been affected by drought with resultant poor plant cover.

For the other part of the action MoHEnv in coordination with MoA was awarded a project entitled "Sustainable Land Management for Sustainable Livelihoods in the Degraded Areas of Iraq" funded by the Global Environment Facility (GEF). The aim of the GEF project is to sustainably manage globally significant ecosystems, and to fight against land degradation and conserve marshlands ecosystems in Iraq for improved livelihoods and ecosystems resilience and the resultant services that can flow from these areas. The FAO is the implementing agency, the action taken for this target was covered by Component 2 /Outcome 2.2 of the Project (refer to PIF of the Project). As per the PIF, the submission date of the project was 17 March 2017 with a project duration of 48 months. However the project was delayed for technical issues; the implementation will begin in August 2019.

The following project sites have been preliminarily identified to meet the objectives described above:

- Rehabilitation of Badia Al-Shawya area in the district of Al-Salman in Al-Muthanna Governorate (area of 3000 hectares).
- Sustainability and livelihood improvement, in Al-Majd area of Al-Muthanna governorate (area of 3000 hectares).
- Sustainability and Improvement of Livelihoods, in the villages of Al-Tar area, adjacent to Hor Al-Hamar Al-Gharbi area in Dhi Qar Governorate (area of 4000 hectares).

#### For the implementation measure, please indicate to which national target or targets it contributes

NBT 9: By the end of 2020, about 1,000 square km of desertified shrub land and grassland have been restored.

#### Assessment of the effectiveness of the implementation measure taken in achieving desired outcomes

 $\boxtimes$  Measure taken has been partially effective.

# Please explain the reason underpinning selection and where possible indicate the tools or methodology used for the assessment of effectiveness above

The classification of desertified land in Iraq according to MoA was identified but comparison with historical data and rate of desertification to the total area are not available.

The Project funded by GEF aims to help achieve sustainable management of degraded lands. The project aims to reclaim 1000 km<sup>2</sup> of land (from desertification), the successful grant application is taken as partial success for this target.

#### Obstacles and scientific and technical needs related to the measure taken:

#### **Obstacles:**

- 1. Difficulties with water shortage due to upstream dams both within and outside of Iraq may be an obstacle to implement some of the project actions efficiently.
- 2. The security situation and the exposure to military operations and their aftermath, especially in the governorates that have been exposed to terrorist acts, makes it difficult to implement reclamation actions, so implementation is likely to be restricted to the southern provinces.
- 3. Coordination between authorities on national and local levels to secure the water needs is required for the implementation of reclamation projects.

#### Scientific needs:

- 1. Need for the use of modern technologies to control and update natural vegetation with high-resolution images and associated capacity building in this technological field.
- 2. Training on estimation of the productive land degradation cost as well as costs from biodiversity degradation.
- 3. Strengthening national capacities in meteorology, and early warning systems for the state /update of land degradation.

#### **Technical needs:**

- 1. Establishment of database on all kind of land areas, their status, with land degradation assessment.
- 2. Need for modern technologies to monitor and update natural vegetation, spatial data (high resolution maps) and capacity building in this technological field.
- 3. Develop an action plan for land restoration in coordination with key stackholders, identifying the role of each, the technical, financial, and human resources requirements. This would require urgent international support from the specialized agencies.

#### **Financial needs:**

- 1. Although there are projects for the reclamation of desertified lands, their sustainability may face some obstacles that deviate from achieving the goal by 2020, for example, projects established by the MoA/ Department of Forestry and Combating Desertification, which have been delayed due to lack of financial allocations.
- 2. Financial support to cover the above needs.
- 3. Support of research teams to complete field surveys and complete/update information on different ecosystems.

NBSAP A.4.a: By 2016, using the existing available data on habitats under high level of threats (e.g. over hunting and grazing, pollution, war residuals), or with high number of threatened species, develop a GIS map on the most sensitive habitats of Iraq.

Describe a measure taken to contribute to the implementation of your country's national biodiversity strategy and action plan

In addition to the Protected Areas already designated or proposed for designation shown on the World Protected Area database (<u>https://www.protectedplanet.net/</u>) there was a major survey of Key Biodiversity Areas (KBA) in Iraq (published in 2017). The study was carried out by the MoHEnv in cooperation with an NI to identify, document and propose protection of a range of ecologically important sites in Iraq. The surveys covered a wide range of information on biodiversity and site characteristics including threats to each site.

Operational Steps:

1. A network of 82 sites has been established based on various international standards (Important Bird Area IBA and Important Plant Area IPA) covering 6.5% of Iraq's area of 28,388 km<sup>2</sup> for animal and plant surveys. These sites are nominated as protected areas that need to be officially protected by national legislation.

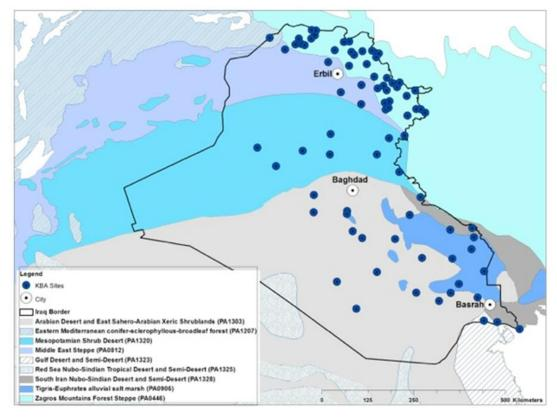


Figure No.2-24 The 82 Iraq KBA Sites shown with regional Terrestrial Ecoregions as defined by WWF.

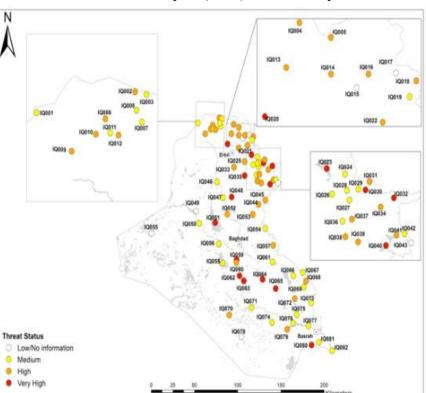
Under the Convention of Biological Diversity (CBD), it is stated that all signatory countries should reach the goal of protecting a minimum of 17% of the major habitats within each country. In the World Protected Area database only 2% of the land area in Iraq is either formally protected or proposed for protection (database accessed on 24/04/2019). The area represented by the Iraq KBAs comprises 7% of the total area of the country and covers a variety of habitat types and thus, if all sites were formally designated, would result in 8.53% of the land area of Iraq under formal protection. Thus the 82 sites identified here represent an important step forward in identifying priority conservation areas for Iraq.

- 2. Thirty-nine of the 82 sites were selected based on the presence of important conserved species, of which 21 sites correspond to non-invasive criteria for the presence of a restricted species.
- 3. The selection of sites specifically important for birds related to 82% of the sites which were identified by the presence of 9 species of birds threatened with extinction (1 critically endangered, 4 threatened, and 4 classifieds as vulnerable to extinction) by the IUCN Red List of Threatened Species. In addition, 42% of the areas important for birds were characterized by clusters of species with a restricted range. Twenty-six of these sites (39%) were suitable for large-scale water and land birds.
- 4. Areas defined according to the criteria of important areas and habitats for plants, included 55% of areas with endemic, semi-endemic and rare (nationally) species. In total Iraq has 180 important plant species (58 endemic, 66 semi-endemic, 56 rare) identified in the KBA document based on IPA criteria for plant species and habitats.

There are many threats that pose a danger to species or habitats in Iraq. These threats are discussed extensively in the individual site assessments of the KBA report (2017). Sites in Iraq often face several

threats (refer to Table 2-10 below) of varying scope and severity. For each threat, a separate map was drafted with information presented spatially about the level of threat. Figure 2-25 shows an example of the distribution of one threat (from agriculture expansion threat) on the 82 sites surveyed as part of the KBA project and reported in 2017.

Figure 2-25. Agricultural expansion and intensification (farming and grazing regimes, aquaculture, forestry practices) threats in Iraq area (KBA report).



Landscapes can change enormously over time. For example, infrastructure such as roads and canals are built and then left to decay; wetlands and lakes may be drained; and agricultural or urban landscapes can expand into new areas. For Iraq information on the location of roads, wetlands and other major landscape features may be missing or inaccurate. The KBA project maps aimed to provide an overall impression of a site and its surrounding area, provide landscape condition and show the preliminary boundary of a specific site that could be used as a basis for later formal protected area designation. For field trips and scientific purposes, it is strongly recommended that more detailed or up-to-date maps are drafted. The maps were produced utilizing Landsat ETM+ satellite images Band 8 (Panchromatic band at 15m spatial resolution) from 2002 (http://landsat.usgs.gov/band\_designations\_landsat\_satellites.php) overlays with a shaded relief produced from the Shuttle Radar Topography Mission SRTM (Digital Elevation Data at 90m spatial resolution) (http://srtm.usgs.gov/index.php). Additional features such as political boundaries, roads, embankments, water-bodies, wetlands, salt marshes, as well as rivers and other waterways were added to the maps where they were available and may not be consistent across the entire country. To maintain consistent map layout, each map depicts only some of the most important settlements, where no settlement is situated near a site, other features were included when possible to help orient the reader. These maps are available to combine with other data sets to provide a GIS map of Iraq with a wide scope of information across different environmental variables.

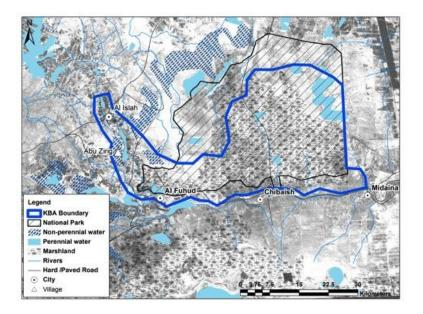


Figure 2-26 example of the preliminary boundary of one of the specific sites from the 82 produced by the KBA survey (published in KBA report in 2017).

#### For the implementation measure, please indicate to which national target or targets it contributes

NBT 14: By the end of 2016 a study and GIS maps of the most sensitive habitats (i.e. under high level of threats and containing high numbers of globally threatened species) have been developed

#### Assessment of the effectiveness of the implementation measure taken in achieving desired outcomes:

 $\boxtimes$  Measure taken has been effective.

# Please explain the reason of selection and where possible indicate the tools or methodology used for the assessment of effectiveness above

The measures taken towards achieving the national objective were effective because of the implementation of the operational program by preparing maps for sensitive habitats within the specified period of time using data obtained from relevant data sources and surveys.

#### Relevant websites, web links and files

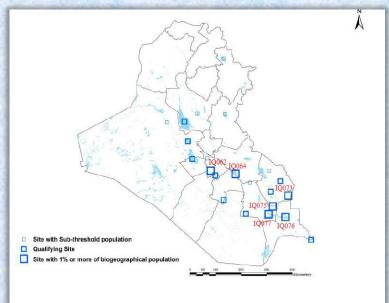
KBA https://www.amazon.com/Key-Biodiversity-Areas-Iraq-Nature/dp/0988651467

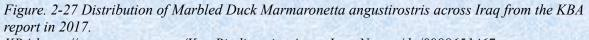
#### Other relevant information,

Below is an example of the data collected for one species (Marbled Duck) by the KBA surveys (2017). This is provided to illustrate the depth and quality of data recorded.

#### Study on the status of a map showing the presence of one of the vulnerable birds, Marbled Duck

This species is found in the marshes in central and southern Iraq, where this bird was recorded from 22 sites (67%) out of the 33 KBA sites in the wetlands. Seven of these sites (21%) were not eligible under the IBA criteria as shown in map below. While the remaining 15 sites meet the criteria of (globally threatened species criteria): North Ibn Najim (IQ076), Hor Al-Dulmaj (IQ064), Hor Al-Huweezah (IQ073), Middle Marshlands (IQ075), East and West Hawr Al-Hamr (IQ076) and IQ077). The remaining eligible sites can also support large numbers of marbled ducks at different times of the year, and therefore providing a protected area system protects all these eligible sites and thus provides a series of sites that ensures a robust network.





KBA https://www.amazon.com/Key-Biodiversity-Areas-Iraq-Nature/dp/0988651467

### Obstacles and scientific and technical needs related to the measure taken:

#### **Obstacles:**

- 1. Survey team had to work in a challenging security conditions in some areas.
- 2. Coordination and information exchange between stakeholders are major obstacles.
- 3. Limited availability of technical expertise to undertake spatial mapping.

#### Scientific needs:

Surveys and data collection and regular monitoring on habitat loss and threats.

#### **Technical needs:**

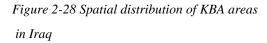
- 1. Technical support on the updating of GIS maps.
- 2. Capacity building on the use of remote sensing techniques.

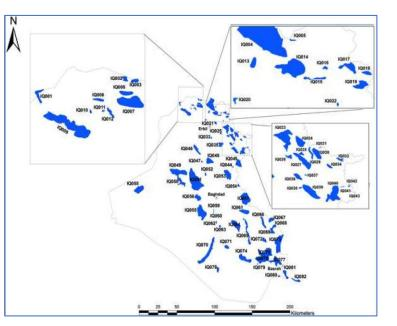
#### **Financial needs:**

Financial resources to cover the above Needs.

### NBSAP A.4.b: By designing a gap-filling program based on the available data for building the GIS database for the identification, extent, condition and protection status of the natural, semi-natural and human modified habitats,

In the KBA report database 82 sites were assessed according to available scientific information, prepared and managed as far as possible using standardized methodology (KBA report 2017). Each site account consists of the site name and basic geographical information; a general site description; a table showing the qualifying species/habitats and their status under each criterion; a description of the important fauna, flora and habitat findings; a threat assessment graph; an overview of conservation issues related to the site, and recommendations, for further actions. These sections also include GIS maps, photographs, and other elements of the assessments.





All 82 sites are shown in Figure 2 – 28 along with individual codes used in the KBA document.

Below is an example of one set of the programme database (KBA report 2017, chapter 7, KBA assessment).



Figure 2-29 A header of one set of the KBA site account

Table 2-10 Threat type and their symbols used in the KBA document of 2017

Th	eat type	Symbol
1.	Agricultural expansion and intensification (farming and grazing regimes, aquaculture, forestry practices)	*
2.	Residential and commercial development	
3.	Energy Production and mining (gravel mining, oil development, electrical towers, etc.)	$\boldsymbol{\mathcal{K}}$
4.	Transportation & service corridors (development of roads and shipping corridors)	
5.	Over-exploitation, persecution and control (logging, hunting, over-fishing, etc.)	۲°
6.	Human intrusions and disturbance - Effects related to non- consumption of biological resources – recreational activities, war, military exercises, work and other activities	
7.	Natural systems modification (dams and changes in water, filling in wetlands, drainage, dredging, canalizations	
8.	Invasive or other problematic species	Not assessed due to lack of information
9.	Pollution (municipal and industrial waste and garbage, noise, air, light, & thermal pollution).	
10.	Geological events (threats from catastrophic geological events)	Not assessed due to lack of information
11.	Climate change, severe weather, drought, floods	Not assessed due to lack of information




Figure 2-30 Threats level in the 'Dukan lake' site.

The database was used to produce GIS maps of the assessed sites. The maps aim to provide an overall impression of a site and its surroundings, provide landscape condition and show the preliminary boundary of a specific site. The GIS maps were produced using Landsat ETM+ satellite images Band 8 (Panchromatic band at 15m spatial resolution) from 2002. (http://landsat.usgs.gov/band\_designations\_landsat\_satellites.php) overlays a shaded relief produced from the Shuttle Radar Topography Mission SRTM (Digital Elevation Data at 90m spatial resolution) (http://srtm.usgs.gov/index.php).

Additional features such as political boundaries, roads, embankments, water-bodies, wetlands, salt marshes, as well as rivers and other waterways were added to the GIS maps where they were available and may not be consistent across the entire country. To maintain consistent map layout, each GIS map depicts only some of the most important settlements. Where no settlement is situated near a site other features were included when possible to help orient the reader.

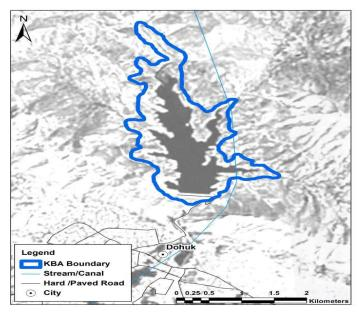


Figure 2-31 A GIS map of one site selected (Dukan) of the 82 from the KBA document 2017.

#### For the implementation measure, please indicate to which national target or targets it contributes

NBT 5: By the end of 2020, produce a GIS database of the extent, condition (i.e. healthy or degraded) and protection status of the natural (not altered by human intervention), semi-natural and human modified habitats of Iraq has been developed

#### Assessment of the effectiveness of the implementation measure taken in achieving desired outcomes:

Measure taken has been partially effective

#### The reason of selection:

The publishing of the KBA report in 2017 was a first step toward the fulfilment of this target. The KBA report fills information gaps for species/natural habitats status and conservation in Iraq by identifying sites that are not currently designated as protected areas. However, the KBA report covered only 82 sites distributed throughout Iraq, so there are many areas which have not been assessed yet.

#### Relevant websites, web links and files

KBA https://www.amazon.com/Key-Biodiversity-Areas-Iraq-Nature/dp/0988651467

Obstacles and scientific and technical needs related to the measure taken:

Same as NBSAPA.4.a

NBSP A.4.c: By 2016 design and carry out a Field work scheme in order to detect loss and degradation of main natural, semi-natural and human modified habitats of Iraq and their reasons, by making a comparison with the natural (old) status – based on the references and literatures and using indicators such as, species, habitat size, ecosystem services provided, etc. By 2020 summarize and store in a complete database the obtained information.

Describe a measure taken to contribute to the implementation of your country's national biodiversity strategy and action plan

All information from the KBA report in 2017 (joint cooperation between MoHEnv and NI) was included in a database. Threats in the KBA project were assessed using the Pressure-State-Response (PSR) Model. The PSR Model relies on three major indicators: pressure, state and response. Pressure indicators identify and track the major threats to important species and habitats. Examples include rates of agricultural expansion, over-exploitation and pollution. State indicators refer to the condition of the site, with respect to its important species and habitats. State indicators might be population counts of the birds or mammals that are present at the site. They might also be measures of the extent and quality of the habitat required by these species. Response indicators identify and track conservation actions: for example, changes in conservation designation, implementation of conservation projects and establishment of Local Conservation Groups.

In addition to collecting data on habitats and species there was explicit data gathering of loss, deterioration and threats through periodic field surveys on a quarterly basis, by the MoHEnv using a special format (mentioned in NBSAP A.4.g) in order to update the information about the state of habitat (mentioned in the KBA report 2017). Example of this information on threats is presented in Fig 2-25 above (NBSAP A.4.a). The threats to these sites will be combined into a prioritization list to guide action of designation of sites.

#### For the implementation measure, please indicate to which national target or targets it contributes

NBT 6: By the end of 2020, the reasons for loss and degradation (i.e. the species that used to be present in that habitat are not there anymore, and the services that the people expected or used are reduced or absent) of each of the natural (not altered by human intervention), semi-natural and human modified habitats of Iraq have been identified to inform conservation actions.

#### Assessment of the effectiveness of the implementation measure taken in achieving desired outcomes:

 $\boxtimes$  Measure taken has been effective

### Please explain the reason of selection and where possible indicate the tools or methodology used for the assessment of effectiveness above

- Threats for all 82 sites categorized as Key Biodiversity Areas have been assessed during surveys and the data has been published in a report in 2017.
- MoHEnv is following up the status of the sites by collecting information using the Biodiversity survey form (refer to NBSAP A.4.g). The MoHEnv distributed the form to environmental directorates in all governorates in April 2018 to collect data from all 82 Key Biodiversity Area sites. Data was collected on a quarterly basis (every 3 months). Three governorates (Kirkuk, Missan, Basra) have so far started and sent two survey reports (as on 04/11/2018) but some regional staff require training to complete the forms (and budget is lacking).

#### Relevant websites, web links and files

KBA https://www.amazon.com/Key-Biodiversity-Areas-Iraq-Nature/dp/0988651467

#### Other relevant information,

#### **Case Study**

In a study conducted by the MoHEnv in August 2018 the risks and threats to natural habitats were assessed for Hor Al Haweezah. The assessment found that the threat of fire and drought was the most severe of the 13 threats adopted by the World Heritage convention. The increase in the value of these threats (by comparing them with the results of the past year) found that drought recorded the highest threat value (8 out of 9) followed by fires (7 out of 9) due to the severe water shortage and high temperatures in the summer. The marsh consists of shallow water levels that can be rapidly lost, and therefore the disappearance of water can have rapid impacts on water birds, animals, amphibians, plants and fish (e.g. bunni fish Mesopotamichthys *(Barbus) sharpeyi*, smooth coated otter *Lutrogale perspicillata* and the smooth-shelled turtle *Rafetus euphraticus*).

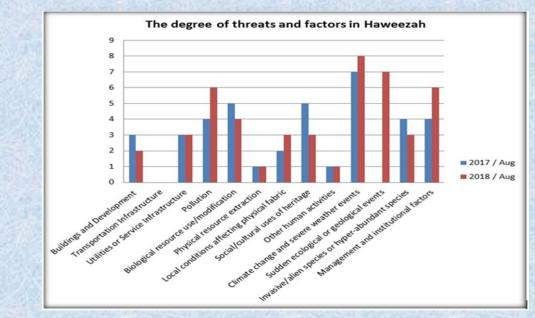


Figure 2-32 shows the threats and factors affecting the natural component of Haweezah marsh in 2018 and comparing them with the AB-2017 assessment.

www.moen.org/6NR/reports and studies

Assessment of Threats and Factors Affecting the Natural Component in al-Haweezah Marsh / Ministry of Health and Environment / AP-2018.pdf

Obstacles and scientific and technical needs related to the measure taken:

Same as NBSAPA.4.a

# NBSAP A.4.d: By 2016 perform an inventory of the main forested areas of Iraq and their type, by 2018 identify and evaluate by comparison with historical data, forest loss and major stresses that caused the loss and still exist.

# Describe a measure taken to contribute to the implementation of your country's national biodiversity strategy and action plan.

An inventory and identification of areas and types of forests (both natural and artificial) was carried out in 2018 across each governorate in Iraq by MoA/Forests and desertification combat directorate.

The natural forests distributed in Kirkuk in addition to KRG, while the artificial forests are distributed in all Iraqi governorates except Al Muthanna and Thi-Qar and Basra as mentioned in the Table 2-10 below.

Table 2-10 Area of forests (natural and artificial) in Donums per each governorate in Iraq (including KRG) on 2018 in donum.

Governorates	Forests			
	Artificial forests		Natural forests	Total Forests
	Area controlled by Governorates	AreacontrolledbyMoA/Forestsanddesertificationcombatdirectorate		
Erbil	8,536	-	543,032	551,568
Sulaimaniyah	17,885	-	607,008	624,893
Dohuk	8,068	-	1,040,908	1,048,876
Ninewa	198	35	-	233
Karkuk	-	1,265	-	1,265
Diyala	556	669	136,244	137,244
Anbar	664	-	-	664
Baghdad	-	3,310	-	3,310
babylon	1,821	-	-	1,821
Karbala	237		-	237
Wassit	100	10,462	-	10,562
Salah al-Din	140	-	-	140
Najaf	658	-	-	658
Qadissiya	820	-	-	820
Muthanna	-		-	-
Thi-Qar	-		-	-
Missan	250		-	250
Basra	-	-	-	-
Total	15,716	39,933	2,327,192	2,382,841

Source: MoA/Directorate of Forests and combating desertification (2018)

The natural forests area in Iraq is 2,327,192 donum while the artificial forests area is 55,649 donum. The forest area in Iraq covered (2,382,841 donum) that constitute 1.4 % of the land area KRG forests constitute 93% of total forst area in Iraq.

The security situation resulted from (military operations and conflict against ISIS) and the economic conditions in the country hindered collecting data to evaluate the loss of forests during the period (2014-2018).

The current and previous pressures experienced by the forest areas were identified by MoA as follows:

- 1. Infrastructures and agriculture projects on forests areas.
- 2. Destructive logging practices and unsustainable fuelwood.
- 3. Increased fire incidence and intensity.
- 4. Forests damage due to military operations (in Ninewa and Salahldin Governorates).
- 5. Poor forest management and protection associated with lack of financial resources.

Measures should be taken to protect (natural and artificial) forests:

- Activate the current law enforcement about tree expolitation, agriculture areas and stop overgrazing.
- Ensure forests are protected by managing the use of pesticides.
- Raising awareness of farmers and local communities on the benefits of forests to humans (e.g ecosystem sevices), the environment (e.g CO2 reduction), and economy (e.g ecotorisum and job creation).
- Reduce all kinds of pollution on land and air including sand storms.
- Ensure enough water quantities for irrigation of artificial forest land.
- Address climate change and apply mitigation and adaptation solutions.

#### For the implementation measure, please indicate to which national target or targets it contributes

NBT 7: By the end of 2016, major pressures on forest ecosystems have been identified and studied.

#### Assessment of the effectiveness of the implementation measure taken in achieving desired outcomes:

Measure taken has been partially effective

# Please explain the reason of selection and where possible indicate the tools or methodology used for the assessment of effectiveness above

- Comparison of previous years during the period 2014-2018 was not available (from direct measurement on the ground) because of the security and economic situation in the country.
- Lack of assessment of forest loss and major stresses that caused the loss by the year 2018 due to lack of financial allocations.

### Other relevant information

#### Forests rehabilation in Sulaymaniyah governorate

MoAWR in KRG with the support of GIZ and a German company achieved 24 small projects within a period of four months starting from Oct 2016, to rehabilitate the natural and artificial forests in Sulaymaniyah that was vulnerable to fire risk. The projects covered the natural and artificial forest, work completed included repairing and cleaning trees, weed removing and pruning 304,545 trees, building fire preventing stones walls (900-meter-long) of 1m in height to protect the land from external use by shepherds and others, and decrease the risk of eroding the mountain into the forest. In addition theestablishment of nurseries to collect, protect and maintain trees including those received from other governorates. These projects create jobs for local communities.

#### (Enabiling) Project for land cover development

In 10 Governorates (Baghdad, Wassit, Anbar, Diwaniya, Thi Qar, Salah Al Din, Ninawa, Maysan, Babil and Basra), MoA started a planting campign in April 2019 in a project for two years funded by Iraqi Bank with one billion IQ(840 million US\$) in an intiative called "Enabiling" aims to plant 200,000 saplings of different species (e.g. Eucalyptus, Casuarina, Cupressus, Dodonaea, Nerium oleander, Olive oil). This initiative will be accompanied by training courses, meetings and media campign within agriculture departments in the governorates targeted at farmers and the agriculture employees.

#### Case study (article)

#### Fires and armed conflict take toll on Kurdish flora, faun

Fazel Hawramy July 5, 2018

SULAIMANIYAH, Kurdistan Region of Iraq — Hawraman Sajadi nearly lost his life a year ago trying to help fire-fighters during a forest fire in the Bafri Miri Mountains, in Iraq's Halabja region, bordering Iran.

When fire broke out on that hot summer day last July, Sajadi and two friends had set out on foot to take food and water to the two dozen firefighters battling the fire. They were unfamiliar with the terrain. As they walked along, one of them spotted a sand-coloured anti-personnel mine. Terrified, the group then noticed several more mines around them.

"We could see the fire raging in the distance, but we were trapped in a minefield," Sajadi said. "We walked carefully along the dirt road, trying to avoid the land mines and hoped for the best." There are 3,440 minefields across the Iraqi Kurdistan region, remnants of the Iran-Iraq War (1980-1988), according to the Iraqi Kurdistan Mine Action Agency.

The group survived and even managed to deliver the food and water to the firefighters. By the time the fire was extinguished, hundreds if not thousands of trees had been destroyed, Sajadi estimated. "The [forestation and environment] police have no equipment for the mountains and use shrubs or branches of trees to put out the fires," Sajadi, an environmentalist and wildlife activist in Halabja, told Al-Monitor. The firefighters lack personal gear, transport vehicles to get to the top of mountains, helicopters, hoses and adequate manpower.

"It is not only trees that burn," said Sajadi, who has devoted the last 10 years of his life to trying to protect forests and wildlife. "A destroyed forest means snakes, grasshoppers, wild behives, turtles and birds, including partridges, have been burned alive." The World Wildlife Fund reported in 2014 that in the last 40 years", the world has lost half of its wildlife.

Wildfires are common in Iraqi Kurdistan, a scenic region where many Iraqis seek refuge from the summer heat. Several fires broke out across the Kurdistan mountains in June, burning acres of land and forests and wreaking havoc on animals. The region has considerable rainfall in spring, but the mountains, covered with lush vegetation and trees, are susceptible to accidental or deliberately set fires in the hot and dusty summers.

Forest fires have become a global issue. The Guardian cited data from Global Forest Watch asserting that the world lost more than one football pitch of forest every second in 2017. The destruction, some of it caused by wildfires, "poses a grave threat to tackling both climate change and the massive global decline in wildlife," the report said.

#### Relevant websites, web links and files

https://www.al-monitor.com/pulse/originals/2018/07/kurdish-forests-under-threat-of-wildfires.html

#### Obstacles and scientific and technical needs related to the measure taken:

#### **Obstacles:**

- 1. Lack of environmental awareness about the importance of forest biological diversity among large segments of society.
- 2. Database on forests areas, forest loss and threats are not easily evaluated because of the restrictions on visiting some parts of the country due to the security conditions.

#### Scientific needs:

- 1. Research on the impact of climate change on forest degradation and loss of biological diversity, environmental, economic and social impacts of forest loss.
- 2. Research needed on land use management and how this relates to carbon storage and climate change.

#### Technical needs:

- 1. Building technical and institutional capacities in forest conservation, protection and development.
- 2. Develop an integrated country-level program for the development of forests.
- 3. Conduct comparative studies and update available statistical data to diagnose forest loss.
- 4. Creating an action plan to address existing pressures and threats to forest areas.
- 5. Comparative studies of existing data with old statistics available data to diagnose forest loss.

#### Financial needs:

- 1. Financial support to implement inventory and capacity building in analysis and determine gaps.
- 2. Provide support for forest status assessment based on modern systems such as GIS.

# NBSAP A.4.e: By 2017 a national monitoring programme is established for identification of the types of pollutants, the sources and diffusion paths

# Describe a measure taken to contribute to the implementation of your country's national biodiversity strategy and action plan

The MoHEnv works in cooperation with the relevant authorities to protect and improve the environment, which suffers from the effects of pollution through preparation of programs to control pollutants in all governorates of Iraq. This includes programs to monitor activities that cause pollution, which in turn impact on natural ecosystems.

#### Water quality monitoring program for water resources

Based on the Environment Protection and Improvement Law No.27 of 2009, and based on the guidelines of the water resources conservation No. 25 of 1967 and the guidelines of conservation of water resources No. 2 of 2001, the concerned authorities in the MoHEnv are monitoring the quality of water resources based on the monitoring program for the two rivers (Tigris and Euphrates ) and their tributaries from their entrance in the Iraqi boarders downstream to the Gulf. Samples (collected twice per month) are taken for each station to be analyzed, and concentrations of the following are measured: PH, Total Hardness, NO3, PO4, Total dissolved Salt, CL, SO4, Na. etc.. The levels recorded are benchmarked against national standards that allow for the investigation into the causes of pollution and propose appropriate mitigation solutions. MoWR also records measurements of some water specifications through several hydrological stations which work automatically by connecting with satellite systems.



Fig. 2-33. Distribution of 102 water monitoring stations in Iraq

Iraqi water suffers from low quality due to several problems mentioned earlier (see Sec I /NBT 10), such as high salinity concentrations and total dissolved solid (TDS) levels caused by upstream sources in Turkey and Syria.

In the study of salinity in Shatt al-Arab and the possible treatments which can be achieved by the Water Resources Department in MoHEnv, the salinity was recorded at high levels (i.e. substantial declines in

water quantity) in the Tigris and Euphrates rivers because of a neighboring country's policy of building dams and diversion of the transboundary Karun river route into Iranian territory. This change in the Shatt al-Arab River has impacted negatively on the agricultural land and the environment, especially in many districts of Basra governorate.

Figure 2-34 shows the total dissolved solids (TDS) increase closer to the Gulf and which has increased from 2011 to 2018 in the SH4 station (30366mg/l to 51860) with an increasing rate of 40%.

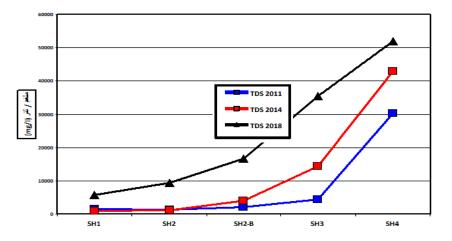


Fig 2-34. Total dissolved solids concentration in Shatt Al Arab (years 2011-2014-2018)Recorded from five different stations (stations are presented in order of distance to the Gulf with SH1 being furthest from the Gulf)

Other research on Shatt al-Arab water salinity, "Environmental Impacts of Salt Tide In Shatt Al-Arab-Basra/Iraq"

(www.researchgate.net/publication/292152354\_Environmental\_Impacts\_of\_Salt\_Tide\_in\_Shatt\_Al-

<u>Arab-Basra Iraq</u>) confirmed that the change in hydrological characteristics of the Shatt al-Arab has exacerbated the problem of tidal salt to the upper river in the province of Basra and increasing concentrations of total salts TDS. This pattern negatively affected biodiversity in the region by increasing the abundance of marine organisms in the internal waters of the Shatt al-Arab.

Salinization is a common problem for agriculture in dryland environments and it has greatly affected land productivity and even caused cropland abandonment in Central and Southern Iraq (*Wu et al. 2014*). Salinity is one of the most serious degradation processes in central and southern Iraq. It is reported that approximately 60% of the cultivated land has been seriously affected by salinity, and 20–30% has been abandoned in the past 4000 years (*Buringh, 1960; FAO, 2011*) due to irrational land management (e.g. over irrigation and poor drainage) and other natural factors (e.g., flooding, drought, and impermeability of the underlying formation). More than 70 % of the irrigated agriculture lands in the central and southern Iraq have been abandoned in recent years and caused yield declines between 30 to 60 % as a result, mainly of salt accumulation by the salinization process. FAO (1980) indicated that soil salinity increased by about 2-5 dSm<sup>-1(6)</sup> every year in most of the sedimentary plain. The total area affected by salinity is more than 3.75 million hectares annually. Salinity is a dynamic phenomenon as can be changed with time. Figure 2-35 shows the dramatic change of soil salinity with the Mesopotamia plain between 2000 and 2010.

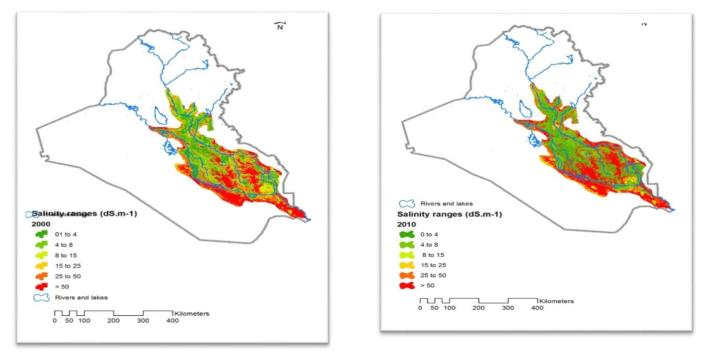


Figure 2-35 Spatial distribution of salinity levels across the Mesopotamia plain 2000 and 2010.

Excess nitrogen and phosphorus are a major cause of loss of biodiversity and degradation of ecosystem functioning, especially in wetland, coastal and dryland areas. Excessive nutrients from sewage and agricultural runoff (e.g. from nitrogen-based fertilizers, animal manure) can also cause dead zones, with severe losses of biodiversity and impairment of ecosystem services. Phosphates are present in fertilizers and can enter the water from agricultural runoff, industrial waste, detergents and sewage discharge.

Monitoring stations along Iraqi Rivers (Main Rivers /Tigris and Euphrates) and small rivers (Diyala, Al Gharaf, and Shatt Al Arab) indicates that Phosphates concentrations are higher than the permissible level (0.4mg/l) in all rivers excluding Al Gharaf, while the Nitrates are within permissible levels. The monitoring stations that recorded the highest levels are those located in south Baghdad especially where Diyala river joins the Tigris river south of Baghdad. Other stations along Shatt Al Arab indicate high concentrations of PO4 in Basra Governorate south of Iraq refer to Table 2-11.

<sup>&</sup>lt;sup>(6)</sup> dSm<sup>-1</sup> is the electronic conductivity is a measure of certain salts in the soil, has direct relationship with growth of different crops

Year	Pollutant	Actual Cons Mg/l	Tigris	Euphrates	Diyala	Gharaf	Shat Al arab
2017	PO4	Min	0.205	0.197	0.744	0.107	0.51
		Max	0.611**	0.589**	2.359*	0.268	0.686**
2016	PO4	Min	0.226	0.36	0.1	0.117	0.268
		Max	0.546*	0.76**	1.98*	0.274	0.486**
2015	PO4	Min	0.13	0.340	0.22	0.13	0.346
		Max	0.44	0.88**	1.96*	0.25	0.486**
2014	PO4	Min	0.08	0.06	0.13	0.1	0.03
		Max	0.34	0.33	1.99*	0.3	0.315

Table 2-11 indicate levels of NO3 and PO4 in mg/l from monitoring stations along five Iraqi rivers (2014-2017).

\*South Baghdad Governorate

\*\*Monitoring locations along Shat Al Arab south of Iraq

The marshlands are also covered by the monitoring program with 10 monitoring stations (three or four from each marsh) were taken monthly. Records on the quality of marshland water indicates a general increase of total suspended solids and total hardness due to low water levels in some seasons.

Over usage of pesticide and fertilizers due to agricultural productivity is considered one of the threats leading to the land and water pollution. Table 2-12 below indicates the usage of pesticide and fertilizer in Iraqi governorates from agriculture.

year	Insecticides		Fungicides		Jungle pesticide	;	Diseas Pestici		Non- insecti	cides	total	
	Liter	Kg	Liter	Kg	Liter	kg	Liter	kg	Liter	kg	Liter	kg
2014	382,400	99,751	2,692	8,786	6,895	134	nil	nil	nil	nil	391,987	108,671
2015	135,297	2,367	1,275	83,478	82,161	0.0	nil	nil	nil	nil	218,733	85,845
2016	79,896.5	400	10,297.1	51,518.3	84,498	0.0	nil	nil	nil	nil	227,432.5	111,045.6

Source: Environmental and development priority indicators in Iraq Environmental Statistics /2017

Table 2-13. Total of all kinds of fertilizers in all Iraqi Governorates (excluding KRG).

	Quantities of Fertilizer in Ton
2014	221,460
2015	155,908
2016	281,399
2017	479,944

source: Ministry of agriculture

#### 2) Monitoring system for the protection of the marine environment

The total area of Iraq's regional water in the Arab Gulf is 900 km<sup>2</sup> of coastal water and has high levels of pollution (e.g. from nitrogen) which attracts fish, especially during the mating season. It is also the passageway for migrating fish from the Gulf into Iraqi waters entering Shatt al-Arab, Khor al-Zubair and

the marshlands where natural food is abundant. The deterioration of the coastal environment and seawater in Iraq can be attributed to a number of reasons: (i) Arab Gulf water is polluted by oil, which is due to oil supply, loading, unloading, transport and shipping as well as naval mines; (ii) discharge of ballast water from oil tankers and commercial ships into the Gulf contributes to transferring alien species to the area (*Source: NESAP 2013-2017*).

### Satellite monitoring by the Regional Organization for Protection of Marine Environment (ROPME)

Iraq is a member of ROPME and monitors pollution in its marine zone, which extends across the Gulf. This includes an area for the export of crude oil by ship, to monitor the status of marine pollution with oil stains. In addition to water pollution, there are also coordinated activities with the Centre for Mutual Assistance for Maritime Emergency (MEMAC) to facilitate cooperation among countries located on the Arab Gulf in order to combat pollution by oil and other harmful substances in cases of marine emergencies.

**Oil Spill Response Plan (OSRP)** for the Crude Export Facility, is a project that designed a national Oil Spill Contingency Plan. It aims to define the response strategy, procedure and protective operations to ensure the effects of potential oil spill incidents in the northern Gulf area of Iraq are dealt with in the most appropriate way to minimize environmental damage. Wildlife protection in the areas affected by oil spill event is part of the oil spill response operations and it is included in the planning for response operations.

### Monitoring program for air quality.

Environmental air pollution monitoring is the responsibility of environmental institutions in Iraq. Numbers of monitoring stations are distributed across governorates, air samples are taken to calculate the concentration of solid particles, dust, gaseous pollutants including, carbon oxides, nitrogen dioxide, sulfur dioxide and some other pollutants such as volatile organic compounds, hydrocarbons and some heavy metals. The air quality control system in Iraq is still new with limited operating requirements.

In addition to the more complex and sensitive recording stations described in the paragraph above there are also 53 stations across Iraq (2-6 per each governorate) which are simpler, fixed to the roof of buildings which record ambient air quality.

The available readings of SO2 and NO2 concentrations from stations in Baghdad city are presented below in Tables 2-14 a and b. Both SO2 and NO2 are generated from fuel combustion in Baghdad City. The highest concentrations were recorded in South Baghdad as the result of the existence of Oil refineries and the electricity power generation plant near to the monitoring station. Other locations are in commercial and residential areas with dense traffic, in populated residential areas.

Table 2-14a. The annual highest concentrations of **SO2** in numbers from seven air monitoring stations in Baghdad City (in *ppm*).

Year	SO2 Iraqi Standard	North 1	Centre	South 1	East	South 2	North 2	South West
2016	0.02	0.034	0.04	0.773	0.503	0.013	0.112	0.192
2017	0.02	0.041	0.034			0.097	0.047	0.033

	Year	No2 Iraqi Standard	North 1	Centre	South 1	East	South 2	North 2	South West
ſ	2016	0.02	0.03	0.29	1.297	0.057	0.079	0.023	0.030
	2017	0.02	0.04	0.021	1.049		0.056	0.144	

Table 2-14 b. The annual high Concentration of NO2 in numbers of air monitoring stations in Baghdad City in (ppm).

(Source: Environmental status 2016,2017)

#### Pollution assessment in KBA Report 2017

The KBA project that was carried out in cooperation with a program to identify threats to Iraq's habitats, including identifying sources of pollution at each location (KBA report 2017 – chapter 7). Pollution is one of the threats categorized using the Pressure-State-Response (PSR) Model used by the KBA team to assess the threats within 82 KBA sites (see KBA report 2017 – Methodology on p:37).

The KBA program has always informally documented threats at survey sites, but in the KBA work reported in 2017 teams attempted a more formal assessment, based on eight (out of 11) threat types defined by the IUCN (2014c). The threat categories, each represented with a symbol, are shown in Table 2-10 above. Three threat categories could not be assessed due to lack of information: each threat type was evaluated based on its timing, scope and severity to develop an integrated "Threat Status Score". This score allowed for the rating of the individual threat as one out of four color-coded levels (refer to Figure 2.36). The full methodology was adapted from one outlined in a BirdLife International (2006) report on Monitoring Important Bird Areas. Sites in Iraq often face several threats of varying scope and severity, maps provide an overview of those areas of the country with the highest threat levels based on eight (out of 11). IUCN defined threat classifications that could be evaluated in the survey. These maps provide merely a rough indication of where more in-depth assessments on pressures to biodiversity and other environmental services should be concentrated (KBA report 2017 - Methodology – p:37).

The main pollution threats to sites that the team tried to assess, were municipal and industrial waste and garbage and to some extent agricultural pollutants and noise pollution. Military waste, air, light and thermal pollution threats were difficult for the team to evaluate but are likely significant problems at many sites as well.

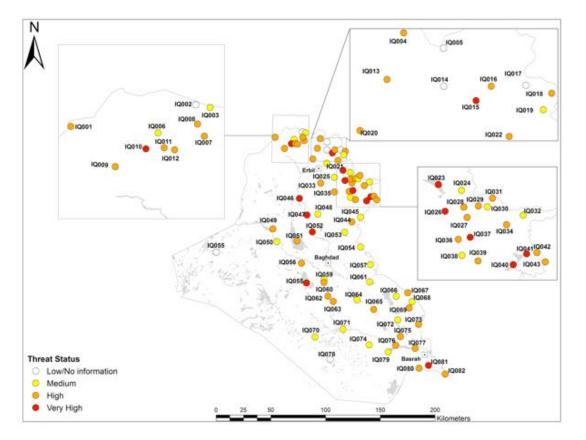


Figure 2-36. Pollution threats as measured during the survey of 82 sites by the Key Biodiversity Area work (KBA report in 2017).

Table 2-15 provides the scoring at each site and each threat based on Timing (Tm), Scope (Sc) and Severity (Sv). Each of these was scored on a scale from 0 to 3 and added together to obtain an Impact Score (see Methodology). The higher the impact score, the higher the threat level.

Impact Score (0 to 9) = Tm Score + Sc Score + Sv Score

Where: Tm = Timing of threat (0 to 3) Sc = Scope of threat (0 to 3) Sv = Severity of threat (0 to 3)

Table 2-15 Scoring of threats used in the Key Biodiversity Area work across site 1 in Iraq (KBA report 2017).

Site #	1. Agriculture			2. Residential & comm. develop.			3. Energy Production & mining			4. Trans. & service corridors			5. Over- exploitation, persecution & control			6. Human intrusions & disturbance			7. Natural systems mod.			8. Pollution		
#	Tm	Sc	Sv	Tm	Sc	Sv	Tm	Sc	Sv	Tm	Sc	Sv	Tm	Sc	Sv	Tm	Sc	Sv	Tm	Sc	Sv	Tm	Sc	Sv
1	3	1	1	3	1	1	3	2	3	3	2	3	3	2	1	3	2	2	3	2	3	3	1	2

The KBA report mentioned pollution as one of the main threats in 13 out of the 82 sites that were surveyed. For example, Razzaza lake suffered from pollution caused by a drainage canal that collects sewage and agricultural wastewater from the adjacent areas and is currently one of the only water input sources for Razzaza; so, the pollution was scored as 3 in the Scoping section of threats.

There are clearly a wide range of drivers likely to impact on water and air quality and therefore the wider environment, for example climate change, rainfall shortage, unsustainable soil management, indiscriminate use of fertilizers and pesticides, and the disposal of hazardous land contaminants (such as the remnants of the oil extractive industry and war residues from chemicals and mines). However, there is no nation-wide periodic monitoring program (only individual monitoring programs such as was carried out as part of the KBA report (2017) and no analysis of the impacts of pollutants on biological diversity.

# For the implementation measure, please indicate to which national or Aichi Biodiversity Target(s)it contributes.

NBT 10: By the end of 2016, a national monitoring programme is established for identification of the main sources and diffusion paths of chemical and physical pollutants in the natural ecosystems and the effects of pollution on natural ecosystems.

### Assessment of the effectiveness of the implementation measure taken in achieving desired outcomes:

Measure taken has been partially effective

# Please explain the reason of selection and where possible indicate the tools or methodology used for the assessment of effectiveness above

Although there are monitoring stations for pollutants, their sources and methods of diffusion to the environment (and the impacts on the natural ecosystem) have not yet been considered.

### Relevant websites, web links and files.

NESAP (2013-2017).pdf Oil Spill Response Plan (OSRP) .pdf <u>www.moen.org/</u>6NR/strategies and plans

Status of Environment reports on 2014,2015,2016,2017 in pdf Report on salinity in Shatt Al Arab (in Arabic).pdf <u>www.moen.org</u>/6NR/ studies and reports

KBA https://www.amazon.com/Key-Biodiversity-Areas-Iraq-Nature/dp/0988651467

#### Other relevant information

Case study 1

### Determination of heavy trace metals in tissues of three fish species and two gull species from Derbendikhan Lake, Kurdistan region of Iraq

Heavy trace metals such as arsenic, cobalt, chromium, nickel, cadmium, mercury, selenium and lead, in addition to some micronutrients such as manganese, copper, iron and zinc were analyzed in water, sediment, and tissues of three edible fishes (*Capoeta trutta, Arabibarbus grypus, Cyprinus carpio*) and two gull species (*Chroicocephalus genei* and *Larus michahellis*) from Derbendikhan Lake in Sulaymaniyah governorate, Kurdistan.

The content of heavy metals in the fish species differed depending on the season, feeding status and sediment quality, which in turn biomagnified in gull tissues. The indices of bioaccumulation factors from water and sediment (BAFw and BAFs), bioconcentration factor (BCF), biogeochemical index (I-geo) and pollution load index (PLI) between concentrations of selected heavy metals in fish tissues, bird organs, sediments and water indicated that there is direct accumulation of metals from the water and sediment to the fish and then to the higher trophic levels (birds). Seasonal variations of heavy metal levels in water and sediment samples indicated high levels during the Spring; however, fish tissues indicated elevated concentrations during the dry season. Sediment results for heavy metals were higher than in water and in the tissues of gull and fish species.

The current study found various metals were present in the fish tissues at levels which exceeded those permitted by WHO/FAO particularly for lead, mercury and zinc. Therefore, the fish from these areas are generally unsafe for human consumption.

Sources of pollution for Derbendikhan Lake include untreated domestic wastes from populations in Sulaymaniyah, from where wastes are discharged to Derbendikhan Lake through Tanjarow River and from populations residing around the Lake and the waste dump site. This is mainly because of the presence of limited infrastructure for the treatment of waste in Sulaymaniyah.

https://www.researchgate.net/publication/329894267 Determination of Heavy Trace Metals in Tissues of Three Fish S pecies\_and\_Two\_Gull\_Species\_from\_Derbendikhan\_Lake\_Kurdistan\_Region\_of\_Iraq

For further details see (<u>https://youtu.be/2GlxxZZVbcs</u>) which shows the waste dump site near Tanjarow river

#### Obstacles and scientific and technical needs related to the measure taken,

#### **Obstacles:**

- 1. The security situation in some areas of the country restricted the implementation of monitoring programs.
- 2. Limited research of pollution impacts on natural ecosystems.
- 3. Lack of experience of pollution assessment and the impact on natural ecosystems.
- 4. Limited time framework given for implementing this action.

#### Scientific needs:

More research and capacity building on the impact of pollutants recorded in Iraq on natural ecosystems.

#### **Technical needs:**

- 1. Undertake environmental impact assessments on natural ecosystems on an annual basis.
- 2. Capacity building (training courses) on the integrated management of natural ecosystem including diffusion of the pollutants and the suitable measures to tackle pollution.
- 3. Capacity building on the assessment of the effectiveness of the current monitoring programs and design of advanced comprehensive program include all kind of pollutants, the sources and their diffusion pathways.
- 4. Training in the use of GIS systems to get more accurate (temporally and spatially) information about pollution.
- 5. Strenthen and equip the Environmental Laboratory requirements in terms of measurement equipment, sampling tools, testing materials with a high level of accuracy to ensure quality control and accurate diagnosis of pollution.

#### Financial needs:

Financial resources are needed from the international community [e.g. from the Global Environmental Facility (GEF)] to support the action to address the needs mentioned above.

NBSAPA.4.f: By 2016 assessments at the regional level are carried out about the state of ecosystem services with reference to their provisioning, regulating and cultural functions and their importance for urban and rural people. By 2018 management options are developed nationally in order to use them sustainably. By 2020 the regional assessments and the management options are summarized, published and spread.

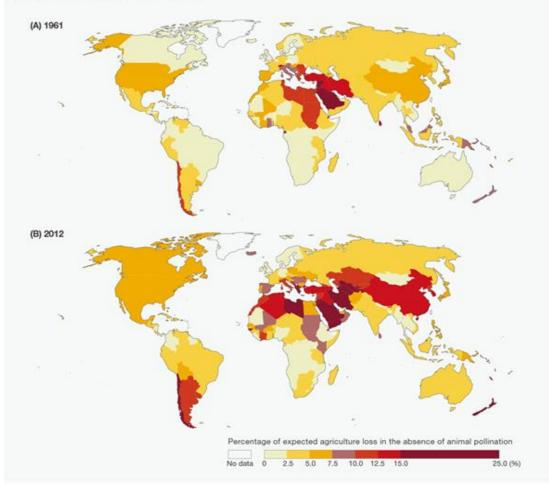
### Describe a measure taken to contribute to the implementation of your country's national biodiversity strategy and action plan

The functions of ecosystem services (provisioning, regulating, supporting and cultural) were referenced in the Table shown in NBSAP (Action A.2.g), but overall the status of ecosystem services and details and their importance to rural and urban populations has not been assessed.

There is some evidence, however, of the importance of some services in Iraq and management to support Ecosystem Services and these are presented below:

#### **Pollination services**

The estimated value (in economic terms) of pollinators in Iraq was assessed by the IPBES pollinator assessment. The second largest crop (by land area) in Iraq are dates (16% of the land area used for agriculture was devoted to this crop in 2016 – FAO agricultural statistics – refer also to Figure 2-37) and the fifth largest are apples (2% of the land area in Iraq). Both crops rely on insect pollination (the latter completely and the former partially). In total the IPBES assessment estimated that between 12.5-15% of total agricultural yields in Iraq would be lost without natural pollinators (refer to Figure 2-37 below). There is thus an urgent need to catalogue which natural pollinators are responsible for crop pollination and to ensure their populations are both close to areas in which they are needed (pollinators travel relatively small distances to neighboring areas to forage and so suitable habitat needs to be available close to crops that need pollination and the population levels of the species need to be of sufficiently widespread and abundant to perform their function.



Norld map showing agriculture dependence on pollinators (i.e., the percentage of expected agriculture production volume loss in the absence of animal pollination (categories depicted in the coloured bar) in 1961 and 2012, based on FAO dataset (FAOSTAT 2013) and ollowing the methodology of Aizen *et al.* (2009).<sup>13</sup>

Figure 2-37 Importance of pollination services in Iraq and beyond (from IPBES global assessment of pollinators).

Note that in Iraq in 2012, an estimated 12.5-15% of agricultural yields would be lost without animal pollinators. Globally the pollinators (in Iraq) are estimated to be more valuable than average (by land area) based on this figure.

Each year, MoP, issued GIS maps, showing the distribution of quantities of agricultural and productive

crops according to the producing governorates such as the dates production map shown below

Dates is considered one of the **strategic food crops** in Iraq.

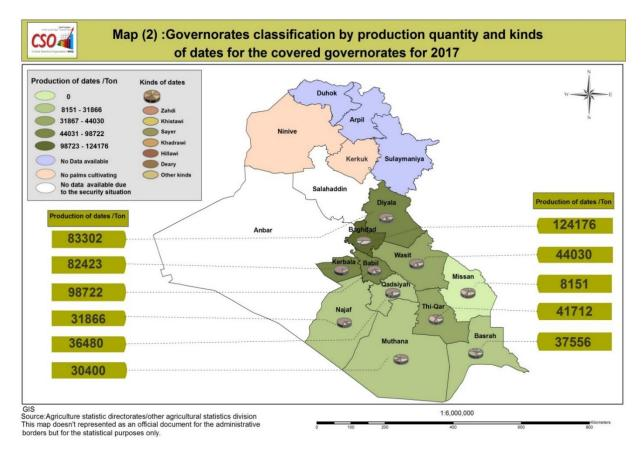
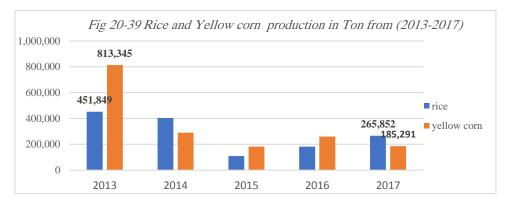


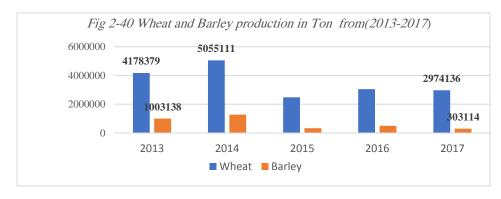
Figure 2-38 Classification of governorates by quantity of dates and their varieties for the governorates covered for the year 2017.

The Ministry of Agriculture has adopted the strategic plan which has set its priorities on producing mainly wheat and barley that account for one-third of national cereal production, but also rice, yellow corn and dates, cotton, vegetables, fruits, legumes and alfalfa. Livestock production has been an important pillar of Iraq's agriculture sector, representing one-third of the total value of agricultural production. Cattle, goats and sheep are the main livestock in Iraq, supplying meat, wool and milk.

#### (http://www.fao.org/3/ca1511en/CA1511EN.pdf)

the figures below mentioned the decrease of the production of four products after 2014 because of the impact of conflicts in the cultivation areas





(Source: Ministry of agriculture/Agricultural statistics)

For Fishery Production (Refer to Sec IV, Aichi Target 6, Fig 4-1)

#### **Ecosystem services in Marshland**

Table2-16 The main ecosystem services provided by the marshland.

Provisioning services-the goods of products obtained from Marshland ecosystem		
Food	crops	Paddy rice, great millet, dates, vegetables and fruits
	livestock	Asian water buffalo, cattle, sheep, water buffalo milk and dairy
		products
	Capture fisheries	Shrimps, yellowfin sea bream, kishni
	Aquaculture	Cyprinids, grass carb, shellfish
	Wild food	Wild boar, water fowl, (coot, teal)desert monitor
Fresh water		Fresh water for drinking, cleaning, cooling and transportation
		(canoeing and boating)
Fiber and fuel	Fiber	Reed for housing and mats, date palm wood
	Fuels	Reeds, crude oil, cattle dung
Bio chemical		Potential use of marsh flora extract, native herbs for pharmaceutical
		and pest control
Genetic materials		Resistance and breeding of native plants and animal species
Regulating services-the benefit obtained from the marshland ecosystem's control and natural process		
Climate regulation		Moderation of the national rainfall patterns and control
		desertification and dust storm
Water regulation	Hydrological flows	Storage and retention of water flowing from Euphrates-Tigris
		system upstream and tidal flow downstream; permeably clay and
		silt facilities recharge of the recent alluvium aquifer
Erosion regulation		Reeds, grass and estuarine vegetation retain soil and sediments
Natural hazard		Marsh areas naturally absorb seasonal floods and Tidal surges,
regulation		moderation of drought at local scale
Pollination		Habitat for bees and birds, the key pollinators of economically
		important crops
Cultural services-the nonmaterial benefits that Iraqis obtain from Marshland ecosystem		
Ethical value		Customs, oral traditions, knowledge and rituals attached to the use
		of the land and rivers, tangible and intangible cultural heritage; an
		area of global importance for world civilization and religious

#### Sixth National Report to Convention on Biological Diversity

Table 2-16 refers to the ecosystem which provides several key services for the Marshland areas, and for the wider Iraqi community in general. These include the provision of food, clean water and climate change control. The daily life of the Marshland communities is organically connected to the roles played by marshes on both natural and cultural levels, therefore maintaining a balanced approach towards the development of the area requires a strong recognition for such services and benefits.

Reference: Managing change in the Marshlands: Iraq's Critical Challenge, United Nation white paper report for then United nations Integrated water Task Force for Iraq. UN,2011

### A proposal for sustainable management options of the Marshlands in Iraq has been prepared. This includes the following:

A- Supporting the agricultural and economic development in the Iraqi marshes to encourage the marsh dwellers to achieve self-sufficiency from the vegetative and protein food items such as (Aquaponics) which is likely to reduce the need for local marsh dwellers to leave their homes by providing good job opportunities through the use of Aquaponics.

B- Ensuring the sustainable use (not depleting) of key resources including Common Reed, Phragmites, silt, plants and over-hunting of animals. The materials produced will no longer be freely available, but the largest share will be under the government control and the supervision of specialized economic and industrial staff.

C- In some countries, traditional medicine remains an integral part of the formal health system and exists on an equal level with modern medicine. Traditional medicine has an important role in health care in Iraq especially in rural and desert areas and practiced by what is called Attar (Herbalist). Refer to this research

#### $https://www.academiascholarlyjournal.org/ijaham/publications/aug14/Nedhal\_A\_Al\_Douri.pdf$

D- Encouraging the marshland dwellers to limit the levels of overhunting of native fish and migratory birds by supporting the area financially by implementing the following project proposals:

First: aquaculture (Aquaponics).

Second: production of the fish of Mesopotamian catfish Silurus Triostegus.

Third: the breeding of worms for the production of fish, especially earthworms and micro worms.

### For the implementation measure, please indicate to which national or Aichi Biodiversity Target(s) it contributes.

NBT 16: By the end of 2016, a national assessment is published of the state of provisioning, regulating and cultural services supplied by natural ecosystems and their importance for rural and urban people and on management options to be developed for the sustainable supply of ecosystem services.

#### Assessment of the effectiveness of the implementation measure taken in achieving desired outcomes:

 $\boxtimes$  Measure taken has been partially effective.

### Please explain the reason of selection and where possible indicate the tools or methodology used for the assessment of effectiveness above

Up to date, there is no assessment have been done for the ecosystem services status and the deadline was passed, but there were some management options developed (see above).

#### **Other relevant information**

#### Case Study

#### Evaluation of the Ecosystem Services of the Central Marsh in Southern Iraq

Ecosystems provide humans with services that include benefits from food, fresh water, climate regulation, and socio-economic assets. The Mesopotamian marshlands are among the largest wetlands in the Middle East and they provide various benefits both in terms of ecosystems and its services. However, ecosystem services of the Marshlands are consistently undervalued in the national economic analysis and decision making. This study is a novel attempt to present the Central Marshes, the first National Park in Iraq, as the first model for ecosystem services valuation in Iraq. The Toolkit for Ecosystem Services Site-Based Assessment (TESSA) was adopted for the determination of biophysical and economic values of such services at the site level. Data on the trading of fish, harvested plants, water buffalo milk, and fodder were collected by conducting six months of monitoring of local economic activities. the ecosystem services were valued of the surveyed area within the CM (40,000 ha) to have a total value of 860,078.23 USD during the sixmonth survey period in 2014

This estimated total value had contributions of 86,637.25 USD from harvested plants,551,334.80 USD from trading fish, 167, 303.70 USD from trading water buffalo milk, and 54,804.00 USD from trading fodder.

The results provided greater understanding of the ecosystem services contributed by the Central Marshes and has highlighted the crucial role of nature in supporting sustainable well-being for humans living in the area. In addition, the results can be used to support local policy on establishment management plans of the National park, and to estimate lost and damage that could result from impact of climate change on that area.

Nadheer A. Fazaa<sup>1&2</sup>, Jonathon C. Dunn<sup>2</sup>, Mark J. Whittingham<sup>2</sup> "Evaluation of the Ecosystem Services of the Central Marsh in Southern Iraq <u>https://www.iasj.net/iasj?func=article&aId=153109</u>

Information and monitoring of key ecosystem services is needed. Examples are shown below including water security (Fig 2-41) and Carbon Storage (Fig 2-42).

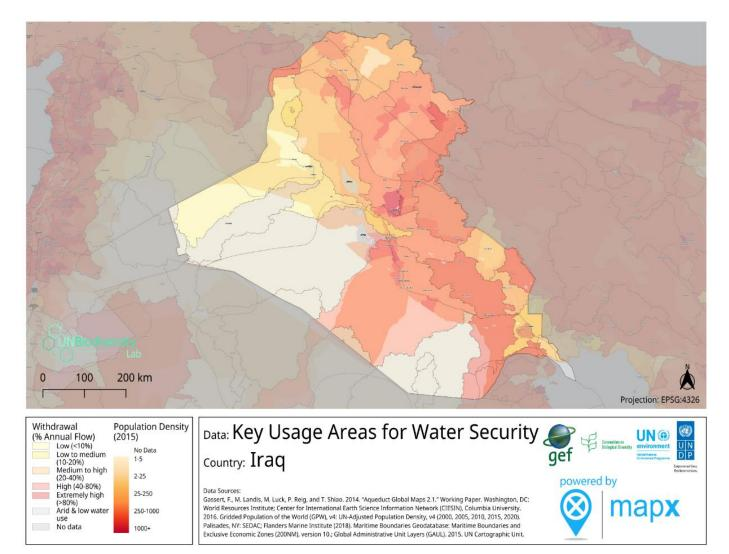


Figure 2-41 Water security is a combination of demand (from proximity to human population density) and supply (water resources).

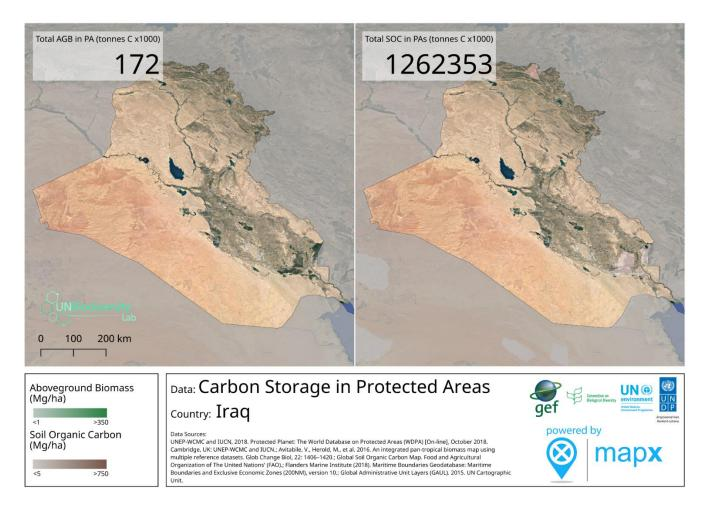


Figure 2-42 Carbon storage in protected areas in Iraq. One of the key ecosystem services that need to be considered in land management strategies.

#### Obstacles and scientific and technical needs related to the measure taken,

#### **Obstacles:**

- 1. Limited awareness and understanding by decision makers about ecosystem services and their economic, social and ecological benefits.
- 2. Lack of comprehensive surveys of all services and their uses by rural and civil communities throughout Iraq, especially in areas subject to critical security measures.
- 3. Lack of assessment of the financial values provided by ecosystems to rural and urban people.
- 4. Lack of availability of studies and research in the field of ecosystem services and management.

#### Scientific Needs:

- 1. Training on the methods of calculation of financial values and assessments of the status of ecosystem services.
- 2. Studies on the kinds of ecosystem services needed for women, indigenous and local communities and the poor and vulnerable.
- 3. Studies of key ecosystem services and how best to manage land to take different areas into account, in particular, carbon storage, water (both quantity and quality), pollination and cultural values.

#### **Technical Needs:**

- 1. Capacity building in ecosystem management and development areas of utilizing their service
- 2. Need to build capacity for technical skills and professional expertise to:
  - Updating of the natural, semi-natural and modified ecosystem services categories and
  - Identification of all threats to natural ecosystems and their services
- 3. Awareness to encourage the role of women in benefiting from the services provided by natural ecosystems in Iraq.

NBSAP A.4.g: By 2018 fill data gaps about identification, extent, condition and protection status of the natural, semi-natural and human modified habitats by collecting the missing information and store these data in a GIS database. By the end of 2020 to deliver and share the complete GIS database containing the information on the natural, semi-natural and human modified habitats.

### Describe a measure taken to contribute to the implementation of your country's national biodiversity strategy and action plan

MoHEnv has created a format to collect the missing information about the natural, semi-natural and human modified habitats (refer to Annex 3). The efforts are continuing to fill the missing information and store them in a database in MoHEn. The complete GIS database is expected to be completed by the end of 2020.

#### For the implementation measure, please indicate to which national target or targets it contributes

**NBT 5:** By the end of 2020, produce a GIS database of the extent, condition (i.e. healthy or degraded) and protection status of the natural (not altered by human intervention), semi-natural and human modified habitats of Iraq has been developed.

#### Assessment of the effectiveness of the implementation measure taken in achieving desired outcomes:

 $\boxtimes$  Measure taken has been partially effective.

#### The reason of selection:

- MoHEnv survey format was produced to collect additional information to add to the GIS database. This adds to the information gathered by the KBA assessment report to fill gaps related to natural, semi-natural, and modified habitats and their conservation.
- The above work depends on the availability of financial and security conditions necessary to complete the survey.
- The in-country experience of GIS use is limited and there is an urgent need for training in this area.

#### Relevant websites, web links and files

KBA https://www.amazon.com/Key-Biodiversity-Areas-Iraq-Nature/dp/0988651467 -

#### Other relevant information

#### Case Study on using GIS in Land degradation evaluation

### Environmental degradation assessment in arid areas: a case study from Basra Province, southern Iraq.

Evaluation of recent land degradation affecting Basra Province, Iraq, (https://link.springer.com/article/10.1007/s12665-013-2290-6) used four indicators of environmental degradation severity (vegetation cover, extent of drifting sand, urbanization rate, and population pressure) to identify five prominent environmental degradation processes: desertification, secondary salinization, urbanization, vegetation degradation, and loss of wetlands. This analysis was carried out using '3S' technologies [remote sensing, geographic information system (GIS), and global position system], with the layers extracted and manipulated from available topographic, climatic, and soil maps, as well as satellite image (thematic mapping in 1990 and enhanced thematic mapping in 2003) and field survey data analyses. Rates of conversion were calculated, and distribution patterns were mapped with the aid of a GIS software system (ARC GIS) and statistical software (SPSS). The results are presented in Figure 2-43 and revealed that land use changes have affected the wider environment and accelerated land degradation, with severe damage located in southwestern Basra Province representing 28.1 % of the total area. Areas of high to moderate degradation characterize the rest of the south, representing 52.7 % of the total area; while the north of the study region is characterized by very low and low degradation levels accounting for 8.5 and 10.7 %, respectively.

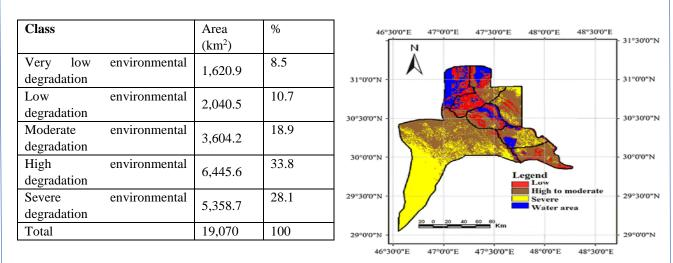


Table 2-17 Categories of environmental degradation and the proportion of the study region to each category

#### Figure 2-43 Environmental degradation assessment in Basra

The case study above shows how spatial mapping and analysis can be used to understand past changes in land use and environmental quality. Such an approach can be expanded to predict future land use changes and thus help with informed future decision making. The aim of Target 5 is to produce just such a GIS system that can be used as a decision support tool.

https://link.springer.com/article/10.1007/s12665-013-2290-6

#### Obstacles and scientific and technical needs related to the measure taken,

#### **Obstacles:**

- 1. Coordination between stakeholders including research institutions and civil society organizations on information exchange is an obstacle.
- 2. Governorates that are under high-security conditions (e.g. Mosul, Anbar) cannot be covered by surveys.
- 3. Limited technical expertise in spatial mapping.

#### **Technical needs:**

- 1. Training in the use of spatial mapping software (e.g. GIS) and decision making across different metrics (e.g. multi-criterion decision making).
- 2. Training on field survey methods (for biodiversity and threat recording).

#### Financial needs:

- 1. Financial resources needed to support the above mainly for staff training and field work survey requirements such as survey equipment/computing hardware and software.
- 2. More resources needed to designate and measure the effectiveness of protected areas.

# NBSAP A.4.h: By 2018 the existing list of invasive species of Iraq (published in the 5NR) is reviewed and updated. By 2020 research is completed and published to ascertain the status of each species, the impact and invasion pathways of the 30 most dangerous/problematic (known or assumed) alien species of the list.

### Describe a measure taken to contribute to the implementation of your country's national biodiversity strategy and action plan

The list of invasive alien species published in the fifth national biodiversity report is updated based on the recent published literature, some species are added, and others deleted (refer to the updated list below which consist of 119 species) in Annex 4.

Invasive and alien plants in Iraq includes:

#### **A- Plants**

- 1. *Capsella bursa-pastoris* –the distribution of this species mentioned in Flora of Iraq Vol. 4 part 2. Page. 972
- 2. Lolium temulentum- the distribution of this species mentioned in Flora of Iraq Vol. 9. page. 98
- 3. Imperata cylindrical the distribution of this species mentioned in Flora of Iraq Vol. 9. page 534
- 4. *Emex spinosa* the distribution of this species mentioned in Flora of Iraq Vol. 5 part 1. page 430
- 5. *Cyperus rotundus* the distribution of this species mentioned in Flora of Iraq Vol. 8. page 430

(The historical information for the above Flora of Iraq is mentioned in a separate document refer to the link

invasive alien plants in Iraq.pdf <a href="http://www.moen.org/6NR/Reports">www.moen.org/6NR/Reports</a> and studies

#### **B-** Reptile.

Brahminy blind snake *Ramphotyphlops braminus* deleted from the list according to Ali Al-Barazengy (Pers. comm.) Dec 2018. The synonym *typhlops braminus* was mentioned by (Corkill, 1932), he considered the only specimen recorded from Basra that may have come from India by importation, but (Afrasiab and Ali, 1996) collected specimens from Baghdad believed that Corkill's suggestion was inadequate since it is unreasonable to assume that such a small blind sluggish and burrower snake could extend its range about 600 km (from Basra to Baghdad) within 50 years. Also, the distribution range in the Middle East especially in United Arab Emirates (UAE), Kuwait and Iran (The Reptile Database) which may mean it should not be treated as an Alien species.

#### References:

Afrasiab, S. and Ali, H. A. Notes on scolecophidians (Blind snakes) reptilian- serpents, of Iraq. Bull. Iraq nat. Hist. Mus. Vol.8. No.4, pp:3-39. 1996. Cited by Habeeb and Pouyani, 2016. Geographical distribution of the snakes of Iraq. Mesop. environ. j. 2016, Vol.2, No.3: 67-77.

Corkill, N. L. Snakes and snake bite in Iraq. Baillière, Tindall and Cox., London. 1932.

The Reptile Database: Retrieved from <u>http://reptile-database.reptarium.cz//</u> on Dec. 2018

Townsend, C. C., and Guest, E. (1980). flora of Iraq. V. 4(2) Bignoniaceae to Resedaceae. ministry of agriculture and agrarian reform, Baghdad.

Townsend, C. C., and Guest, E. Al-Rawi, A. (1968). flora of Iraq. V. 9. Gramineae. ministry of agriculture and agrarian reform, Baghdad

Townsend, C. C., Guest, E. (1985). Flora of Iraq. V. 8. Monocotyledons excluding Gramineae. Ministry of Agriculture and AgrarianReform, Baghdad

*Ghazanfar, S. A., Edmondson, J. R., Mohammed Zain Al-Abdeen Mohammed Raoof, M. Z. M. (2013) Flora of Iraq. V 5*<sup>(1)</sup>: *Elatinaceae to Sphenocleaceae. Ministry of Agriculture and AgrarianReform, Baghdad* 

#### For the implementation measure, please indicate to which national target or targets it contributes

NBT 19: By the end of 2020 the list of invasive species of Iraq and their impacts and invasion pathways have been published

#### Assessment of the effectiveness of the implementation measure taken in achieving desired outcomes:

Measure taken has been partially effective

### Please explain the reason of selection and where possible indicate the tools or methodology used for the assessment of effectiveness above

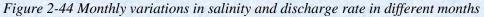
Measure taken has been partially effective due to:

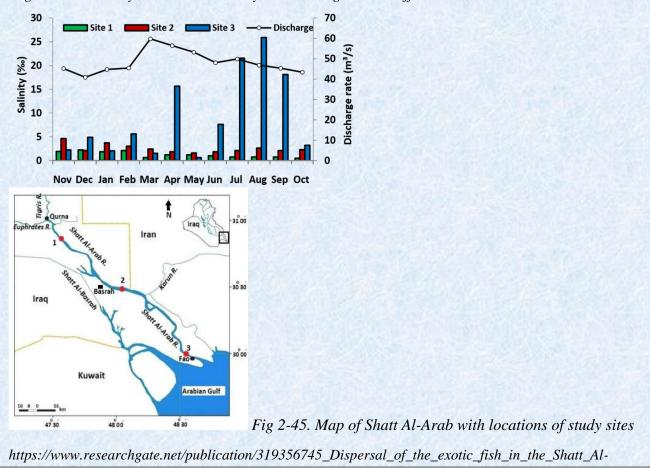
Published research was insufficient to ascertain the second part of the action (invasive status, the impact and invasion pathways of most of the invasive species).

#### Other relevant information,

#### Dispersal of the exotic fish in the Shatt Al-Arab River, Iraq

The dispersion of exotic fish species in the Shatt Al-Arab River, Iraq were described. Fish were sampled monthly from three sites using different fishing gear from November 2015 to October 2016. Variation amongst sites in water temperature were not statistically significant, but salinity showed a spatial gradient along the length of the river. The overall values of salinity in the three sites were 1.2, 2.5 and 9.1‰, respectively. Twelve exotic species were collected from the upper site, 11 species from the middle sites and four species from the lower site belonged to four families, namely *Cyprinidae, Cichlidae, Poeciliidae and Heteropneutidae*. The general trend was a decrease of exotic fish abundance from upper site to lower site. The most abundant exotic species in the river were *C. auratus*, comprising 13.2% of the total catch, *O. aureus* (12.6%) and *C. zillii* (8.2%). The diversity index of exotic species in the river ranged from 1.07 to 1.55 and the richness index from 1.07 to 1.16, whereas the evenness index varied from 0.49 to 0.71. The study revealed that the fish assemblage of the Shatt Al-Arab River was clearly shifted in the percent of exotic and marine species and the dominancy species compared with the previous status as a result of the decline in rate of discharge of freshwater during recent years.





#### Obstacles and scientific and technical needs related to the measure taken,

#### **Obstacles:**

Governorates with high-security conditions (e.g. Mosul, Anbar) could not be covered by surveys.

#### Needs:

- 1. The need for a national monitoring program to control invasive alien species.
- 2. There is a need for more academic research and field surveys on invasive species, including their impact and distribution across Iraq.
- 3. Training on the field survey methods for the investigation of alien species in Iraq.
- 4. Technical assistance to develop programs for identification of invasion pathways for taking appropriate measures of ecosystems control.
- 5. Better understanding from the lessons learnt by other countries in order to improve the above actions (1-4 above).

#### Financial needs:

Financial resources to support the above.

## NBSAP A.5.a: By the end of 2016 at least one training workshop on PAs management has been completed and other two workshops are planned. Workshops held are outlined below.

Describe a measure taken to contribute to the implementation of your country's national biodiversity strategy and action plan

**Workshop 1. A workshop entitled "Concepts of Nature Reserves in Iraq**" was held at the College of Science for Women / University of Baghdad on Monday and Tuesday, 12-13/10/2015. This workshop focused on the importance of protected areas as well as the risks to biodiversity in Iraq. Information about other countries who have established protected areas to preserve their natural environments and who have built up capacity of qualified people to work in and for nature reserves and who understand recent international scientific concepts was also considered. The workshop was able to mobilize participation of women and was attended by a group of university professors and representatives from the MoHEnv, MoHEST and a representative of the Prime Minister's Office, including participation by a proportion of women.

http://csw.uobaghdad.edu.iq/?p=602

#### Workshop 2 - Workshop on Protected Areas in Iraq

A workshop on protected areas in Iraq was held on 21 Dec 2016 in the Directorate of Environment in Baghdad. The purpose was to train and build the capacity of the staff of the Directorates of Environment in the provinces, in addition to representatives from related ministries. The workshop included lectures on the role of management of protected areas in the conservation of plant and animal species, especially endangered species and sites declared in the World Heritage List. The importance of increasing the awareness of marsh communities and how to raise the cultural level and preserve the natural resources in these areas. The workshop also recommended the need to describe the benefits of protected areas to local governments and provincial councils and emphasized the need to provide financial and logistical support for natural sites to be protected.

### Workshop 3 - Peace Park Creation for the Conservation of Leopards and Wildlife of QaraDagh and Darbandikhan area

On 22 December 2016, a workshop was organized by NI (NGO), Kurdistan Botanical Foundation and the Persian Wildlife Heritage Foundation (PWHF) entitled 'Peace Park Creation for the conservation of Leopards and Wildlife of QaraDagh and Darbandikhan area'. This workshop was a part of the Project of Conservation of the Persian Leopard. The aim of the workshop was to explain the purpose and specific objectives of the Project.

#### For the implementation measure, please indicate to which national target or targets it contributes

Nbt 13: By the end of 2014, at least three training workshops on protected areas management have been conducted.

#### Assessment of the effectiveness of the implementation measure taken in achieving desired outcomes:

 $\boxtimes$  Measure taken has been effective

### Please explain the selection and where possible indicate the tools or methodology used for the assessment of effectiveness above

The three training workshops (all carried out within the specified time period) served to develop skills and expertise in the management of protected areas through coordination with the scientific universities and with civil society organizations and KRG/EPIB.

#### Relevant websites, web links and files

http://csw.uobaghdad.edu.iq/?p=602

#### http://kurdistanbotanical.org/content/peace-park-creation-conservation-leopards-and-wildlife-qaradagh-and-darbandikhanarea

Workshop 2 on Protected Areas in Iraq.pdf <u>www.moen/6NR/studies and reports</u>

#### Other relevant information,

Case Study

#### International Collaboration for the Conservation of the Persian leopard

Experts from the Persian Wildlife Heritage Foundation visited Iraqi Kurdistan for the period December 14-22, 2016 to discuss the protection of the Persian Leopard and its habitats outside Iran. The visit included discussion, advice and study of ways to design a common protected boundary between the two countries (Peace Park). Field visits were conducted in Qara Dagh, Huraman and Halabja areas for general familiarization and to identify habitat, set boundaries and familiarize with local communities.

On the last day of the visit, a one-day workshop was organized on the establishment of the Peace Shield for the Protection of Tigers and Wildlife in Kara Dagh and the Darbandakhan area, with the participation of government agencies including environment officials, local police and other officials working in Sulaymaniyah Governorate. Experience was also presented on the establishment of government reserves, non-governmental reserves and private sector reserves in Iran and the presentation of IUCN classifications and standards in the area of protected areas. The visit was organized as part of the joint cooperation between Nature Iraq and the Kurdistan Botanical Institution.

#### Relevant websites, web links and files

http://persianwildlife.org/en/international-collaboration-for-leopard-conservation/

#### Obstacles and scientific and technical needs related to the measure taken,

#### **Obstacles:**

Limited experience by concerned Iraqi officials and stakeholders about protected areas management.

#### Scientific needs:

Need to utilize national and international expertise to enhance capacity building on the management of protected areas and successful management of endangered species.

#### **Technical needs:**

Supporting civil society organizations in conducting training workshops and awareness campaigns.

#### Financial needs:

Financial allocation is required to conduct training programs for the relevant officials, staffs, stakeholders as well as mobilising campaigns for local communities on Protected Area management and endangered wildlife.

## NBSAP A.5.b: By 2016, at least one training has been organize for the Governorate employees to raise their awareness about the importance of traditional knowledge and bio-diversity conservation.

### Describe a measure taken to contribute to the implementation of your country's national biodiversity strategy and action plan

- 1. A number of activities were held as part of NI project in 2015 called "Jensen Project Helping to Protect the Natural and Cultural Heritage of the Mesopotamian Marshes: Empowering Iraq's First National Park":
  - a. Training workshop about producing and marketing handicraft goods was undertaken. The training was an introduction to the types and techniques of the handicrafts as well as their internal and external marketing outlets and how to handle those goods according to the customer type. The training targeted local stakeholders, LCGs, community leaders and governmental decision-makers (local and ministerial).
  - b. An unprecedented study in Iraq to evaluate traditional handicrafts market of the National Park area was conducted. Solutions were suggested to handle the problems, training groups for local producers was conducted, and opening communication channels between producers and retailers was developed to provide opportunities for marketing of local goods especially those produced in the National Park.
  - c. Groups of men and women involved in handicraft production (e.g. carpets, rugs, weaving, cold ceramics and souvenirs) has been developed to help uplift the living standards of the locals in the National Park area, to reduce the pressures on the marsh natural resources and to revive almost dying handicrafts in the area.
  - d. A group of qualified trainers from the governmental center for vocational training, located in the Central Marshes, has been developed and the training was admitted to the center's training curriculum of making carpets, rugs and cold ceramics. The center targets the local youth to help them with their living (earning potential) to reduce the pressures on the marsh natural resources.

http://www.natureiraq.org/uploads/5/2/9/9/52997379/ni\_activities\_report\_for\_2015-english\_\_\_final\_\_.pdf

2. The Mesopotamian Marshlands were selected by MoHEnv and nominated as a World Heritage site in 2016; this was based on a social component to encourage TK use by the local communities. A national team was established in 2018 from related governmental institutions including academia, based on a UNESCO project (The southern marshes are the sanctuary of biodiversity and the preserved landscape of the Mesopotamian cities), a number of meetings and presentations were organized on TK, a booklet was also issued (refer to NBSAP A.1.h).

#### For the implementation measure, please indicate to which national target or targets it contributes

NBT 22: By the end of 2020, a survey of indigenous and local communities' traditional knowledge, use and practices relevant for the conservation and sustainable use of biodiversity is published.

#### Assessment of the effectiveness of the implementation measure taken in achieving desired outcomes:

Measure taken has been effective

### Please explain the selection and where possible indicate the tools or methodology used for the assessment of effectiveness above

The measures are considered a good step as TK concept is still new, more effort needed to cover other regions in Iraq.

#### Obstacles and scientific and technical needs related to the measure taken,

#### **Obstacles:**

- 1. TK is considered a relatively new concept and was not integrated into the related ministries' strategies and action plans.
- 2. Cooperation between all related stackholders is an obstacle.
- 3. Security condition in different parts in Iraq to reach local communities is a major challenge.

#### Scientific needs:

More research needed on knowledge management.

#### **Technical needs:**

- 1. Technical assistance to design a program involving all relevant governmental institutions, NGOs, media and local communities to develop strategies and action plans for preparation of comprehensive database on Traditional Knowledge in Iraq.
- 2. Support to achieve awareness activities (e.g. campaigns, trainings) with adequate awareness tools.
- 3. Lessons learnt and successful practices from other countries.

Financial support to achieve the above needs.

NBSAP A.5.d :By 2020 a set of trainings are organized targeting the academics, researchers, field teams, local organizations of volunteer or conservation groups, technical employees from governmental bodies, focusing in particular on the following: - Ecosystem services and human well-being - Invasive alien species - Protected areas management - Habitat loss - Assessment methodologies for field work and data collection - Analysis techniques and trend estimations - Building indicators - Environmental standards Sustainable development

Describe a measure taken to contribute to the implementation of your country's national biodiversity strategy and action plan

refer to the measures in NBSAP A.1.b

NBSAP A.5.c: By 2020 a set of inter-ministerial conferences addressing crucial biodiversity issues are organized, refering in particular to:

- Ecosystem services and human well-being
- Invasive alien species
- Protected areas management
- Habitat loss
- Pollution

Sustainable development

NBSAP A.5.e: By 2020 a set of inter-ministerial trainings are carried out about the international guidelines and policies concerning the environment, their relevance and implementation in the Iraqi context.

Describe a measure taken to contribute to the implementation of your country's national biodiversity strategy and action plan

No measures taken

Assessment of the effectiveness of the implementation measure taken in achieving desired outcomes:

🛛 unknown

Please explain the selection and where possible indicate the tools or methodology used for the assessment of effectiveness above

Such high-level events need to be organized when the circumstances of Iraq are stable. Attempts to do so, should conditions allow, will be undertaken within the deadline.

### Section III. Assessment of progress towards each national target

NBT 1: By 2020, 25% of urban and rural people have awareness of the status of biodiversity, its benefits for people, the pressures that affect it, and the actions they can take for its conservation and sustainable use.

Category of progress towards the implementation of the selected target:

Progress towards target but at an insufficient rate

#### Date the assessment was done:

June 2018.

#### Indicators used in this assessment

The indicator: 25% of urban and rural people are aware of the status of biodiversity.

#### Level of confidence of the above assessment

Based on comprehensive evidence

#### Please provide an explanation for the level of confidence indicated above.

There is limited action taken to reach this target caused, in part, by the critical security conditions. MoHEnv established awareness groups in each governorate in Iraq (linked to Action A.1.c), the group consists of multi sectors from related governmental departments (agriculture, water resources, education), media and NGOs. The roles and responsibility of these groups were identified, but the actions taken to raise awareness of the community in urban and rural areas are limited due to limited financial resources to organize awareness campaigns (with tools such as posters and other publications) and to the security conditions in many parts of Iraq. So, the target rate of 25% is very challenging under these circumstances.

#### Adequacy of monitoring information to support assessment

No monitoring system in place

NBT 2: By 2020, 50% of policy makers and planners have awareness of the status of biodiversity, its benefits for people, the pressures that affect it, and the actions they can take for its conservation and sustainable use.

Category of progress towards the implementation of the selected target:

 $\square$  Progress towards target but at an insufficient rate

#### Date the assessment was done:

June 2018.





#### Indicators used in this assessment

Percentage of policy makers and planners with awareness of the status of biodiversity.

#### Level of confidence of the above assessment

Based on comprehensive evidence

#### Please provide an explanation for the level of confidence indicated above.

This assessment is based on comprehensive evidence on what has been achieved through workshops organized by related ministries which targeted a small number of policy makers. More efforts are needed to engage other decision makers and planners in institutions responsible for the development of national plans. The focus needs to be on raising awareness on biodiversity, the benefits derived from nature and the actions needed to conserve it.

#### Adequacy of monitoring information to support assessment

 $\boxtimes$  No monitoring system in place

### NBT 3: By the end of 2015, a national survey of tools used for public awareness of biodiversity is completed.

#### Category of progress towards the implementation of the selected target:

Progress towards target but at an insufficient

#### Date the assessment was done:

June 2018.

#### Indicators used in this assessment

- National survey of tools used for public awareness of biodiversity is completed.
- Numbers of films, documentaries, publications, educational programs, guidance materials and trainings.

#### Level of confidence of the above assessment

 $\boxtimes$  Based on comprehensive evidence

#### Please provide an explanation for the level of confidence indicated above.

There is no specific survey completed by 2016, however an inventory of existing awareness tools that the ministries and civil society organizations developed is needed. These tools are used as part of their efforts to achieve their biodiversity and environment awareness programs. These actions are to help achieve action A.1.a. related to this target; this requires a comprehensive review to be carried out about the existing tools that are currently available and used in Iraq.

#### Adequacy of monitoring information to support assessment



 $\boxtimes$  No monitoring system in place

NBT 4: By 2020 the use of tools (films, publications, educational programmes, guidance materials, and training) for raising awareness of biodiversity is improved with locally defined, area based and targeted awareness programs (e.g. governorate level)

**Category of progress towards the implementation of the selected target:** 

Progress towards target but at an insufficient rate

#### Date the assessment was done:

June 2018

#### Indicators used in this assessment

- Locally defined, area based, and targeted awareness programs developed.
- The use of and number of films, documentaries, publications, educational programs, guidance materials and trainings are increased.

#### Level of confidence of the above assessment

 $\boxtimes$  Based on partial evidence

#### Please provide an explanation for the level of confidence indicated above.

The awareness tools mentioned in action (NBSAP A.1.a) were developed and distributed to different targeted groups through different means in different locations. For example, the Ministry of Health and Environment developed and distributed awareness publications in governorates through its directorates and departments that work locally based on the Ministry's awareness programs and other sources such as Nature Iraq (NGO) (mostly working in the Marshlands) and at regional level in the KRG. The co-ordination between these different organisations and geographically separated agents is weak and needs to operate at a more strategic level.



NBT 5: By the end of 2020, a GIS database of the extent, condition (i.e. healthy or degraded) and protection status of the natural (not altered by human intervention), semi-natural and human modified habitats of Iraq has been developed.

Category of progress towards the implementation of the selected target:

 $\boxtimes$  On track to achieve target.

#### Date the assessment was done:

June 2018.

#### Summary of evidence used

- 1. Two percent of the land area of Iraq is currently protected with 23 areas listed in the World Protected Area database (protected planet.net) but only 5 of these have been formally designated.
- 2. A large number of new sites have been identified through the results of survey work published in a Key Biodiversity Areas of Iraq report published in 2017. It describes the spatial location and site details for 82 priority sites for conservation and which are in need of formal protection in national law. So far 5.1% of the KBA areas identified have been formally protected.
- 3. The Ministry of Health and Environment has designed a form to collect missing information about the natural, semi-natural and human modified habitats. Work is on-going through the directorates of the environment to gather more information on biodiversity and associated drivers/environment through the biodiversity survey form.

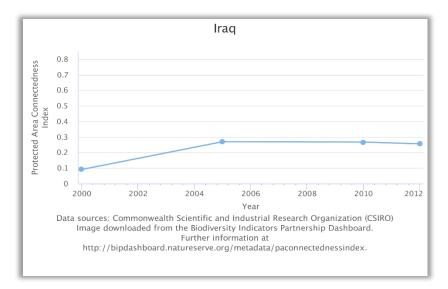
#### Indicators used in this assessment

- 1. Change in number, land area covered and number of managament plans of protected areas using (<u>https://www.protectedplanet.net/</u>) and Biodiversity Indicators Partnership data for Iraq (<u>http://bipdashboard.natureserve.org/</u>).
- 2. Rate of loss of natural habitats, including forests, is identified and spatially mapped. (e.g. forest change cover from satellite data (http://earthenginepartners.appspot.com/science-2013-global-forest).
- 3. Mapping of threats 3 (which has begun with the KBA report in 2017).
- 4. Species distribution maps (for the 1388 species assessed on the IUCN Red List of Threatened Species are available to download (from https://www.iucnredlist.org/about/background-history downloaded on 23/05/2019) and these maps will be overlaid on the GIS database and this will include the (83) threatened species (those listed as critically endangered, endangered and vulnerable).
- 5. The protected area connectedness index data for Iraq.

Figure 3-1 below shows an indicator that assesses an important element of Aichi Target 11, i.e. the extent to which terrestrial protected areas form "well-connected systems of protected areas ... integrated into the wider landscape". This assessment is performed using a fine-scaled grid covering the entire terrestrial surface of the planet. Each protected grid-cell is scored in terms of how well connected it is to other



protected cells, and to cells containing primary vegetation (habitat) in the surrounding non-protected landscape. The score obtained for each protected cell ranges between 0 and 1. PARC-connectedness for any given spatial reporting unit is then derived by summing these scores across all protected cells within the unit and dividing this sum by the number of protected cells, thereby expressing overall connectedness as a proportion (also ranging between 0 and 1).



*Figure 3-1 Protected area connectedness index data for Iraq. From 2000 to 2012 the index increased at a n annual rate of 9%.* 

#### Protected Area Representativeness Index scores for Iraq

Figure 3-2 below, show this index assesses an important element of Aichi Target 11 - i.e. the extent to which terrestrial protected areas are "ecologically representative". This assessment is performed at a much finer ecological and spatial resolution than that typically employed in other assessments of protected-area representativeness. The PARC-representativeness indicator is therefore intended to complement existing indicators of ecological representativeness such as Protected Area Coverage of Ecoregions.

PARC-representativeness is generated using a fine-scaled grid covering the entire terrestrial surface of the planet. For each cell in this grid an estimate is derived of the proportional protection of all cells that are ecologically similar to this cell of interest. Ecological similarity between cells is predicted as a function of abiotic environmental surfaces (describing climate, terrain, and soils), scaled using generalised dissimilarity modelling to reflect observed patterns of spatial turnover in species composition, based on best-available occurrence records for plants, vertebrates and invertebrates globally. PARC-representativeness for any given spatial reporting unit is then derived as a weighted geometric mean of the scores obtained for all cells within that unit, with the contribution of each cell weighted according to its ecological uniqueness.

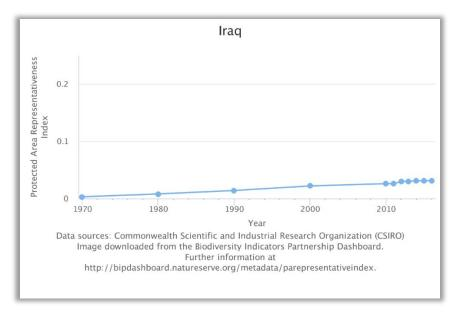


Figure 3-2 Protected area representativeness index scores for Iraq. Representativeness Index for Iraq was 0.031 in 2016. During 2000-2016, the index changed at an annual rate of 2.24%.

#### Level of confidence of the above assessment

Based on comprehensive evidence

#### Please provide an explanation for the level of confidence indicated above.

- The survey data on biodiversity and the threats to it was published in Key Biodiversity Areas of Iraq report, it published spatial and site details for 82 areas prioritized for biodiversity conservation.
- MoHEnv has designed a form to collect additional information (as supplement that collected by the KBA report of 2017) about the natural, semi-natural and human modified habitats. Work is ongoing through the directorates of the environment to gather more information on biodiversity and associated drivers/environment through the biodiversity survey form.
- Globally available data has been used to indicate the changing status of protected areas in Iraq.

#### Adequacy of monitoring information to support assessment

 $\boxtimes$  Monitoring related to this target is adequate

#### Please describe the monitoring system for the target if one exists

Quarterly monitoring reports on the Ministry's survey outcomes.

NBT 6: By the end of 2020, the reasons for loss and degradation (i.e. the species that used to be present in that habitat are not there anymore, and the services that the people expected or used are reduced or absent) of each of the natural (not altered by human intervention), semi-natural and human modified habitats of Iraq have been identified to inform conservation actions

Category of progress towards the implementation of the selected target:

 $\boxtimes$  On track to achieve target

Date the assessment was done:

June 2018.

#### Summary of evidence used

Evidence in assessing this target:

- Most of data requested by this target are published in the KBA document entitled "Key Biodiversity Areas in Iraq: Priority Sites for Conservation & Protection (2017)".
- A biodiversity survey form was compiled by all environmental directories in Iraq. The purpose of the form was to record information from site surveys, including updating information on KBA sites, about the state of natural habitats and the degree of threat and pressure thereof. The assessment of the causes of loss of another habitat (semi-natural and modified by human) has not been achieved.

#### Indicators used in this assessment

- 1. Eighty-two Key Biodiversity Areas have been identified through survey work (document published in 2017) and the threats to these sites have been identified and mapped.
- 2. The threats to 648 species occurring in Iraq on the IUCN Red List of Threatened Species have been assessed.
- 3. The three commonest (identified) major categories of threat come from "Pollution", "Biological Resource Use" (specifically Harvesting on a small scale of aquatic resources) and from "Human and Commercial Development" (refer to Fig1-1).

#### Level of confidence of the above assessment

Based on comprehensive evidence

#### Please provide an explanation for the level of confidence indicated above.

Threats in 82 KBA sites have been identified during extensive survey work and published in the KBA report (2017). On-going (three monthly) monitoring of these sites (and additional sites) has begun in some regions (see above) but more funds are required to support the training on monitoring.



#### Adequacy of monitoring information to support assessment

Monitoring related to this target is adequate

#### Please describe the monitoring system for the target if one exists

Periodic (three monthly) monitoring reports are underway in some regions but more funding required to support the training in other regions.

### NBT 7: By the end of 2016, major pressures on forest ecosystems have been identified and studied.

#### Category of progress towards the implementation of the selected target:

Progress towards target but at an insufficient rate



#### Date the assessment was done:

June 2018.

#### Summary of evidence used

There are limited assessments of pressures and threats on the forest ecosystem and the target has not been achieved within the deadline (2016). However, subsequent work has noted threats to forests in Iraq refer to the measures taken to the action (A.4.d) related to this target.

#### Indicators used in this assessment

- Change in land use (deforestation rate).
- Current threats (in KBA document 2017) to the forest ecosystem are identified.

#### Please describe any other tools or means used for assessing progress

#### Level of confidence of the above assessment

Based on comprehensive evidence

#### Please provide an explanation for the level of confidence indicated above.

- Surveyors were unable to identify and study pressures on forest ecosystems due to the deteriorating security situation in the governorates of Nineveh, Salah al-Din and Kirkuk to meet the target deadline.
- Limited technical resources to use forests remote monitoring.

#### Adequacy of monitoring information to support assessment

 $\boxtimes$  Monitoring related to this target is partial.

#### Please describe the monitoring system for the target if one exists

- Field visits and environmental assessment reports.
- Monitoring reports for updating the database as the situation evolves, type of data (area, type of forest, number and type of planted trees, security situation, actions taken).

NBT 8: By the end of 2020 legislation has been enacted to address major pressures on forest ecosystems and their local species and to promote their sustainable management, restoration and conservation.

Category of progress towards the implementation of the selected target:

 $\boxtimes$  On track to achieve target

#### Date the assessment was done:

June 2018.

#### Summary of evidence used

The existence of legislation in place to protect forests and identify the main pressures on the forest ecosystem and how to control them.

#### Indicators used in this assessment

- Number of active legislation on forest protection.
- Main pressures on forest ecosystems.

#### Level of confidence of the above assessment

 $\boxtimes$  Based on comprehensive evidence

#### Please provide an explanation for the level of confidence indicated above.

Availability of legislation addressing pressures on forests.

#### Adequacy of monitoring information to support assessment

 $\boxtimes$  Monitoring related to this target is adequate

#### Please describe the monitoring system for the target if one exists

Monitoring by the relevant authorities (e.g. Ministry of Agriculture in the Federal Government, Ministry of Agriculture and Water Resources in the Kurdistan Region) in evaluating the legislation through



exchanging views and issuing of official letters.

#### NBT 9: By the end of 2020, 1,000 square km of desertified land has been restored

Category of progress towards the implementation of the selected target:

 $\bigcirc$  On track to achieve target

#### Date the assessment was done:

June 2018.

#### Summary of evidence used

The commitment from the Ministry of Environment to achieve the GEF funded project entitled "Sustainable Land Management for Sustainable Livelihoods in the Degraded Areas of Iraq", with support from the implementing agency (FAO).

#### Indicators used in this assessment

- Area of desertified shrubland in km<sup>2</sup> that is restored to agricultural land/grassland.
- Number of piloted projects on dryland/ degraded agricultural lands are rehabilitated.

#### Level of confidence of the above assessment

 $\boxtimes$  Based on partial evidence

#### Please provide an explanation for the level of confidence indicated above.

This target was classified as "based on partial evidence" because the target is wholly linked to a national project funded by one of the international funds for the environment (GEF) and the purpose of reclamation of 1000 Km<sup>2</sup> of the grassland/tree desert which will begin on August 2019. Thus, the implementation project will start soon, but regular follow-up will be used to indicate the percentage of completion and disbursement of the allocated amounts.

#### Adequacy of monitoring information to support assessment

 $\boxtimes$  Monitoring related to this target is adequate

#### Please describe the monitoring system for the target if one exists

In the project financed by the Global Environment Fund (GEF), as well as other projects implemented by UN organizations, monitoring and evaluation is an integral part of the project (Refer to Output 4.2.1in Project PIF). Project monitoring and evaluation systems are established and provided timely information on project's outcomes and outputs progress.



The details of the monitoring will be specified in the project document, which is via quarterly and annual reports, which show the progress of work to implement the project outputs and the agreement between the parties on the tools of the monitoring and control system.

NBT 10: By the end of 2016, a national monitoring programme is established for identification of the main sources and diffusion paths of chemical and physical pollutants in the natural ecosystems and the effects of pollution on natural ecosystems.

Category of progress towards the implementation of the selected target

Progress towards target but at an insufficient rate

#### Date the assessment was done

June 2018.

#### Indicators used in this assessment

- 1. Sources of chemical and physical pollutants which have impacts on biodiversity/ecosystems are identified.
- 2. National Monitoring Programme (for the main sources of chemical and physical pollutants in the natural ecosystems) is established.
- 3. Pollution impacts assessment on biodiversity/ecosystems.
- 4. Reduction in the number of species on the IUCN Red List of Threatened Species that are impacted by pollution (refer to Fig 1-1).

#### Level of confidence of the above assessment.

 $\boxtimes$  Based on comprehensive evidence

#### Please provide an explanation for the level of confidence indicated above.

Although there are some existing monitoring programmes on water and air quality, on the marine environment including oil pollution there is a need to have a more comprehensive monitoring program targeting all biodiversity and ecosystems in Iraq to identify the sources of pollution and their impact on ecosystems. This has not been achieved within the target deadline.

#### Adequacy of monitoring information to support assessment

Monitoring related to this target is partial (e.g. only covering part of the target).



**Page 177** 

## NBT 11: By the end of 2018 environmental standards are issued and enforced for prevention and control of priority pollutants in the natural ecosystems (not altered by human intervention).

Category of progress towards the implementation of the selected target

 $\boxtimes$  Progress towards target but at an insufficient rate

Date the assessment was done

June 2018.

#### Indicators used in this assessment

Numbers of environmental standards for prevention and control of priority pollutants in natural ecosystems (not altered by human intervention) are issued/updated.

#### Level of confidence of the above assessment

 $\boxtimes$  Based on comprehensive evidence

#### Please provide an explanation for the level of confidence indicated above.

Although there are many pieces of legislation for protecting the environment, there is no common agreed standard to control pollutants affecting natural ecosystems (not altered by human intervention).

#### Adequacy of monitoring information to support assessment.

No monitoring system in place.

Target

### NBT 12: By the end of 2014, legislation is issued for the establishment of protected areas in Iraq.

Category of progress towards the implementation of the selected targe

 $\boxtimes$  On track to achieve target

#### Date the assessment was done:

2015 for the assessment of legislation.

#### Indicators used in this assessment

The issuance of legislation for the establishment of protected areas was completed.





#### Level of confidence of the above assessment

 $\boxtimes$  Based on comprehensive evidence

#### Please provide an explanation for the level of confidence indicated above.

The level of confidence is comprehensive as the national legislation for protected areas was approved.

### NBT 13: By the end of 2014, at least three training workshops on protected areas management have been conducted.

#### Category of progress towards the implementation of the selected target:

 $\boxtimes$  On track to achieve target

Date the assessment was done:

2016.

#### Summary of evidence used

Evidence used came from published information of training workshops reports, photos and videos and other supporting documents (refer to Sec II NBSAP A.5.a).

#### Indicators used in this assessment

Three training workshops were successfully held on management of protected areas and biodiversity in coordination with universities and civil society organizations.

#### Level of confidence of the above assessment

Based on comprehensive evidence

#### Please provide an explanation for the level of confidence indicated above.

The level of confidence in the evaluation was high due to the completion of the three workshops within the specified period (with associated documentation and photographic evidence of workshops).

#### Adequacy of monitoring information to support assessment.

 $\boxtimes$  Monitoring related to this target is adequate

#### Please describe the monitoring system for the target if one exists

The workshop completion reports served as a monitoring tool for the achievement of the goal capacity enhancement for protected area management.



NBT 14: By the end of 2016 a study and GIS maps of the most sensitive habitats (i.e. under high level of threats and containing high numbers of globally threatened species) have been developed.

#### Category of progress towards the implementation of the selected target:

 $\boxtimes$  On track to achieve target



#### Date the assessment was done:

The latest assessment of the measures of the target is 2017.

#### Indicators used in this assessment

- 1. The status of biodiversity-rich areas in sites declared as, or proposed to be designated as, protected areas in Iraq was updated.
- 2. The number and type of threats identified in critical biodiversity areas.
- 3. Number of GIS maps for sensitive habitats.

#### Level of confidence of the above assessment

 $\boxtimes$  Based on comprehensive evidence

#### Please provide an explanation for the level of confidence indicated above.

The level of confidence was based on comprehensive evidence as the results of the Biodiversity Areas Report in Iraq prepared by the Ministry of Environment and in collaboration with Nature Iraq organization, published in 2017. The work focused on the 82 key biodiversity areas from north to south Iraq which were selected based on the presence of important conserved species and highest threat levels. GIS maps for each site were designed to provide an overall impression of a site and its surrounding area, provide landscape condition and show the preliminary boundary of a specific site that could be used as a basis for later formal Protected Area designation. These maps are available to combine with other data sets to provide spatial information which can be combined with other data sets to produce a multi-criteria GIS map of Iraq (more information in action Sec II NBSAP (A.4.a).

#### Adequacy of monitoring information to support assessment

 $\boxtimes$  Monitoring related to this target is adequate

#### Please describe the monitoring system for the target if one exists

The KBA project (report published in 2017) has a follow-up monitoring system for each site. Monitoring is provided by the project's monitoring team, which were derived from the information provided by the field survey team.

### NBT 15: By the end of 2020, ten new protected areas have been gazetted and established.

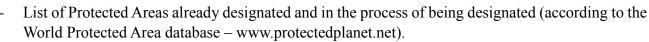
Category of progress towards the implementation of the selected target:

 $\boxtimes$  On track to achieve target.

#### Date the assessment was done:

Nov 2018.

#### Summary of evidence used



- The list of natural reserves proposed by the National Commission for Nature Reserves, which has been submitted to the Council of Ministers for approval and announcement (refer to Sec II NBSAP A.3.a).

#### Indicators used in this assessment

Approval of the proposed 19 protected areas.

#### Level of confidence of the above assessment

Based on comprehensive evidence

#### Please provide an explanation for the level of confidence indicated above.

The assessment was based on comprehensive evidence as 19 protected areas were proposed through a vote of the National Commission for protected areas, Council of Ministers for approval and announcement will take some time.

#### Adequacy of monitoring information to support assessment

 $\boxtimes$  Monitoring related to this target is adequate.

#### Please describe the monitoring system for the target if one exists

Monitoring is a follow-up process which is the responsibility of the National Committee for actions taken for protected areas (such as nomination with the legal authorities and formal ratification).



NBT16: By the end of 2016, a national assessment is published of the state of provisioning, regulating and cultural services supplied by natural ecosystems and their importance for rural and urban people and on management options to be developed for the sustainable supply of ecosystem services.

Category of progress towards the implementation of the selected target

No significant change

#### Date the assessment was done

June 2018.

#### Indicators used in this assessment

- 1. Eco-region services status in Iraq was assessed and published.
- 2. Numbers of management options for the sustainable supply of ecosystem services were developed.
- 3. Percentage of rural people that used and get benefit from ecosystem services.
- 4. Percentage of urban people that used and got benefits from ecosystem services.

#### Level of confidence of the above assessment

Based on comprehensive evidence.

#### Please provide an explanation for the level of confidence indicated above.

By the end of the target implementation date, and there is no assessment of the extent or change in ecological services; only an updated list of the ecosystem services based on published literature.

#### Adequacy of monitoring information to support assessment.

 $\boxtimes$  No monitoring system in place

# NBT 17: By the end of 2018 a national strategy/sub-national strategy are established for the sustainable management of ecosystems to supply important ecosystem services for rural and urban people.

Category of progress towards the implementation of the selected target

 $\boxtimes$  Progress towards target but at an insufficient rate





#### Date the assessment was done

June 2018.

#### **Additional information**

The strategy/sub strategy has not been achieved because of the obstacles mentioned in (Sec II NBSAP A.2.g), but there are procedures and legislation adopted to support the strategy in the future.

#### Indicators used in this assessment

- 1. National strategy/sub-national strategy is established.
- 2. Percentage of rural /urban people supported by ecosystem services taking into consideration women, local communities, the poor and vulnerable.

#### Level of confidence of the above assessment

 $\boxtimes$  Based on comprehensive evidence

#### Please provide an explanation for the level of confidence indicated above.

Limited measures taken to establish the strategy /sub strategy for the sustainable management of ecosystems within the mentioned deadline.

#### Adequacy of monitoring information to support assessment

Monitoring related to this target is partial (e.g. only covering part of the area or issue)

### Please describe how the target is monitored and indicate whether there is a monitoring system in place.

Periodic follow up through annual progress reports.

### NBT 18: By the end of 2017 legislation is enacted to control the introduction and diffusion of non-native species into the natural environment

Category of progress towards the implementation of the selected target:

Progress towards target but at an insufficient rate



#### Date the assessment was done:

2017.

#### Summary of evidence used

A governmental committee was established, and the legislation was drafted in 2017, but the administrative and legal procedures in the ratification and declaration of legislation by the higher authorities (necessary for the adoption of national legislation) are considered obstacles in the progress of this target.

#### Indicators used in this assessment

Legislation on the control of the introduction and diffusion of non-native species into the natural environment is enacted.

#### Level of confidence of the above assessment

 $\boxtimes$  Based on comprehensive evidence

#### Please provide an explanation for the level of confidence indicated above.

The level of confidence was based on comprehensive evidence because the legislation is still in draft form and was not adopted within the target deadline of 2017 (as explained in the evidence summary mentioned above).

#### Adequacy of monitoring information to support assessment

 $\boxtimes$  Monitoring related to this target is adequate

#### Please describe the monitoring system for the target if one exists

Monitoring the achievement of this objective is carried out by following up with the Council of Ministries, the entity that adopt the legislation.

## NBT 19: By the end of 2020 the list of invasive species of Iraq and their impacts and invasion pathways have been published

Category of progress towards the implementation of the selected target:

 $\bigcirc$  On track to achieve target

Date the assessment was done:

Nov 2018.

#### Summary of evidence

List of invasive species of Iraq was updated (in November 2018) based on scientific research, their impacts and invasion pathways will be taken into consideration for the next two years based on the availability of the needs mentioned above.

#### Indicators used in this assessment

List of invasive species of Iraq and their impacts and invasion pathways is published.

#### Level of confidence of the above assessment.



#### $\boxtimes$ Based on comprehensive evidence

#### Please provide an explanation for the level of confidence indicated above.

An updated list of the alien and invasive species was issued by the scientific experts in November 2018. However, species' impacts and pathways are ongoing to be achieved to meet the target deadline.

#### Adequacy of monitoring information to support assessment.

 $\boxtimes$  Monitoring related to this target is partial

#### Please describe the monitoring system for the target if one exists

The monitoring is based on following up reports.

# NBT 20: By the end of 2020 the list of threatened species of Iraq has been published and an action plan for the conservation of priority species is produced

Category of progress towards the implementation of the selected target:

 $\boxtimes$  On track to achieve target

Date the assessment was done:

July 2017.

#### Summary of evidence used

National Target 20 has focused on establishing a list of national threatened species and action plans for the conservation of these priority species. The two main measures taken to implement (NBSAP A.3.b) related to this target are: (1) policy and legislation; and (ii) programmes and initiatives.

Significant measures have been undertaken to implement (NBSAP A.3.b) by adopting programmes and initiatives through four main fields/perspectives related to threatened species between 2014 and 2020:

- 1. National committee established in 2017, list of threatened species with conservation action plans was drafted, which will be adopted in due course. This is considered partial evidence of this part of the target.
- 2. The document (KBAs in Iraq) was published in 2017 using IUCN criteria for Red List status to prioritize key biodiversity areas in Iraq. Mapping of high priority areas is a pre-requisite for protected area networks and this report represents a major step towards implementing an evidence-based network of protected sites.
- 3. Ten potential PAs are nominated by national PAs committee, and got approval, two of them (Alteeb and Aldelmaj) were supported financially by a GEF funded project, this measure positively enhanced threatened species conservation.



- 4. Ecotourism regulations in marshland were drafted by a national committee; the regulation takes into consideration the impact on threatened species.
- 5. Shortage of expertise on climate change modelling, restricted the evaluation of climate change impacts on threatened species, which is considered one of the main threats on biodiversity in Iraq.

There is much to do to complete the partial progress mentioned above by 2020.

#### Indicators used in this assessment

- 1- A list of threatened species is established by a national committee.
- 2- An action plan for those species is produced.
- 3- A list of threatened faunal species has been drafted.
- 4- Number of academic publications concerning threatened faunal species in Iraq are published.

#### Level of confidence of the above assessment

 $\boxtimes$  Based on comprehensive evidence.

#### Please provide an explanation for the level of confidence indicated above.

Availability of sufficient information and studies used to evaluate the measures undertaken above was assessed to consider the level of confidence "based on comprehensive evidence"

#### Adequacy of monitoring information to support assessment

 $\boxtimes$  Monitoring related to this target is adequate.

#### Please describe the monitoring system for the target if one exists

At an international level there is a monitoring programme for biodiversity which can be used to indicate change in biodiversity status (refer to Figure 3-3).

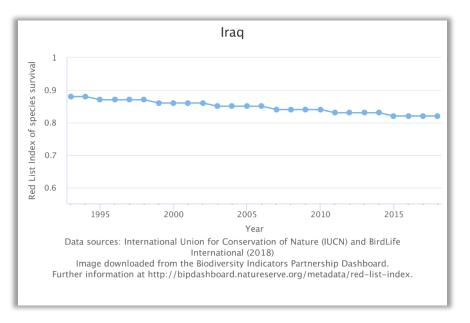


Figure 3-3. The Red List Index of species survival for Iraq, weighted by the fraction of each species' distribution occurring within the country.

The index varies from 1 if the country has contributed the minimum it can to the global Red List Index (i.e. if all species in the country are classified as Least Concern –( see Sec IV /ABT12) for categories of extinction risk of which "Least Concern" is the least likely to be become extinct) to 0 if the country has contributed the maximum it can to the global Red List Index (i.e., if all species in the country are classified as Extinct or Possibly Extinct). A downwards trend indicates declining aggregate survival probability of the country's species. The index is based on all mammals, birds, amphibians, reef-building corals and cycads native to the country (noting that not all countries support species in all these groups). During 1993-2018, the Red List Index changed at an annual rate equating to -0.28%. Therefore, generally biodiversity is declining in Iraq.

However, there is no specific monitoring system of counts of each species undertaken on a regular basis across the whole of Iraq (the IUCN Red List Index is based on changes in extinction risk category which, for Iraq, is based on expert opinion and sporadic studies). However, the Iraqi Ministry of Health and Environment is the focal point for monitoring progress of the national list of threatened species of

Fauna and Flora in cooperation with other ministries, environmental institutes and NGOs. The information used to explore change in biodiversity is derived mainly from scientific article/researches and snapshot survey results. Bi-annual review of available data described as the number of observed species, total numbers of species, abundance/relative abundance, occurrence and changes in red list status for species scored are all potential ways to monitor biodiversity in Iraq.

In addition, timeline of the national target 20 is from 2017 to 2020 which means that two years are left to finalize the planed actions of this target.

## NBT 21: By 2020 legislation for the conservation of threatened species is issued and enforced.

Category of progress towards the implementation of the selected target

 $\bigcirc$  On track to achieve target

Date the assessment was done

June 2018.

#### Summary of evidence used

Adopting national target 21 in the NBSAP has encouraged the government to strongly support two important pieces of legislation that focus directly on the protection of threatened species.

- Drafting Instructions on (Protection of Endangered Animal and Plant Species in Natural Environment) in 2018, (refer to Sec II NBSAP action A.2.f).



- Drafting a regulation on ecotourism in the Mesopotamian Marshes (the first site designated as a Protected area) in 2018 (refer to Sec II NBSAP action A.3.b).

Despite the good efforts invested in developing legislation of the threatened species in Iraq the documents are still in draft form and more work is required to legally issue and enforce this legislation.

#### Indicators used in this assessment

- 1- Legislation for the protection of threatened species is drafted.
- 2- Legislation for the protection of threatened species has been adopted.

#### Level of confidence of the above assessment

 $\boxtimes$  Based on comprehensive evidence.

#### Please provide an explanation for the level of confidence indicated above.

A national committee for the threatened species was formed by the focal point ministry in order to review and update the current protection legislation in Iraq. A new draft of the protection legislation was produced by the committee in 2018. The draft of the protection legislation submitted to the Iraqi Council of Ministers for ratification before 2020.

#### Adequacy of monitoring information to support assessment

 $\boxtimes$  No monitoring system in place

### Please describe how the target is monitored and indicate whether there is a monitoring system in place.

There is no a specific monitoring system for the implementation of threatened species protection policies and legislation in Iraq. However, the Iraqi Ministry of Health and Environment is the focal point ministry taking the lead for monitoring the progress of the national list of threatened species of Fauna and Flora and following up with the legal authorities in GOI on adoption of this legislation.

NBT 22: By the end of 2020, a survey of indigenous and local communities' traditional knowledge, use and practices relevant for the conservation and sustainable use of biodiversity is published.

Category of progress towards the implementation of the selected target:

 $\boxtimes$  Progress towards target but at an insufficient rate



#### Date the assessment was done:

May 2018.

#### Summary of evidence used

The evidence used to evaluate this target was based on information provided by five reports compiled by the environmental directories in the five Iraqi Provinces (Basra, Mayssan, Thi-Qar, Ninewah and Kirkuk) (refer to NBSAP action A.1.g and A.1.h). It was considered as the first step to achieve this target and could be the baseline to conduct the surveys; there are still two years to conduct surveys for indigenous and local communities' traditional knowledge in Iraqi governorates.

#### Indicators used in this assessment

Survey of indigenous and local communities' traditional knowledge use and practices relevant for the conservation and sustainable use of biodiversity is published.

#### Level of confidence of the above assessment

Based on comprehensive evidence

#### Please provide an explanation for the level of confidence indicated above.

The level of confidences used to evaluate this target is based on comprehensive evidence, as the comprehensive surveys are not achieved, only numbers of reports and one survey on three Governorates in marshlands. There is a shortage of information concerning traditional knowledge of other parts of Iraq mainly in western and eastern parts of Iraq along with other ethnic groups such as Yezidis (in Sinjar areas in north-western Iraq).

#### Adequacy of monitoring information to support assessment


 $\boxtimes$  No monitoring system in place

### NBT 23: By 2016 a Resource Mobilization Plan for implementation of the NBSAP is established and implemented.

Category of progress towards the implementation of the selected target:

No significant change

**Date the assessment was done:** 2018.



#### Indicators used in this assessment

Resource Mobilization Plan for implementation of the NBSAP is established and implemented.

#### Level of confidence of the above assessment

 $\boxtimes$  Based on comprehensive evidence

#### Please provide an explanation for the level of confidence indicated above.

Although resource mobilization strategy (2015-2020) exist and published in <u>http://www.biodiv.be/iraq</u>,

However, there are no measures undertaken to set implementation plans because there is limited national expertise to draft them.

#### Adequacy of monitoring information to support assessment

No monitoring system in place

# Sec IV. Description of national contribution to the achievement of each Aichi Biodiversity Target



ABT 1: By 2020, at the latest, people are aware of the values of biodiversity and the steps they can take to conserve and use it sustainably. Addressing the direct and underlying drivers of biodiversity loss will ultimately require behavioral changes by individuals, organizations and governments

Please describe how and to what extent your country has contributed to the achievement of this Aichi Biodiversity Target and summarize the evidence used to support this description.

Initiatives aimed to increasing awareness of the importance of nature among the population took place across the country targeting many people. Surveys were undertaken to evaluate knowledge on biodiversity at local levels (in both urban and rural areas), among decisions makers and planners, as well as governmental employees in different positions. Results showed different rates of participation based on sex-disaggregated data (male and female) and the difference in knowledge levels about specific areas of biodiversity (Knowledge, Attitudes and Practices of the Community Survey). Five hundred and fifty two participants from rural and urban people were involved, the results showed lower rates of (self reported) understanding about the concept of Biodiversity (7%, 13%) respectively, (8% female and 14% male participation) (for further details refer to NBSAP action A.1.c).

Other on-going survey by the Natural Resources department in the MoHEnv targeted a number of groups (highly-educated students and Governments employees). A comprehensive list of 15 questions was distributed amongst all governorates. Two examples are shown in NBSAP action A.1.f (from a University and another from a Ministry): both are good examples of identifying gaps in specific biodiversity areas that need to be strengthened.

Various communication and awareness tools have been used among different sectors of society, such as (TV programs) on satellite channels and TV interviews such as the weekly TV program (Environment and Life) and (Agriculture Irshad). The official website of MoHEnv held several direct meetings with residents of the marshes about the importance of ecosystem services, and also organized several seminars and workshops on the importance of establishing nature reserves and their role in protecting Endangered species.

Social media activities and websites are used by NGOs like NI and IGCO but there is no locally defined, area based or targeted awareness programs (refer to the NBSAP action A.1.a). Most of the efforts spent did not reach the targets planned in the NBSAP. The main challenges were the security conditions in many areas in Iraq with difficulties in reaching the communities, in addition to that a lack of financial resources were allocated to awareness programs (such as achieving campaigns, organizing workshops and forums, design and advertise TV videos, printing and publishing awareness materials). More coordination and cooperation between all related stakeholders are needed to achieve a comprehensive awareness plan based on the preassessment of the outcomes of surveys on the different sectors of communities and local people (like farmers, fisheries, indigenous people etc.) to find the gaps in knowledge. An assessment is also needed that targets youth and children in order to find out the effectiveness of education materials used in schools, assess the knowledge of local communities about ecosystem service values and the their roles in

conserving biodiversity and the linkages with economy and livelihoods: these considerations will be taken into consideration in the updated NBSAP.

#### Websites

<u>http://www.moen.gov.iq/ المركز الإعلامي /يرنامج</u> الحياة والبيئة <u>http://www.natureiraq.org</u> <u>https://www.facebook.com//IraqiWildlifeCenter</u>



ABT 2: By 2020, at the latest, biodiversity values have been integrated into national and local development and poverty reduction strategies and planning processes and are being incorporated into national accounting, as appropriate, and reporting systems

Please describe how and to what extent your country has contributed to the achievement of this Aichi Biodiversity Target and summarize the evidence used to support this description.

Environmental services for the major regions of Iraq have been identified and these services have been reviewed in (Sec II NBSAP Action A.2.g) although the local currency value of these services has not been calculated to determine the extent to which local communities will benefit from these values, they are, however, included in the National laws, strategies and regulations that will protect ecosystems as mentioned below.

#### 1. Poverty reduction strategy in Iraq (2018-2022):

Ecotourism is included in this strategy, efforts have been made to strengthen sustainable tourism to simultaneously stimulate economic activity (e.g. jobs) and conserve the biological diversity in both animal and plant sectors.

This strategy in (outcome1/activity1) has encouraged youth graduates from agricultural and veterinary institutes and colleges to establish agricultural projects. In addition, companies will ensure jobs in the countryside and benefit from natural environmental services, it is supported by the Iraqi central bank loans initiatives and Social Fund for Development.

#### 2. The National Environmental Strategy and Action Plan for Iraq (2013-2017)

The strategy includes several actions aimed at reducing degradation of land, forests, marshland, conserving natural vegetation, preserving biodiversity and marine environment, and other programs on biosafety and ecotourism: all actions contribute to conserve biodiversity and develop ecosystem services.

#### 3. <u>Ministry of agriculture strategic plan (2015-20125)</u>

The strategy aims to achieve food security from the local products, which seeks the development of agricultural sector to reach the highest possible levels of self-sufficiency of agricultural products to achieve sustainable food security and environmental protection.

#### 4. National Development Plan (2018-2022)

The plan aims to build a prosperous and diversified economy, considering agriculture is an economic sector that contribute in GDP, increase plant and animal agricultural production coverage for Iraq's food basket (food security).

#### 5. Integrated National Energy Strategy (INES)

The Strategy identify the Environmental Impact of the Energy Sector considering the greater amount of production and resource consumption of energy sector, the greater is the stress imposed on air, land, and water that have impact on Biodiversity.

#### 6. The strategy of water and land management in Iraq (SWLRI 2015-2035)

The strategy includes several programs aims to reduce degradation of land, forests, Marshland deterioration, conserve the natural vegetation, preserve biodiversity and marine environment, and other programs on biosafety and ecotourism: all contribute to conserve biodiversity and develop ecosystem services.

Although there are services provided by natural systems in Iraq, particularly in northern Iraq, for example, the forests of the Kurdistan Region, the marshes in southern Iraq and their services to the local population and their livestock. However, there are no studies (yet) in Iraq showing the economic feasibility of natural systems and the financial value in monetary terms they provide to the local community, and there are no explicit plans for the sustainability of those services. An analysis of nearly 170 international inland wetlands indicates that the ecosystem services provided by those wetlands have an annual value ranging from \$5,500 per hectare to approximately \$110,000 per hectare. The average unit value of the surveyed inland wetlands within the (*de Groot et al.*) study (2012) is \$28,000 per hectare per year. Applying this unit value indicates that the value of Iraq's marshes is over \$7.7 billion.

In this report, specifically in (NBSAP action A.4.f) on Ecosystem services, there is a case study on the (Evaluation of the Ecosystem Services of the Central Marsh in Southern Iraq) that focused on the services values provided by this ecosystemincluding trading of: fish; harvested plants; water buffalo milk; and fodder. Data were collected across six months in 2014 for an area of 40,000 hectares to have a total value of 860,078.23 USD (*Fazaa et al. 2018*).

References NESAP (2013-2017).pdf <u>www.moen.org</u>/6NR /strategies and Plans

National Development Plan (2018-2022).pdf https://mop.gov.iq/en/page/view/details?id=88

*Poverty reduction strategy in Iraq (2018-2022).pdf (in Arabic)* <u>https://mop.gov.iq/en/static/uploads/1/pdf</u>

<u>https://www.iasj.net/iasj?func=article&aId=153109</u> <u>http://documents.worldbank.org/curated/en/406941467995791680/Integrated-National-Energy-Strategy-INES-final-report</u>



ABT 3: By 2020, at the latest, incentives, including subsidies, harmful to biodiversity are eliminated, phased out or reformed in order to minimize or avoid negative impacts, and positive incentives for the conservation and sustainable use of biodiversity are developed and applied, consistent and

## in harmony with the Convention and other relevant international obligations, taking into account national socio-economic conditions.

Please describe how and to what extent your country has contributed to the achievement of this Aichi Biodiversity Target and summarize the evidence used to support this description.

The Ministry of Agriculture provides loans and financial facilities for farmers and fish breeders using closed (aquaculture) systems, including financial facilities for the purchase of agricultural equipment, fertilizers and pesticides contributing to the increase and improvement of production and land reclamation, in addition to support fish farmers with fodder and fingerlings. Examples of funds and loans created by Agriculture bank /Ministry of finance under the control of Iraqi central bank are: (i) Fund on granting loans to farmers for agriculture projects establishment (50 million IQD each project); (ii) Funds for livestock development (poultry breeding), fish breeding by closed system (6.8 million IQD for one cage); (iii) funds granting loans for palm development to establish Palm projects (each 50 million IQD) like palm orchard, date stores; (iv) funds for granting loan to purchase agriculture equipment.

The law on agriculture lands Lease No. 24 of 2013 allowed the graduates from Agricultural and Veterinary colleges to lease agricultural land with an area not exceeding 50 acres for the establishment of agricultural projects. The beneficiaries from these leases are exempted from rent for the first two years and will have a right to dispose of the land after ten years.

The Iraqi Central Bank launched an initiative for agricultural loans, aimed at strengthening opportunities to implement this important activity, which can provide income-generating jobs and sustainable development in rural areas (refer to the strategy of poverty combat (2018-2022)

There are many laws and regulations in force (related to the environment and endangered species) which impose penalties on those who violate these legislation. Examples include: the law of the protection and improvement of the environment No. 27 of 2009; the law of protection of wild animals No. 17 of 2010, instructions to prevent fishing for endangered species No. 2 of 2017; and the Forest and trees Law No. 30 of 2009. These funds are sources of Environment Fund that used to award any activity that leads to environmental protection.

The same methodology used in KRG region in Iraq, the following legislation were enacted: Law No.8 of 2008 of Environmental Protection and Improvement, Law of Forests No. 10 of 2012, Law of natural Pastures No.2 of 1983, Law on Protection of wild animals and birds No.21 of 1979.

**References:** 

- Environmental Protection and Improvement Act No. 27 of 2009.
- Wildlife Protection Act No. 17 for 2010.

#### Sixth National Report to Convention on Biological Diversity

- Instructions for the Prevention of Fishing for Endangered Species No. 2 for 2017
- Law of forests and trees No. 30 for 2009.
- KRG legislation
- <u>www.moen.org</u>/6NR/legislation

http://www.iraq-lg-law.org/en/node/2504 http://agbank.gov.iq/ar/node/484



ABT 4: By 2020, at the latest, Governments, business and stakeholders at all levels have taken steps to achieve or have implemented plans for sustainable production and consumption (SPC) and have kept the impacts of use of natural resources well within safe ecological limits.

### Please describe how and to what extent your country has contributed to the achievement of this Aichi Biodiversity Target and summarize the evidence used to support this description.

In spite of recent economic difficulties, particularly in 2014 and 2015, and the subsequent liberation of the territories occupied by ISIS and associated reconstruction of affected areas, the Iraqi economy was able to achieve an acceptable average economic growth rate of 6.6% during the period 2010-2015 driven mainly by the continued oil production and export. The growth rate was 6.3% in 2015 and 2016 according to preliminary data and set at 7% (7.5% for the oil sector and 6.1% for all other non-oil activities: commodity, distribution and services) (NDP 2018-2022).

The GDP contribution to the agricultural sector dropped from 4.2 % (in 2013) to 3.1% (in 2016). The (NDP) (2018-2022) adopted a model which aims to increase the GDP contribution of agriculture to an estimated rate of 8.4%. This rate will depend on the availability of suitable infrastructure and investment from both public and private sectors. The plan recognizes a number of challenges posing threats to agricultural development in Iraq and its projected future progress, among these is the decrease in local agricultural production, limited capital investment in agriculture, heavy reliance on imports, environmental degradation and climate change, irrigation wastewater and outdated laws and legislation.

The main MoA strategic goal is to achieve food security. The ministry has adopted the strategic plan and set its priorities within the plant production activity focusing mainly on wheat and barley that account for one-third of national cereal production, but also including rice, dates, cotton, vegetables, fruits, legumes and alfalfa. Livestock production has been an important pillar of Iraq's agriculture sector, representing one-third of the total value of agricultural production. Cattle, goats and sheep are the main livestock in Iraq, supplying meat, wool, milk and skins.

In the Strategic plan of MoA for the years 2015-2025, the aim is to increase production of wheat and barley for 2018 by 40% (compared with 2013) and is expected to double the production by 2025. The target is to increase the production of dates by 20% from 2013-2018 with an ultimate aim of doubling production by 2025. The aims for animal and fish production is to increase rates between 2-6% per annum. The methods to achieve these increases are through adoption of new technologies such as the use of modern irrigation, development of production inputs, provision of enhanced services, development of agricultural storage and processing, expansion of areas based on the progress in combating desertification (fixation of sand dunes) and development of vegetation cover. There is also planned adoption of self-

development of ruminants by artificial insemination, integration of production cycles for poultry and taking measures to reduce production losses Agricultural (plant and animal). (*reference: Ministry of Agriculture strategic plan 2015-2025*).

Iraq is committed to developing aquaculture in a sustainable manner that protects marine ecosystems and conserves wild fish populations, with the goal of 84,000 tonnes from fish production by 2022 (*NDP 2018-2022*),

Surface water is considered a key resource in Iraq, its quantities differ from season to season, from year to year depending on the water from outside of Iraq (i.e. upstream) and precipitation entering the two major river (Tigris and Euphrates) basins.

The agriculure sector cosumes 85% of water in Iraq, while the industrial and environmental sectors only uses around 6% each and the domestic sector just 3% (refer to Fig 4-1 below). There is an increasing mindset to use the sustinable irrigation technology, use crops with high resistance to salinity and drought, and to develop the irrigation infrastructures, drainage systems.

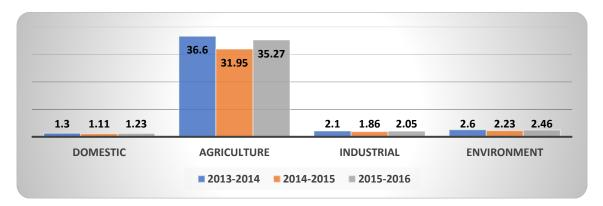


Fig 4-1 Annual use or surface water withdrawal based on kind of use (in Billion m<sup>3</sup>/year),

A comparision of surface water withdrawel to cover the above facilities with periods of time shown in Table 4-1.

Years	Imported surface water quantities (Billion M <sup>3</sup> )	Water withdrawal from surface water (billion M <sup>3</sup> )	Rate of withdrawal
2013-2014	37.25	42.81	114.9%*
2014-2015	35.34	37.15	105.1%*
2015-2016	54.75	41.01	74.9%

Table 4-1 rate of water withdrawal from surface water for three periods.

\*withdrawal water is larger than received surface water because of water stocks in lakes and rivers inside Iraq.

(Source: MoP /Environmental statistic /Report on Priority development and Environmental indicators in Iraq 2016)

The estimated population in Iraq in 2018 is 38,124.2 Million with population growth rate estimated at 2.5% per annum. The actual water production is (8, 425,  $715M^3/day$ ), and the demand is (10, 243,  $361M^3/day$ ), there is a marked disparity among the provinces in terms of meeting their need for potable

water. Water supply faced an average **deficit** in demand coverage by 18%, which is due to a shortfall or obsolescence of water projects and the old networks that require replacement with wastewater in networks and pipelines; in addition there are major impacts from wars and conflicts on the infrastructure needed for water management.

The plan is to ensure drinking water according to international standards which will achieve per capita consumption commensurate with population growth (at least 250 l/d in Baghdad and 200 l/d in other governorates). The aim is to achieve this through improved water quality from rehabilitation of production facilities and achieving a special awareness program targeting the population on the optimal use of water management to reduce water losses. (*reference: NDP 2018-2022*)

#### websites

Priority development and Environmental indicators in Iraq 2016.pdf <u>www.moen,org/</u>6NR/Reports and studies

<u>https://mop.gov.iq/en/page/view/details?id=88</u> <u>https://reliefweb.int/sites/reliefweb.int/files/resources/CA1511EN.</u>

http://www.fao.org/3/ca1511en/CA1511EN.pdf



ABT 5: By 2020, the rate of loss of all-natural habitats, including forests, is at least halved and where feasible brought close to zero, and degradation and fragmentation is significantly reduced.

Please describe how and to what extent your country has contributed to the achievement of this Aichi Biodiversity Target and summarize the evidence used to support this description.

The highest rates of loss of natural ecosystem are: forests in Kurdistan, forest in Kirkuk and Mosul, palm forests in central and southern Iraq, and wetlands (marshes) although the re-flooding of the Iraqi Marshes from 2003 onwards is a major past success in reclaim high quality natural habitats in Iraq.

Iraq has taken measures to reduce the rate of loss of forests and habitats through activation of the Forestry and Trees Law No. 30 of 2009 and ensuring compliance with this legislation (e.g. to prevent cutting of trees), and enforcement of Forest Law in the Kurdistan Region - Iraq No. 10 of 2012. However, there is no measure to calculate the reduction of the rate of loss.

Declines in some areas (from satellite data) of canopy cover (from 1982-2016) is shown (refer to Sec 1 Fig 2-4), but unclear when during this time period the decline occurred. The latter could be used to investigate changes going forward.

The mentioned laws identified numbers of deforestation drivers like:

- 1. Utilization of forests for planting or renting of land.
- 2. Cutting trees and shrubs.
- 3. Building infrastructure (e.g. dam) that changes the route of any water resources inside the forest.
- 4. Construction of quarries.
- 5. Livestock grazing especially in protected areas.

The pressures experienced on the forest areas as follows:

- 1. Infrastructures and agriculture projects on forests areas.
- 3- Destructive logging practices and unsustainable fuelwood.
- 4- Increased fire incidence and intensity.
- 5- Forests damage due to Military operations (in Ninewa and Salahldin Governorates).
- 6- Poor Forests management and protection associated with lack of financial resources.

There are several drivers of habitat fragmentation in Iraq, for example: (i) increased 'human developments' is the second most frequently cited factor associated with threats to species occurring in Iraq listed by the IUCN Red List of Threatened Species (accessed December 2018); (ii) climate change is increasing average temperatures which has resulted (in combination with upstream dams) in reducing water levels in the Iraqi Marshland, and considered one of the reason in Forests Fires in KRG.

Habitat degradation rate is increasing although measures on policies were taken to reduce the degradation rate such as:

- Environment Law No.27 of 2009 engaged MoI to establish Environmental Police to enforce the law against the offenders in order to reduce excess (Damage and Loss) of the ecosystems.
- Law of Forests in KRG, No 10 of 2012, to maintain stability, natural balance, manage and organize the forests, improve the environment; reduce impact of climate changes, maintain the environmental diversity and encourage agricultural and tourism investments.
- Regulations No 9 of 2011 on establishment of Natural Reserves in the KRG, to preserve the environmental resources represented by biological diversity and flora/fauna., encourage the scientific researches and tourism
- Declaration of Protected Areas (five so far legally protected, 17 more in the process of designation and 82 potential sites identified through the Key Biodiversity Area assessment (2017).
- The Iraqi Marshes were included in the World Heritage List in July 2016 (in order to preserve this unique ecosystem).
- Preparation the ecotourism regulations on 2018 in natural sites and World Heritage properties, to control and prevent random access to all areas through ecotourism activities and therefore protect key vulnerable biodiversity from human disturbance.
- Regulations No.2 of 2018 to prevent overfishing in World Heritage sites
- Iraq's accession to the Convention on the Regulation of International Trade in Endangered Species (CITES) on 05/02/2014.

\*The (Key Biodiversity Area) covers 28,388 km2, equivalent to 6.5% of the total area of Iraq.

\*Approximately 7,400 km<sup>2</sup> of Key Biodiversity area has been declared as Protected Areas by the National Committee for Protected Areas, which is equivalent to 26.1% of the Key Biodiversity Area.

\*The areas declared as National Parks by the National Committee for Protected Area are equivalent to 1.7% of the total land area of Iraq

Actions should be taken to reduce habitat degradation and fragmentation:

- Educating the local population about sustainability of their natural resources.
- Formal designation of protected areas.
- Identification of major threats affecting habitats (in order to reduce them) and proposal of action plans to reduce threats.
- Assessment of the effectiveness of law enforcement.

The most important economic, demographic and social pressures that lead to habitat conversion:

#### Threats to species

Although species are not the same as habitats, this information is relevant to this issue. There are 682 species that occur in Iraq that have had the threats associated with their probability of extinction risk assessed (<u>https://www.iucnredlist.org</u>) The top ten threats in terms of those associated with most species (no of species associated with threat given in parentheses – note each species can be linked to more than one threat): Biological resource use (449); pollution (292); Residential and commercial development (248); Climate change and severe weather (242); Invasive and other problematic species, genes and diseases (202); Human intrusions and disturbance (199); Agriculture and aquaculture (198); 8/ Transportation and service corridors (165); 9/ Natural system modifications (143); Energy production and mining (57).

#### Threats to habitats

- Agricultural expansion.
- Residential and commercial development.
- Energy production and mining.
- Excessive exploitation (cutting trees, hunting, overfishing, etc.)
- Interference and human inconvenience.
- Changes in natural systems (dams or water management, withdrawal of groundwater, digging channels, etc.).
- Alien species and threats to the environment.
- Climate change, harsh weather, drought

References:

```
-Forestry and Trees Law No. 30 of 2009.pdf
```

-regulation No. 2 of 2018 to prevent overfishing in the Marshland

- -Regulations for ecotourism in the natural sites and World Heritage properties of 2018(Draft)
- -Protected Area Law No. 2 of 2014
- KRG legislation.pdf

www.moen.org/6NR/legislation

KBA report,2017 <u>https://www.amazon.com/Key-Biodiversity-Areas-Iraq-Nature/dp/0988651467</u> -

<sup>-</sup>Environmental Law 27 of 2009

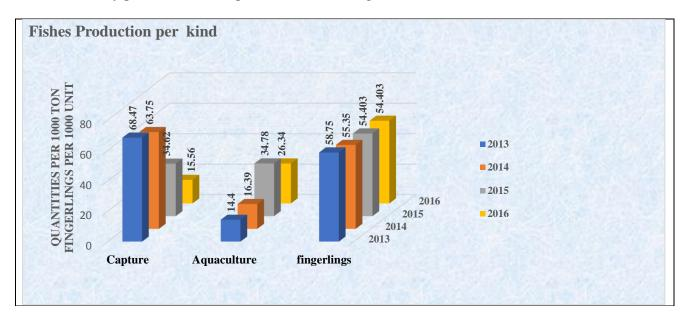


ABT 6: By 2020 all fish and invertebrate stocks and aquatic plants are managed and harvested sustainably, legally and applying ecosystembased approaches, so that overfishing is avoided, recovery plans and measures are in place for all depleted species, fisheries have no significant adverse impacts on threatened species and vulnerable

ecosystems and the impacts of fisheries on stocks, species and ecosystems are within safe ecological limits.

Please describe how and to what extent your country has contributed to the achievement of this Aichi Biodiversity Target and summarize the evidence used to support this description.

Aquaculture in Iraq depends on the availability of suitable water, as well as good soil. The Tigris and Euphrates Rivers, including the country's tributaries, marshes, dams and reservoirs, are the main water sources in Iraq. Iraq also has a limited coastline of approximately 59 kilometres, adjacent to the Gulf region, with a water area of about 700 square kilometres.



The total fishery production in Iraq mentioned in the figures below

Fig 4-2 Fish (wild-caught or from aquaculture, and fingerlings) production in Iraq from 2013-2016.

Production from aquaculture was higher than from wild-caught fish in 2015 and 2016 demonstrating the Iraqi population started to depend on aquaculture in the consumption, so reducing the impact of the threat on the wild - caught fish.

(Reference: AOAD,2017) http://www.aoad.org/FYB11/fishbook10Cont.htm

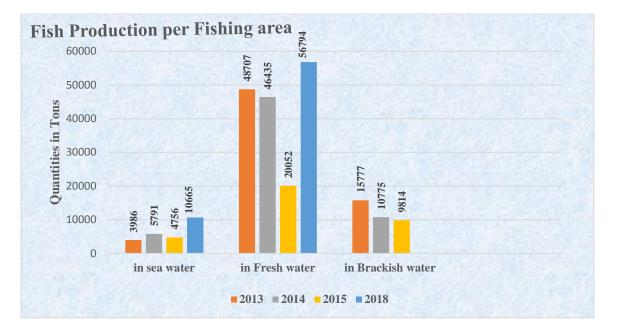


Fig 4-3 The Use of fresh water as a source for wild-caught fish production in Iraq compared with other sources Source: (AOAD,2017) <u>http://www.aoad.org/FYB11/fishbook10Cont.htm</u> (MoA/ Animal Resources directorate)

Both fresh water and sea fish production in 2018 has increased compared with previous years. Despite the availability of water resources, the production of freshwater aquaculture is mainly limited to the production of breeding common carp (Cyprinus carpio carpio). There are also limited amounts of herb (grass) carp (Ctenopharyngodon idellus) and silver carp (Hypophthalmichthys molitrix).

The aquaculture sector in Iraq witnessed a notable increase following the issuance of regulatory controls under the legal framework for the development of the fish farming sector on the Tigris, Euphrates, Marshlands and other water bodies using the floating cages system as well as the closed fish system. The aim of this sector is to meet the local market demand for fish meat and to reduce the pressure of fishing in Iraq, in addition, to protect populations of fish species from being depleted, legislation has been developed for the protection of threatened species in the areas of the Marshlands: the regulations No. 2 for 2017 to regulate fishing in the marshes and exploitation of aquatic and protection Law No. 48 of 1976 on the conservation and organizing of fishing in Iraq.

Law No. 48 of 1976 on the Regulation of Fishing and Aquaculture and its Protection aims to regulate the utilization and protection of the aquatic environment, specifically to: improve the nutrition of humans and enhance the national economy; the law forbidding using the illegal practises in hunting; refer to the forbidden hunting areas and seasons; encourage establishment of fish breeding in closed and open system based on special regulations of the law focused on fishing in internal and territorial waters; including aquatic manufacturing and marketing, based on this law two regulations related to fish breeding were issued on fish breeding using water closed system which is under control from agriculture, water and environmental authorities, the regulations binds the owner of projects to predefined production capacity, water resources quantity, preventing any use of introduced species or using any vaccine or medicines for treatment, and also any disposal of dead /damaged fish to the Environment.

Regulation on fish breeding in floated cages that enforce the owner of such activity on the special requirements on the locations of the cages related to waterside, fish breeding requirements from food and treatment medicines that will have no impact on the water resources quality.

Regulation No 2 of 2017 on fishing in the marshes and exploitation of aquatic related to this specific key biodiversity area; it was designed to preserve biodiversity and protect threatened species from extinction. MoA annually issues a fishing ban statement based on the provisions of the Law on the Regulation of Fishing and Aquaculture and its Protection No. 48 of 1976 in order to preserve the fish stocks and develop the fish resources where fishing is prohibited for certain seasons in the internal areas of Iraq (marshes, rivers, lakes), and marketed for the period from 15/Feb to 1/July divided into three time periods in southern, central and northern Iraq with the exception of marine fish and fish farms. For the threatened fish species in Iraq (refer to Aichi Target 12)

References:

- Regulations No. 2 of 2017 to regulate fishing in the marshes.pdf
- Regulation on organization and exploitation of aquatic and protection No. 48 of 1976.pdf
- Regulation on fish breeding using closed system
- Regulation on Fish breeding using floated cages

www.moen/6NR/legislation



ATB 7: By 2020 areas under agriculture, aquaculture and forestry are managed sustainably, ensuring conservation of biodiversity.

Please describe how and to what extent your country has contributed to the achievement of this Aichi Biodiversity Target and summarize the evidence used to support this description.

Iraqi contribution to this target with respect to agriculture is reflected in these actions:

A- MoA strategic objective is to achieve food security via supply from local sources, seeking to develop the state of the agricultural sector to reach the highest possible level of self-sufficiency of agricultural products to achieve sustainable food security and environmental protection.

B- In order to achieve this objective, modern technologies have been adopted, agricultural production has focussed on reducing losses and steps taken to encourage uptake of technology such as the use of modern irrigation and mechanization technologies, development of production inputs. The horizontal expansion was based on the addition of new areas through the results of combating desertification from the fixing of sand dunes and the development of vegetation cover and harvesting of water.

C- Regarding the agricultural area, for example, area for wheat and barley production using irrigation is affected by variation in precipitation during the planting season. This will be expected to increase due to

the spread of irrigation technologies by exploiting underground water (*Reference: MoA strategic plan 2015-2025*).

D- Iraqi aquaculture industry is increasingly important to the national economy. Iraq is committed to developing aquaculture in a sustainable manner that protects the marine ecosystem and conserves wild fish populations (refer to Aichi Target 4) both of which can, with suitable management, sustainably increase fish production.

E- An increase of (1.5%) in the area of fish farming from  $(14,628m^2)$  in 2013 to  $(21,867m^2)$  in 2018, and a slight increase in the volume of fish breeding cages from  $(194,006 m^3)$  in 2016 to  $(207,289 m^3)$  in 2018 (*Source: MoA/anninal resources directorate*). This is to reduce the impact on wild - caught fish and to secure food safety and to encourage food factories and create job opportunities. New regulations were introduced on fish breeding (aquaculture) using floating cages in the water bodies. This legislation identifies specification of the cage area and locations to avoid/minimise sources of pollution affecting the surrounding environment.

F- Other regulation on fish breeding recommends the use of closed ponds; this legislation identifies the permission to set up fish farming projects in reclaimed or uncultivable land. with adequate water supply and with proper specifications to avoid any source of fish pollution or adverse impacts on the surrounding area.

G- There is no information available about forestry.

References Arab fishery statistic year book 2014/AOAD www.moen.org/6NR/studies and report

http://www.aoad.org/

The Fishing regulations in the Marshlands No. 2 of 2017. (In Arabic).pdf. Regulation on fish breeding using closed system Regulation on Fish breeding using floated cages www.moen.org/6NR/legislation



ABT 8: By 2020, pollution, including from excess nutrients, has been brought to levels that are not detrimental to ecosystem function and biodiversity.

Please describe how and to what extent your country has contributed to the achievement of this Aichi Biodiversity Target and summarize the evidence used to support this description.

Sec I/NBT10 identified sources of pollution in Iraq that have impacts on the environment and biodiversity, and the measures taken to control them. The monitoring programs used in Iraq were identified in Sec II

NBSAP / A.4.e, water resources quality with excess of phosphorous concentrations was mentioned in some location, concentrations of  $SO_2$  and  $NO_2$  in the ambient air of Baghdad city through air quality monitoring program were identified.

Most ecosystems have undergone major changes in freshwater systems and the marine coastal environment through the waste produced from service industries and agricultural activities, for example sewage water, agricultural drainage water with high percentages of fertilizers and pesticides which affects the quality of water resources which results in high levels of eutrophication in polluted areas. Salinization is a problem for agriculture in dryland environments.

In Iraq several measures taken to reduce environmental pollution sources are:

- 1. Establishment of monitoring programs regularly sampling air and water quality across Iraq.
- 2. Establishment and application of environmental standards and guidelines.
- 3. Coordination with stakeholders at national and local levels.
- 4. Establishment of legislation for environmental protection and enforce the laws against violators in coordination of concerned authorities.
- 5. Preparation of environmental impact assessment studies when establishing any development projects.
- 6. To identify the negative and positive impacts on the environment and ensure sustainable development.
- 7. An assessment of polluted hot spots, identifying the impact/damage to guide urgent actions.
- 8. Regional cooperation to tackle the Bilateral Environmental problems.
- 9. Raising community and public awareness using different awareness tools.
- 10. Improvements in wastewater treatment and sewage treatment.
- 11. The use of pesticides and fertilizers in a sustainable manner.



ABT 9: By 2020, invasive alien species and pathways are identified and prioritized, priority species are controlled or eradicated, and measures are in place to manage pathways to prevent their introduction and establishment.

Please describe how and to what extent your country has contributed to the achievement of this Aichi Biodiversity Target and summarize the evidence used to support this description.

Iraqi's contribution to this target is reflected in the actions, which contribute to (NBSAP A.4.h) described in sections II of this report, the comprehensive list of Alien and Invasive species in Iraq is updated based on the resent published literatures.

Alien and Invasive S <sub>1</sub> (numbers of species)	pecies Taxonomic group	Taxonomic sub-category	
Plants (60)	Aquatic plant (4)	Algae	1
		Aquatic plant	3
	Terrestrial plant (54)	Land plant/host	1
		Land plant/vine	6
		Terrestrial plant/tree	2
		Land plant/tree	23
		Land plant/shrub-tree	1
		Land plant/shrub	7
		Land plant/palm	2
		Land plant/herb	9
		Land plant/grass	5
Vertebrate (36)	Mammals		7
	Birds		7
	Fish		22
Invertebrates (23)	Molluscs		2
	Crustacean		4
	Carb		1
	insect		15
	arthropod		1
		Total	119

Table 4-2 list of Alien and Invasive species in Iraq by numbers and kinds

There are relatively weak controls on species transmission across the Iraq borders. This may have been the cause of a number of alien species which have been deliberately/unintentionally introduced into Iraq's various habitats. There are 14 species listed in the IUCN Red List under the category 'introduced' in Iraq (refer to Sec I /NBT18). Due to the potential negative impacts of non-native species on the indigenous biological diversity in Iraq, national cross-border control and surveillance is required to reduce the spread of invasive alien species.

The number of invasive alien species has increased due to the following reasons:

- The entry of some species via imported goods through the Iraqi border; e.g. route of entry for red palm weevil is via importation of palm *Rhynchophorus Ferruneugis*.
- The introduction of some species for use as decorative plants has led to negative impacts on water bodies, e.g. the Nile flower (*Eichhornia*).
- Some species are introduced deliberately to the country, such as *Azolla Filiculoides* which spreads rapidly in Iraqi rivers.

Risks of five alien invasive plant species that entered to the Iraqi environment were identified by MoA /national Seed Inspection /Certification Services publication (2016) which includes the following:

#### Prosopis spp risks include:

1- Large population groups that are difficult to be removed.

- 2- Extension of its roots to very deep distances affecting groundwater.
- 3- Impacts on soil structure.
- 4- Decreasing the density of the accompanying grass species to 50%.

Hydrilla verticillata risks include:

- 1- Competetion with local species for nutrients and therefore inhibits their growth.
- 2- Prevents the passage of sunlight through the water.
- 3- Changing the chemical composition of water.

Measures were taken to eradicate existing alien and invasive species:

- 1. The list of alien and invasive species mentioned in 5NR was updated based on new studies (refer to Sec II NBSAP/A.4.h).
- 2. Preparation of draft regulation to control the presence and circulation of invasive alien species in cooperation with relevant ministries and institutions (MoA, Natural History Museum, General Customs Authority, MoHESR, MoC), adoption is in process, the instructions include:
  - a. Preparation of a list of alien invasive species, registered in the Iraqi environment, types that are likely to enter, recommended to be updated every two years or as based on special need.
  - b. Control measures that should focus on preventing the introduction of invasive alien species at border points, eliminate the damage caused by the introduction, eradicate the alien and invasive species through cooperation between the Ministry of the Environment and the Ministry of Agriculture where control could be either by pesticides or mechanical/biological control.
  - c. Preparation of monitoring/reporting system for any new cases of alien/invasive species, to take actions on the control measures and risks assessment.
  - d. The introduction of species for studies and scientific researches was excluded, it will be handled under different legal framework.
- 3. Plan to establish a program to monitor 30 species of the most dangerous invasive alien species, their damage and the pathways of their invasion of Iraq.



ABT 10: By 2015, the multiple anthropogenic pressures on coral reefs, and other vulnerable ecosystems impacted by climate change or ocean acidification are minimized, so as to maintain their integrity and functioning.

### Please describe how and to what extent your country has contributed to the achievement of this Aichi Biodiversity Target and summarize the evidence used to support this description

The scenarios of the IPCC in its 5th report (2013) indicated exposure of the Arabian area, including Iraq, to climate change (increase in mean temperature and decrease in mean rain precipitation). In addition, the report mentioned the effects of sea level rise and acidification on the coastal area in the south of Iraq. Some academic studies and scientific reports in Iraq have indicated increases in the mean temperature and

reduction in rain precipitation between the past and present in Iraq, but there is no clear projection available at the country level. Such studies have shown that the mean temperature increased by 1.5-2.5 °C in the period between 1941 to 2009 (*reference: INC the UNFCCC 2015*) and by +5°C in the period 1960 to 2007 (*reference Awadh and Ahmad, 2012*). The same studies indicated a reduction in annual mean rainfall from 550mm to 200mm in Northern Iraq and from 250mm to 75mm in Southern Iraq, whilst levels in the west remained steady over the same period. The studies have clearly highlighted the south of Iraq, including the coastal area surrounding Basra city, to be the most exposed to climate change.

Iraq ratified the convention of climate change UNFCCC in 2009 and since then important measures have been taken to reduce impacts of climate change. For example, the country enhanced its policies and suggested, according to Paris climate agreement, 14% of the business as usual (CO<sub>2</sub>eq) to be mitigated between 2020 to 2035 (*Reference: iNDC to UNFCCC 2015 Agreement report 2015*). On the other hand, important actions have been taken to reduce pressures on the priority vulnerable ecosystems in the south of Iraq. For example, the government declared the Central Marsh as the first Protected Area and implemented the following actions:

- 1- Several economic projects were invested in the buffer zone of the area to increase income of the local people;
- 2- Legislation on hunting control in the Marshland was issued to decrease over-hunting and illegal methodologies of fishing, such as the use of electricity.
- 3- The Mesopotamian Marshlands were nominated as a world heritage site and as multiple Ramsar sites.

However, there were no actions taken to decrease vulnerability of the coastal area and evaluate impacts from sea level rise and acidification although limited evidence suggests a recent improvement in ocean health. Prioritising the most exposed areas and enhancing national legislation are both considered good steps forward, but urgent action is required as the pressures did not reduce between 2014 and 2018, and more actions are required in the future to tackle the impacts of climate change in Iraq.

Coral reefs (refer to Figure 4-4) is one of the most vulnerable ecological sites Iraqi waters of the Arabian Gulf. Although the turbid waters of Iraq coastal territory prevented the detection of the potential presence of coral reefs in Iraqi coastal water satellite observations and joint expeditions performed by scientific scuba divers from MSC Basra (Iraq) and SDC Freiberg (Germany) carried out in September 2012 and in May 2013, revealed the existence of a true live coral reef in Iraqi coastal waters for the first time. The newly discovered reef at the mouth of the Shatt al-Arab is located in a zone of low visibility, and rapidly changing conditions (temperature and salinity) due to strong currents. These currents are triggered by tides and the significant freshwater sediment-loaded discharge by the Shatt Al-Arab (44.8 3 10 m3/a and 2700  $kg/m^3$ ). These corals are adapted to one of the most extreme coral-bearing environments on earth: the seawater temperature in this area ranges between 14 and 34°C. This exceeds the temperature tolerance of most corals, which are generally accepted to occur in waters between 18 and 28°C. A number of living stone corals as well as octocorals with several ophiuroids were observed, sponges and bivalves also but their existence can damage or destroy coral colonies. This area in Iraq has witnessed extensive historical impacts from a number of significant environmental, climatic, and human stressors. Further investigations are urged to monitor and catalogue the biodiversity within this unique turbid water tolerant coral reef community.

Military conflicts, the lack of adequate coordination and sufficient management capacity, as well as principal disharmony among littoral states endanger conservation and the survival of these corals. These valuable habitats urgently need protection, conservation, and research. Coastal waters face numerous threats, including the impact of oil and gas extraction, coastal development with inadequate marine engineering, unsustainable fishing, poor waste management and the deterioration of water quality. Protecting the coral reefs could substantially increase yields for Iraqi fisherman, as 49% of domestic fish species rely on reefs. The study authors suggest evaluating the health of the Iraqi coral reefs could be a valuable biomarker as the effects of climate change become more pronounced.

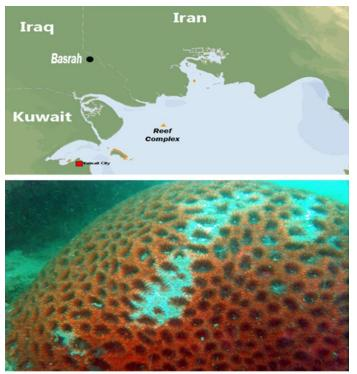
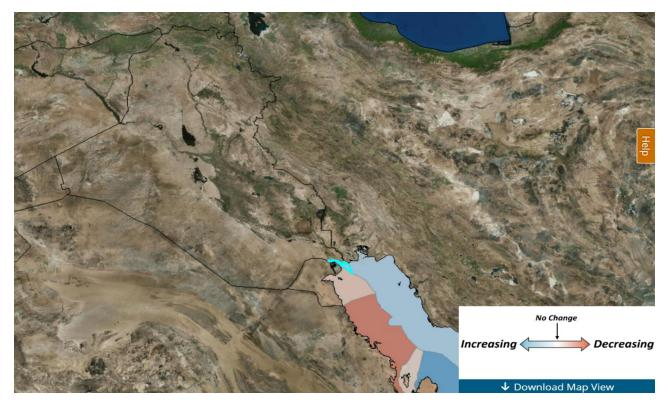


Figure 4-4 A reef complex in Iraqi waters discovered for the first time.

Top map is the base map provided by Reef Base (<u>http://www.reefbase.org</u>,) at the bottom Stony coral Platygyra pini Chevalier, showing anchor damages (width of the image: ca.1 m). (Underwater images were made by Thomas Pohl, and maps were made by Sameh W. Al-Muqdadi). <u>https://www.researchgate.net/publication/260611105 Discovery of a living coral reef in the coastal waters of Iraq</u>



*Figure 4-5 Ocean health index change for Iraqi maritime areas (source: <u>http://www.oceanhealthindex.org/</u>). The blue color indicates an increase in ocean health, but the data is only available from 2012-2016.* 

References:

- Iraq's 1st national communication to the UNFCCC 2015
- *iNDCs report*

www.moen.org/6NR/Reports

Reference: Awadh and Ahmad, 2012 <u>https://www.iasj.net/iasj?func=fulltext&aId=79816</u>



ABT 11: By 2020, at least 17 per cent of terrestrial and inland water, and 10 per cent of coastal and marine areas, especially areas of particular importance for biodiversity and ecosystem services, are conserved through effectively and equitably managed, ecologically representative and well-connected systems of Protected Areas and other

effective area-based conservation measures, and integrated into the wider landscape and seascapes

Please describe how and to what extent your country has contributed to the achievement of this Aichi Biodiversity Target and summarize the evidence used to support this description.

Iraqi's contribution to this target is reflected in the actions which contribute to NBSAP/ A.2.a and A.3.a described in sections II of this report on establishment of the National Commission for Protected Natural Sites.

There are 23 sites included in the World Protected Area database (<u>https://www.protectedplanet.net/</u>) of which five have formal legal protection. In addition, there are 17 sites (in Sec II in Table 2-7 NBSAP A.4.a) out of 19 proposed for formal protection and 82 in the KBA report (2017) which are considered prepared for nomination sites for formal protection. These natural sites are rich in biological diversity.

The area represented by the Iraq KBAs (82 sites) comprises 7% of the total area of 28,388 km<sup>2</sup> of the country and covers a variety of habitat types and thus, if all sites were formally designated, would result in 8.53% of the land area of Iraq under formal protection. (Sec II NBSAP A.4.a) explain more information on KBA sites selection with the highest threat levels.

The world database of protected areas reports five protected areas that are protected by legislation (which covers 2% of the land area of Iraq). However, the latest situation (Nov 2018) shows that there is a total of 19 Protected Areas declared by the National Committee for the declaration of protected natural sites. in cooperation with (IUCN), the Regional Office for West Asia, the MoHEnv, UN Environment, and the (GEF) These sites were selected from important biodiversity-rich areas as well as a number of endemic species of biodiversity components or availability of one or more species of threatened species and areas of the country with the highest threat levels.

# ABT 12: By 2020 the extinction of known threatened species has been prevented and their conservation status, particularly of those most in decline, has been improved and sustained.



Please describe how and to what extent your country has contributed to the achievement of this Aichi Biodiversity Target and summarize the evidence used to support this

#### description

Iraq has its own (national) updated lists of threatened species mentioned in Sec II NBSAP/A.3.b. However, reducing the risk of species extinctions requires substantial efforts to decrease threat levels, and to ensure adequate habitat protection. To design and monitor effectiveness of actions requires monitoring (and thus regular surveying) to quantify changes in populations and understanding of the relationship between threats and species. Major actions by Iraq to aid Aichi Target 12 include: (i) the identification of suitable protected areas and formal ratification of those areas (see Sec II NBSAP A.3.a); (ii) surveys across 82 Key Biodiversity Areas in Iraq; and (iii) an upward trend in research about biodiversity since the 5<sup>th</sup> National Report (as indicated by the numbers of papers on biodiversity post 2014). Based on published research, no species has been definitively documented to have gone extinct in Iraq; however, Haditha Cavefish *Caecocypris Basima* is known from just one site in western Iraq and is possibly extinct (IUCN 2018).*Refer to <u>https://archive.org/stream/biostor-115/biostor-115 divu.txt</u>)* 

#### **Conservation status of species**

1. Birds

There are 409 bird species that occur in Iraq listed on the IUCN Red List of Threatened Species (accessed on 22/11/2018). The population changes of these 409 species are grouped into four categories (numbers of each species in each category shown in parentheses): unknown (43); stable (133); decreasing (159); and increasing (74). In addition, the IUCN status of several bird species changed since the 5th National Biodiversity Report 2014 some as a result of more research. Examples include:

- a. Research on Steppe Eagle *Aquila nipalensis* in Iraq contributed in the upgrading of the species from vulnerable to endangered <sup>(a)</sup>
- b. Birdlife International (2018) has upgraded Common Pochard *Aythya farina* from least concern to vulnerable. However, the occurs across many countries and so this coupled with the lack of specific monitoring in Iraq makes it unclear how much Iraq has contributed to this change in status. Changing in the country's hunting policies, enforcement of current hunting laws/legislation and established single species action plans has only moved forward relatively slowly.
- 2. Amphibians and reptiles

There are 81 amphibian and reptile species that occur in Iraq listed on the IUCN Red List of Threatened Species (accessed on 22/11/2018). The population changes of these 81 species are grouped into four categories (numbers of each species in each category shown in parentheses): unknown (26); stable (35); decreasing (16); and increasing (2). Little information about these groups was available in the 5th National Report.

3. Mammals

There are 103 mammalian species that occur in Iraq listed on the IUCN Red List of Threatened Species (accessed on 22/11/2018). The population changes of these 103 species are grouped into four categories (numbers of each species per category shown in parentheses): unknown (35); stable (33); decreasing (29); and increasing (6). Little information about this group were available in the 5th National Report.

Recent work on this group includes a checklist of 93 mammal species of Iraq published in 2015 <sup>(b)</sup>. Since 2014, additional records of two bat species were added to Iraq: Geoffroy's Myotis *Myotis emarginatus* and Mediterranean Horseshoe Bat *Rhinolophus Euryale*, the latter is listed as Near Threatened by IUCN. This checklist is used as a milestone checklist in the conservation work of MoHEnv and Iraqi environmental institutes.

4. Fish

A total of 311 fish (23 from the class: Chondrichthyes & 288 from the class Actinopterygii) from Iraq are listed on the IUCN Red List of Threatened Species (accessed on 08/04/2019). The population changes of these species are grouped into four categories (numbers of each species in each category shown in parentheses): unknown (198); stable (61); decreasing (51); and increasing (1), A survey of fish species in the Iraqi marine waters was carried out from November 2014 to March 2018. The list included 214 species representing 75 families. The family Carangidae dominated the marine fish in Iraq, with 24 species,

followed by Haemulidae with 11 species, then Serranidae and Sparidae with nine species each, while 34 families were contained a single species only ( $^{c}$ ) · Additional information on threatened species found that the conservation status of Haditha Cave Fish *Caecocypris basimi* and Hadith Cave *Garra Typhlogarra widdowsoni* have been changed from vulnerable to critically endangered based on recent surveys (IUCN 2018).

#### **Proportion of threatened Species**

1. Birds (5% threatened in Iraq)

A total of **374** bird species native to Iraq have been assessed by the IUCN Red List of Threatened Species. A subset of **17** of these species (5%) are classed as threatened: **three** are critically endangered CR – Northern Bald Ibis *Geronticus eremita*, Slender-billed Curlew *Numenius tenuirostris*, Sociable Plover *Vanellus gregarius*; **six** are endangered EN Basra Reed Warbler *Acrocephalus griseldis*, Steppe Eagle *Aquila nipalensis*, Saker Falcon *Falco cherrug*, Egyptian Vulture *Neophron percnopterus*, White-headed Duck *Oxyura leucocephala*, Pallas's Fish-eagle *Haliaeetus leucoryphus*; and **11** are vulnerable VU, Lesser White-fronted Goose *Anser erythropus*, Eastern Imperial Eagle *Aquila heliacal*, Common Pochard *Aythya farina*, Red-breasted Goose *Branta ruficollis*, Asian Houbara Bustard *Chlamydotis macquenni*, Greater Spotted Eagle *Clanga clanga*, Marbled Teal *Marmaronetta angustirostris*, Great Bustard *Otis tarda*, European Turtle-dove *Streptopelia turtur*, Rustic Bunting *Emberiza rustica*, Socotra Cormorant *Phalacrocorax nigrogularis* - still uncertain presence in Iraq (see http://www.iucnredlist.org/). Three endemic bird taxa are confined to the dense reed beds of southern Mesopotamian marshes which are Basra Reed Warbler *Acrocephalus griseldis*, Mesopotamian Crow *Corvus cornix capellanus*, and Iraqi Little Grebe *Tachybaptus ruficollis iraquensis*.

Globally 13% (1469/11122) of bird species are threatened with extinction (https://newredlist.iucnredlist.org/about/background-history) so, the proportion of birds in Iraq is lower (at 5%) than the global figure for this class.

The number of bird species in Iraq has grown since the last assessment according to <sup>(d)</sup>, a total of 405 bird species have been recorded in Iraq. Subsequent to this checklist several more species were added to the avifauna of Iraq including: Thick-billed Lark *Rhamphocoris clotbey* <sup>(e)</sup>; Heuglin's Gull *Larus heuglini* and Steppe Gull *Larus (cachinnans) barabensis*<sup>(f)</sup> Al-Sheikhly and Al-Barazangy (2015), Lesser Spotted Eagle *Clanga pomarina*, Eastern Bonelli's Warbler *Phylloscopus orientalis*, Olive Tree Warbler *Hippolais olivetorum*, Goldcrest *Regulus regulus* <sup>(g)</sup> (Ararat, 2016), and Scrub Warbler *Scotocerca inquietavv*<sup>(i)</sup>. *These additions bring the total of recorded species in Iraq to 413 bird species*.

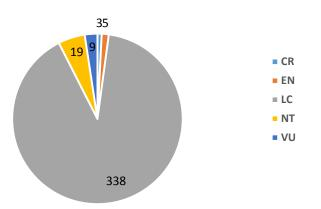


Figure 4-6 Bird species (in Iraq) assessed by the IUCN Red List of Threatened Species (data presented here downloaded on 14/09/2018).

This chart is derived from 374 native bird species linked to Iraq on the IUCN Red List. The additional 39 species that have been recorded in Iraq are not currently linked to Iraq in the IUCN Red List. 90% of those bird species assessed are of least concern with only 5% categorized as threatened and 5% as near-threatened.

2. Amphibians and Reptiles (6% threatened in Iraq)

A total of 65 species have been assessed by the IUCN Red List for Threatened Species (database accessed on 14/09/2018). Of these species two were classified as Critically Endangered - Hawksbill Turtle subspecies *Eretmochelys imbricata bissa* and Leather back Sea Turtle sub-species *Dermochelys coriacea schlegelii*; four Endangered – Euphrates Softshell Turtle *Rafetus euphraticus*, Loggerhead Sea Turtle *Caretta caretta*, Green Turtle *Chelonia mydas* and Zebra Snake *Spalerosophis microlepis*; Three Vulnerable - Olive Ridley *Lepidochelys olivacea*, Spur-thighed Tortoise *Testudo graeca ibera* and Egyptian spiny tailed lizard *Uromastyx aegyptia*. Amphibians classified threatened were: one Critically Endangered Kurdistan newt *Neurergus microspilotus*; one Vulnerable Lake Urmia Newt *Neurergus crocatus*.

Globally 25% (3336/13351) of reptiles and amphibians are listed as threatened

(<u>http://cmsdocs.s3.amazonaws.com/summarystats/2018)1\_Summary\_Status\_Page\_Documents/2018\_1\_RL\_Status\_</u> <u>Table\_3a.pdf</u> - accessed on 09/10/2018) which is far higher than the proportion of threatened species in this group found in Iraq – although note below the number of species that have yet to be assessed in Iraq.

The latest estimate of the number of species from this group found in Iraq is provided by <sup>(j)</sup>. This study reported a total of 115 species: 105 species of reptiles and 10 species of amphibians in Iraq. Thus 40 species found in Iraq have not yet been assessed in the IUCN Red List. Since this study there are new additions to the list of species recorded in Iraq. A new species *Hemidactylus kurdicus* sp. nov. was recently recorded from one locality in Qara Dag mountain in Northern Iraq (Kurdistan) <sup>(1)</sup>. Iraq has only one endemic reptile species which is the Safin leaf-toed gecko *Asaccus saffinae*.

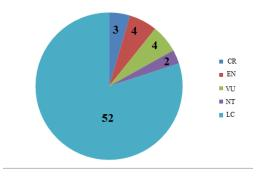


Figure 4-7 Reptile and Amphibian species (in Iraq) assessed by the IUCN Red List of Threatened Species (data presented here downloaded on 14/09/2018).

This chart is derived from 65 native species linked to Iraq on the IUCN Red List. The additional 40 species that have been recorded in Iraq are not currently linked to Iraq in the IUCN Red List. 91% of those species assessed are of least concern with only 5% categorized as threatened and 3% as near-threatened.

3. Mammals (18% threatened in Iraq)

According to <sup>(b)</sup>, there are a total of 93 mammals species recorded in Iraq, but subsequent species have been added to this list. The categories of classification for the IUCN Red List of Threatened Species is shown in Figure 4 below. Iraq has two endemic mammals' species: Long-tailed Nesokia *Nesokia bunnii* and Iraq's Smooth-coated Otter *Lutrogale perspicillata maxwellii*.

Globally 21% (1223/5792) of mammals are listed as threatened (IUCN Redaccessed on 09/10/2018) which is higher than the proportion of threatened species in this group found in Iraq.

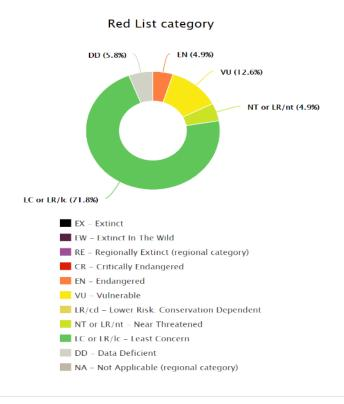


Figure 4-8 The red list categories of the 103-mammal species assessed by the IUCN Red List of Threatened Species (data presented here downloaded on 12/11/2018).

4. Fish (7% threatened in Iraq)

A total of 311 fish (23 from the class: Chondrichthyes & 288 from the class Actinopterygii) from Iraq are listed on the IUCN Red List of Threatened Species (accessed on 08/04/2019): four Critically Endangered; five Endangered; and 13 Vulnerable. Globally 14% (2323/17111) of fish species belonging to these two classes are listed as threatened (IUCN accessed on 08/04/2019) which is higher than the proportion of threatened species in this group found in Iraq.

Eleven threats were prioritized in KBA in Iraq according to their negative impacts on biodiversity mentioned in Sec II NBSAP A.4.b. The threats were categorized according to the IUCN list of threats.

References

<sup>(a)</sup>https://www.researchgate.net/publication/323594076\_Ring\_Recoveries\_from\_Steppe\_Eagles\_and\_Eastern\_Imperial\_Eagl es\_from\_the\_Russian\_and\_Kazakhstan\_Breeding\_Populations\_and\_a\_Review\_of\_Major\_Threats\_to\_Eagles\_in\_Iraq

<sup>(b)</sup>https://www.researchgate.net/publication/271726184\_First\_confirmed\_records\_of\_two\_bat\_species\_for\_Iraq\_Rhinolophu s\_euryale\_and\_Myotis\_emarginatus\_Chiroptera

(c) <u>http://jnhm.uobaghdad.edu.iq/index.php/BINHM/article/view/275</u>

<sup>(d)</sup> https://www.researchgate.net/publication/320076208\_Annotated\_Checklist\_to\_the\_Birds\_of\_Iraq

<sup>(e)</sup>https://www.researchgate.net/publication/261635035\_THE\_FIRST\_RECORD\_OF\_THE\_THICK-BILLED\_LARK\_RHAMPHOCORIS\_CLOTBEY\_BONAPARTE\_1850\_FOR\_IRAQ

(f) http://www.marineornithology.org/PDF/43\_2/43\_2\_245-248.pdf

<sup>(g)</sup>http://www.academia.edu/24237020/106Sandgrouse\_38\_2016\_First\_record\_of\_Lesser\_Spotted\_Eagle\_Clanga\_pomarina \_first\_breeding\_record\_of\_Eurasian\_Penduline\_Tit\_Remiz\_pendulinus\_and\_first\_records\_of\_Eastern\_Bonelli\_s\_Warbler\_ Phylloscopus\_orientalis\_Olive\_Tree\_Warbler\_Hippolais\_olivetorumand\_Goldcrest\_Regulus\_regulus\_for\_Iraq

<sup>(i)</sup>https://www.researchgate.net/publication/315824329\_First\_Scrub\_Warbler\_Scotocerca\_inquieta\_record\_and\_first\_breeding\_observations\_of\_Desert\_Finch\_Rhodospiza\_obsoleta\_for\_Iraq

<sup>(j)</sup>https://www.mapress.com/j/zt/article/view/zootaxa.4363.3.4

(1) https://www.ncbi.nlm.nih.gov/pubmed/29245379



ABT 13: By 2020, the genetic diversity of cultivated plants and farmed and domesticated animals and of wild relatives, including other socioeconomically as well as culturally valuable species, is maintained, and strategies have been developed and implemented for minimizing genetic erosion and safeguarding their genetic diversity.

Please describe how and to what extent your country has contributed to the achievement of this Aichi Biodiversity Target and summarize the evidence used to support this description.

MoA is responsible for management of genetic resources, both of plants and animals.

- 1. The National herbarium is one of the MoA imoportant entity, it is national museum that preserves the plant wealth in Iraq, which is collected from all governorates of Iraq through field trips and continuously during the seasons and,
- 2. The Genetic Resources Bank is one of the specialized centers for the conservation of plant genetic material. which includes most of the raw materials of the Iraqi wild and cultivated species in Iraq There are about 2815 (genetic Accession Number) in the plant gene bank, which is divided into groups as follows:

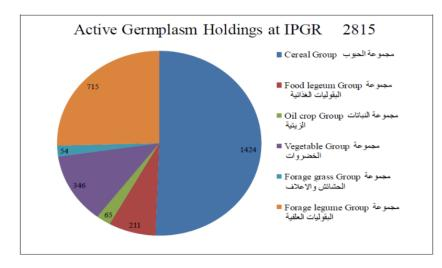
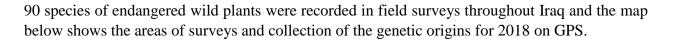


Figure 4-9: The gene bank plants with plant groups.



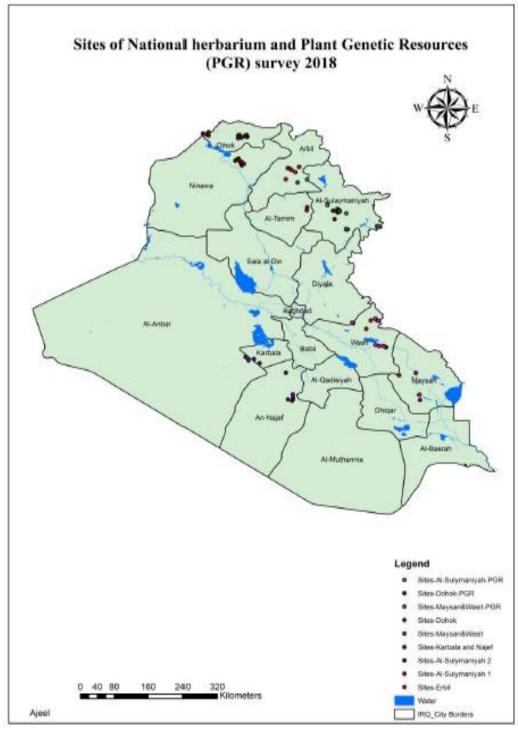


Figure 4-10 Map showed the sites of national herbarium and plant genetic resources surveys in Iraq

As for the conservation of animal genetic resources, there is no significant progress. However, the MoA / Department of Animal Resources / Genetic Resources Department seeks to preserve these resources for the country through the follow-up of global activities and in accordance with biotechnology. A section has been established to identify these animals in terms of morphological and genetic descriptions. Iraq also seeks to conserve the animal genetic resources of the Iraqi animals (e.g. semen, eggs, embryos, body cells) in order to preserve local breeds with their entire genes and return them to the environment in cases of severe threat.

- 3. A national consultative committee for animal genetic resources was established under in MoA with relevant bodies (environment, science and technology, higher education and scientific research). The committee worked on drafting a law for conservation, conservation and circulation of animal genetic resources for the purpose of organizing, collecting, preserving, maintaining and exchanging animal genetic resources, heritage knowledge and related practices and their sustainable use as the strategic repository for the diversity of animal genetic resources in Iraq and protecting them from extinction and loss. The draft is under review and approval by the Council of Ministers for transmission to the Iraqi Council of Representatives. Iraq has a wide variety of livestock for various farm animals (numbers of brackets indicate numbers in Iraq): cattle (170810), buffalo (22238), goats (12515), sheep (208111), camels (2542) , based on 2018 statisctical information. There are four local breeds of cattle with two local-hybrids and four local breeds of sheep, and also four local breeds of goat and two breeds of camel.
- 4. National committee for the registration and certification of plant species of vegetables and grains crops, which culminated in the completion of the Law on registration, adoption and protection of plant species No. 15 of 2013, this committee adopted a scientific approach for the evaluation and documentation of the agricultural species produced in Iraq and published (The database of species and agricultural hybrids) on the website of the MoA (<u>www.zeraa.gov.iq</u>). The database in 2014 included 823 plants: 398 (certified), 142 (certified and registered), 112 (already used by farmers) and 11 (registered only).
- 5. The quality control and seed control programmes have supported by 'Seed Inspection and Certification' Department. This department is the specialized technical agency for the seed program and the competent seed quality control system. The seed programme is based on the regulations and instructions of the International Seed Testing and Certification Association (International Rules for Seed Testing ISTA, 2019), (refer to https://www.seedtest.org/en/international-rules).
- 6. In the area of import control, central laboratories for physical, chemical and genetic seed testing were established in Baghdad, which is affiliated to the Seed Inspection and Certification Department through the DNA Project. The DNA project aims to develop the genetic identification of Iraqi varieties and to detect the genetic modification of crops and seeds. In addition MoA also works to prevent the entry of these genetically modified plants (GMO) into Iraq and prevent their circulation within Iraqi markets.

#### Websites

Registration, adoption and protection of plant species law No. 15 of 2013. www.moen.org/6NR/legislation



ABT 14: By 2020, ecosystems that provide essential services, including services related to water, and contribute to health, livelihoods and wellbeing, are restored and safeguarded, taking into account the needs of women, indigenous and local communities, and the poor and vulnerable.

## Please describe how and to what extent your country has contributed to the achievement of this Aichi Biodiversity Target and summarize the evidence used to support this description.

Ecosystem services are essential for human life, for example, by providing nutritious food and clean water, ensuring healthy lives for humans and a safe environment, supporting the pollination of crops and soil formation, providing recreational, cultural and spiritual benefits., these assets are not adequately accounted for economic policy, which means there is insufficient investment in their protection and management.

Most ecosystem services that provide important services to Iraq from the terrestrial and marine ecosystems were identified in Table 7 of the NBSAP (2015-2020). An inventory of these ecosystem services was updated (refer to Sec II NBSAP/A.2.g), the current status of ecosystem in Iraq with reference to their main biodiversity values and threatened state are mentioned in Table 4-3 below, the services of the freshwater zones (the Upper Tigris and Euphrates regions and the areas below the Tigris and the Euphrates) have, so far, not been evaluated.

	Ecosystem	Threatened level based on NBSAP	Main Biodiversity Values	Current state evaluated by WWF
1	Tigris -Euphrates alluvial Salt Marsh	At risk	-Most important fresh-water system of the region -Migratory birds from Eurasia -Spawning fish from the Gulf -Endemic species -Traditional knowledge	Critical/Endangered
2	Arabian Desert and East Sahero-Arabian Xeric Shrublands	Partial risk	-Unique plant species -Important bird and mammal species -Endangered species -Endangered species -Medicinal plants	Critical/Endangered
3	Mesopotamian Shrub Desert	Partial risk	-Migratory birds from Eurasia -Endangered species -Rangeland value for local livelihoods	Vulnerable
4	Middle East Steppe	Partial risk	-Migratory birds from Eurasia - Endemic species -Rangeland value for local livelihoods	Vulnerable
5	Zagros mountains forest Steppe	Partial risk	-Forest ecosystems and rich flora diversity -Migratory species -Endemic species -Endangered species -Natural cave systems	Critical/Endangered
6	Somali /Arabian maritime coasts	At risk	-Support of marine life - Presence of a recently discovered Coral reef in the territorial waters of Iraq -Fishery resource for local livelihoods	Critical/Endangered

*Table 4-3 Ecosystems of Iraq and their current status* as assessed by the NBSAP and the World-Wide Fund for Nature (*WWF - https://www.worldwildlife.org*) and for marine areas by The Nature Conservancy organization (<u>https://www.nature.org</u>).

In Iraq the fastest declining ecosystem is the Tigris -Euphrates alluvial Salt Marsh, that area subject to the most immediate threat (in terrestrial ecosystems), and the associated freshwater areas (Upper Tigris and Euphrates regions and areas below the Tigris and Euphrates), which, although not formally assessed, are affected by the lack of water resources and drought. Terrestrial ecosystems and the marine coastal environment are exposed to a proliferation of alien and invasive species (refer to Sec II NBSAP A.4.h).

All major terrestrial and aquatic ecosystems and marine coastal environments in Iraq contain major areas of biodiversity including threatened and endemic species. The protected area network in Iraq needs to be expanded to protect these areas (refer to Sec II NBSAP A.3.a). Large parts of these ecosystems in Iraq still need to be assessed in terms of their importance to biodiversity.

There are wide range of potential drivers that caused loss of ecosystem services, but some of the strongest causes are likely to be:

- Climate change (impact on crop production, drought, threat to biodiversity).
- Increased use of land management practices linked to excessive cultivation.
- Pollution impacting on air, water and lands of the ecosystems.
- Loss of natural habitats.

- Increased desertification.
- Lack of awareness of the value of ecosystem services provided by biodiversity and the natural world to the economy.
- Lack of available financial resources to implement the plans on protecting ecosystems.
- Reductions in water resources for many parts of Iraq caused by upstream water management (e.g. dams)
- Wars and conflicts with their impacts on the infrastructure services (like the damage in water and sanitation systems), population stability (e.g. quality of life and sources of livelihood).

Another major threat to many areas comes from military impacts, especially in areas that have been subjected to security deterioration in recent years (e.g. Kirkuk, Diyala, Mosul and Anbar).

An example of the impact of Iraqi conflict in 2014 on loss of ecosystem services:

### Agricultural damage and loss assessment across six of Iraq's 18 governorates – Anbar, Babil, Diyala, Ninewa, Salah al-Din and Wassit (FAO assessment, December 2016 - January 2017)

The Iraqi population remains extremely vulnerable, especially in liberated and ongoing conflict areas. Areas that have been liberated, or are experiencing ongoing conflict, have suffered the most, with wheat and barley production losses amounting to as much as 75 to 80 percent. Ninawa governorate produced virtually no grain or other foods due to destroyed crops and continued problems with insecurity, theft, looting and unexploded ordinances. A significant number of livestock were lost, dead or injured due to the conflict. On average, as much as three-quarters of cattle, sheep, goats and buffalo were lost, although in some areas this figure reached as high as 85 to 95 percent. Poultry losses were significant in all areas; in some cases, flock sizes numbering in the hundreds fell to virtually zero. Ongoing conflict areas have been hit the fisheries and aquaculture the hardest. In some areas, about 20 percent of men were engaged in the sector, compared with only two to six percent now. Fish Production losses were attributed to the high cost of fish feed and insufficient access to boats, fuel, gear, equipment and shops to purchase inputs such as lime, feed, seed and Fingerlings.

\*87 percent of the households in assessed communities were engaged in agricultural and related activities prior to the crisis

\*Some75 percent of farmers relied on crop production for their income prior to the crisis

\*Livestock represented one-third of the total value of agricultural production in Iraq prior to the crisis

\* Since 2014, engagement in fisheries and aquaculture has fallen by 50 to 75 percent.

http://www.fao.org/emergencies/resources/documents/resources-detail/en/c/1036368/



ABT 15: By 2020, ecosystem resilience and the contribution of biodiversity to carbon stocks has been enhanced, through conservation and restoration, including restoration of at least 15 per cent of degraded ecosystems, thereby contributing to climate change mitigation and adaptation and to combating desertification.

Please describe how and to what extent your country has contributed to the achievement of this Aichi Biodiversity Target and summarize the evidence used to support this description.

Deforestation, wetland drainage, overgrazing of grasslands and other types of habitat degradation lead to increased emissions of carbon dioxide, methane and other greenhouse gases, and to increase vulnerability to the impacts of climate change. Restoring degraded ecosystems can simultaneously increase carbon sequestration, improve climate resilience, and restore essential ecosystem services and safeguard biodiversity.

Government of Iraq undertook an action in marshland restoration, 50% of the marshland area was reflooded between 2003 and 2018 (an area of c5000km<sup>2</sup>) by the Iraqi government. This dramatically increased both biodiversity and the ecosystem services they provide, and a wider suite of services provided by the natural environment (such as provisioning services from the use of reeds by the Marsh Arabs). In addition, the rehabilitation enhanced resilience and carbon stocks of the area. Although, these efforts provided a good storage for carbon and thus contributes to climate change mitigation and adaptation. However, no precise calculation of CO<sub>2</sub> reduction provided has yet been calculated. The government of Iraq has undertaken several measures to protect this area and the restoration achievements between 2014-2018 are as follows:

- 1. Protecting the Iraqi Marshes as a World Heritage Site (listed in July 2016) is one way to increase ecosystem resilience. Carbon storage value of the Iraqi Marshes not yet calculated but likely to be substantial.
- 2. Preparation of the draft regulations on ecotourism in natural sites and World Heritage properties.
- 3. The declaration of the Natural Reserves System No. 2 of 2014, which was followed by the nomination of several sites to declare them as natural reserves (e.g. see 16 nature reserves listed on the <u>https://www.protectedplanet.net/country/IQ</u> some of these sites are already designated and others are in the process of formal ratification, Sec II NBSAP/A.3.a).
- 4. The preparation of programmes for environmental awareness of the importance of conservation of nature reserves as well as coordination with local stakeholders for the management of sites is needed as the areas now belong to the government (such activities can involve compensation for locals).
- 5. Iraq accedes to the Convention on the Regulation of International Trade in Endangered Species (in 2014) in order to ensure that endangered species are not depleted or affected.
- 6. Setting instructions on hunting and fishing in the Marshlands No. 2 of 2017.

Deforestation is a serious challenge as forest in KRG is the largest forests area in Iraq. Threats are identified in Sec I /NBT7 as well as desertification (refer Sec II NBSAP A.3.c). Measures have been

undertaken to combat desertification through fixation of sand dune and the development of vegetation cover/forests, but still estimation of  $CO_2$  stocks is unknown.

Iraq has a solid base of legislation on land and water use, protection of natural resources like forest in federal government as well as in KRG preventing agriculture lands exploitation and logging. Awareness by farmers and local communities have been raised about the risks of overgrazing, logging, using unsustainable farming practices in irrigation and drainage,



ATB 16: By 2015, the Nagoya Protocol on Access to Genetic Resources and the Fair and Equitable Sharing of Benefits Arising from their Utilization is in force and operational, consistent with national legislation

Please describe how and to what extent your country has contributed to the achievement of this Aichi Biodiversity Target and summarize the evidence used to support this description.

Iraq continues to adhere to the Nagoya Protocol because there are number of challenges, items and obligations that cannot be met now, including the need to build the capacity of staff on establishment of a gene bank, preparation of a solid database of the genetic resources of all species (e.g. plants and animals). Iraq (represented by the MoG) seeks to protect the genetic resources, which is one of the most important pillars of the agricultural sector in both animals and plants, through several measures, including:

- Accession to the International Treaty on Plant Genetic Resources for Food and Agriculture in accordance with Law No. 38 of 2012;
- Issuing the Agricultural Quarantine Law No. 76 of 2012;
- Issuing a law to register, approve and protect plant species No. 15 of 2013;
- Issuing annual reports on agricultural species through a National Committee for the registration, certification and protection of agricultural species;
- Issuing a database of the original agricultural species.

References

-Accession to the International Treaty on Plant Genetic Resources for Food and Agriculture in accordance with Law No. 38 of 2012

-Quarantine Law No. 76 of 2012

-Law to register, approve and protect plant species No. 15 of 2013 <u>www.moen.org</u>/6NR/Legislation



ABT 17: By 2015 each Party has developed, adopted as a policy instrument, and has commenced implementing an effective, participatory and updated national biodiversity strategy and action plan.

Please describe how and to what extent your country has contributed to the achievement of this Aichi Biodiversity Target and summarize the evidence used to support this description.

Iraq has prepared the NBSAP (2015-2020) under Cabinet Resolution No. 298 in 2015.

In addition, there are a set of strategies and action plans that deal with the objectives of Aichi Biodiversity targets including:

- NESAP and the Executive Action Plan for the period 2013-2017.
- Strategy of water and land resources management in Iraq (2015-2035).
- Strategic plan for MoG (2015-2025).
- NSPE (2018-2022).
- NDP (2018-2022).
- (INES).
- INC to the UNFCCC.
- National Action Program to Combat Desertification, in line with the International Convention to Combat Desertification and the 10 the Strategic Plan of the Convention, 2008-2018.

There is no regional strategy or sub national strategy for biodiversity in Iraq. However, there is a NBSAP (2015-2020) that has been prepared and the plan of action has been approved by MoHEnv and the Council of Ministers.

Through the implementation this national strategy programmes, in cooperation with relevant ministries and entities, awareness of the importance and sustainable use of biodiversity will be promoted. These programmes aim to promote environmental conservation and resource protection to push these issues up the national, and local, agendas.

NBSAPs are the key instrument for translating the CBD into national action. Article 26 of the Convention requires countries to prepare a national biodiversity strategy that reflects how a country intends to fulfil the objectives of the Convention. The process of revising the current NBSAP should involve all relevant stakeholders, should be a dynamic process that allows Iraq to identify priorities and establish plans that are consistent with Iraq national goals, and should be fully incorporated into national and sectoral development plans and strategies. In order to achieve this target, Iraq needs to assess how well the existing NBSAP addresses: existing conditions, trends and national targets; key constraints and opportunities in sustainable use, conservation and benefits sharing of biodiversity. Thus there is a need to develop specific strategies and action plans; develop a prioritized work plan; adopt the NBSAP as a national instrument; and begin implementation.

References NBSAP (2015-2020).pdf NESAP (2013-2017).pdf National Program to Combat Desertification.pdf <u>www.moen.org</u>/6NR/Strategies and plans INC <u>www.moen.org</u>/6NR/Reports

NSPE <u>https://mop.gov.iq/en/page/view/details?id=88</u>

INES

http://documents.worldbank.org/curated/en/406941467995791680/Integrated-National-Energy-Strategy-INES-final-report



ABT 18: By 2020, the traditional knowledge, innovations and practices of indigenous and local communities relevant for the conservation and sustainable use of biodiversity, and their customary use of biological resources, are respected, subject to national legislation and relevant

international obligations, and fully integrated and reflected in the implementation of the Convention with the full and effective participation of indigenous and local communities, at all relevant levels.

## Please describe how and to what extent your country has contributed to the achievement of this Aichi Biodiversity Target and summarize the evidence used to support this description.

There is limited progress in this target except for a few surveys completed in some provinces in Iraq (refer to Sec II NBSAP A.1.h). In addition, a few research articles have been published which discussed the importance of TK. Participation by locals was limited to some provinces in the south and north of Iraq and was unilaterally to benefit from natural resources without working on the development of programmes to conserve and sustain them.

Marshland ecosystem is conserved and sustained as "Iraqi Marshland" which has high natural values that have been designated to be included in the World Heritage List. This area is one of the most important areas that have maintained the natural pattern of a population lifestyle that extends to thousands of years.

A study in 2015 showed a decline of traditional ecological knowledge (TEK) in an important cultural area in the marshlands of Iraq. The study demonstrated that dehydration of the marsh has resulted in a decrease in TEK and traditional resource management by Marsh Arab women, leaving few opportunities to engage in traditional activities. TEK provides great cultural significance and socioeconomic benefits to Marsh Arab women and their families. While some TEK is still utilized today, most traditional knowledge is being lost due to lack of application. A clear example of this is that there are no longer traditional uses of medicinal plants by women. Other traditional ecological practices that are at particular risk include: rhythms of seasonal reed harvest and use, handicraft construction and sale from reeds, water buffalo husbandry and dairy production, and agricultural production. It may take only one generation for these practices to be forgotten. Traditional activities are important to the local economy and have brought in more than \$7.3 million per annum (Maltby 1994, Nicholson and Clark 2002). The major indigenous economic activities conducted by Marsh Arab families are fishing; raising water buffalo; collecting and processing reeds for buffalo fodder and home construction; and creating and selling handicrafts such as reed mats, baskets, fans, and pigeon houses to derive a livelihood. Ancient Mesopotamians used a wide variety of plants a range of medicinal, culinary, and magical uses (Potts1997). In modern Mesopotamia, Marsh Arab also used plants from the marshes for medicinal and healing purposes.

#### https://www.tandfonline.com/doi/abs/10.1002/ehs2.1207

Raising awareness within marshland communities about the need for achieving a balance between preserving the exceptional ecological value of the marshlands as an ecosystem of global importance, and

the sustainable and equitable use of natural resources. The communities were exposed to the concept of sustainable ecotourism which can open opportunities for marketing of environmentally-friendly products from the marshlands based on local artisanal crafts, creating jobs and opportunities for supporting Marshland-based livelihoods.

Economic recovery in this region was an outcome of this initiative through:

- Opening of marketing outlets for sale of dairy products;
- Offering eco-tourism services based on traditional crafts, and reviving local food;
- Creating Jobs with a particular focus on women as producers and artisans.

Figure 4-11 Poster on successful story for raising awareness of Arab Marshes on the value of designation of their region in the World Heritage List, submitted by Iraqi delegation in COP14 / Sharm Al Sheikh (2018)







ABT 19: By 2020, knowledge, the science base and technologies relating to biodiversity, its values functioning, status and trends, and the consequences of its loss, are improved, widely shared and transferred, and applied.

Please describe how and to what extent your country has contributed to the achievement of this Aichi Biodiversity Target and summarize the evidence used to support this description.

Information and understanding are essential for managing and conserving biodiversity. Iraqi information on biodiversity is growing through efforts to incorporate relevant information from multiple stakeholders, through coordination with research centers, scientific universities and civil society organizations specialized in the protection of nature. This collaboration includes the involvement of local communities to update databases, establish websites for sharing information, research, field surveys are conducted jointly to update biodiversity status, assessing change and damage and loss.



ABT 20: By 2020, at the latest, the mobilization of financial resources for effectively implementing the Strategic Plan 2011-2020 from all sources and accordance with the consolidated and agreed process in the Strategy for Resource Mobilization should increase substantially from the current levels. This target will be subject to changes contingent to

resources needs assessments to be developed and reported by Parties.

Please describe how and to what extent your country has contributed to the achievement of this Aichi Biodiversity Target and summarize the evidence used to support this description.

MoHEnv has addressed resource mobilization to highlight critical needs and a general set of actions in order to set the national framework for enhancing international financial flows and domestic funding for the NBSAP in the 5-year period 2015-2020. (refer to *http://www.biodiv.be/iraq*).

However, the progress of Iraq is still very limited, and the mechanism for evaluating the financial needs for implementation of biodiversity policies and plans has not developed yet. There is no special budget allocated for NBSAP implementation, mainly because Iraq faced an economic crisis after 2015 with low international oil prices and a poorly diversified economy, vulnerable security situation and political instability. These factors continue to slow economic growth and divert government expenditures for social and economic services to defence against terror, thus negatively affecting annual budget allocations from relevant ministries.

The ministries at central, regional and local levels have contributed (in kind) through the coverage of surveys/missions by providing site teams (e.g. salaries and other logistic expenses). Some ministries have

their own funds (for example environment fund in MOHEnv) that has been used to finance actionsABT using fines and taxes collected as a result of transgressions of Environmental Laws.

External funds from donors or global facilities like GEF, adaptation fund, contribute to support countries including Iraq on projects concerned with biodiversity issues. Refer to Sec I NBT 23 which describes the number of funded projects with specific information of the objectives, period of implementation and the allocated budget.

#### Linkages of Biodiversity Targets with SDGs

#### Government of Iraq's measures to implement Agenda 2030 for Sustainable Development

The Government has made efforts to integrate the SDGs into the National Development Plan (2018-2022), based in four sectors: economic, social, environmental and governance.

The Ministry of Planning has sought to create the necessary frameworks to coordinate with all stakeholders in Iraq to integrate the sustainable development agenda 2030 with national plans and strategies through the National Committee on Sustainable Development



(NCSD) headed by Minister of Planning is mandated to monitor Progress on the SDGs and prepare national reports on this progress, to be submitted to a high level following up group for their consideration and guidance. A number of specialized technical committees (including Technical committee on Environmental Sustainability) have been put in place to support the NCSD including those in the following areas: 1) Poverty reduction (Goals 1, 2 and 10); 2) Environmental sustainability (Goals 6, 13, 14, and 15); 3) The Green Economy (Goals 7, 8, 9, 12, and 17); 4) Cities and human settlements (Goal 11); 5) Human development (Goals 4 and 5); 6) Population and development (Goal 3); 7) Awareness raising; 8) Good governance (Goal 16); and 9) Statistics and information.

The NCSD is also supported by committees on Sustainable Development in each governorate (GSDG); these committees monitor progress on the SDGs at the governorate level.

The 2030 Agenda for Sustainable Development, the SDGs and the Paris Agreement on Climate Change, Sendia Framework on Disaster Risk Reduction all highlight that for development to be sustainable, it must be resilient to increase complex environment and climate risk. In response, there are a number of goals under the SDGs that together form a scaled-up risk-informed and environmentally sustainable:

- SDG 2 End hunger achieve food security and improve nutrition and promote sustainable agriculture.
- SDG 6 Ensure availability and sustainable management of water and sanitation for all.
- SDG 7 Ensure Access to Affordable, Reliable, Sustainable and Modern Energy for all.
- SDG 11 Make cities and human settlements inclusive, safe, resilient and sustainable.
- SDG 12 Ensure sustainable consumption and production patterns.
- SDG 13 Take urgent action to combat climate change.
- SDG 14 Conserve and sustainably use the oceans, seas and marine resources for sustainable development.

SDG 15 Protect, restore and promote sustainable use of terrestrial ecosystems, sustainably manage forests, combat desertification, and halt and reverse land degradation and halt biodiversity loss.

Altogether, these "Green SDGs" along the other SDGs represent a comprehensive and integrated approach with major breakthrough and shift in the development agenda. As the works now moves to the SDG implementation agenda, a key focus is on bottom -up local solutions. this holds importance for Iraq, which faces of serious climate and environmental risks to the sustainability of its development.

The Technical Committee on Environmental Sustainability in a workshop organized and facilitated by UNDP, reviewed priorities and challenges related to the implementation and monitoring of selected 'green' sustainable development goals in Iraq. Mapping the institutional responsibilities for the implementation of the goals across various Ministries was undertaken. Sustainable development objectives 6, 7, 13 and 15 were identified as priority areas of concern while sustainable development objectives 2, 12 and 14 were identified as secondary priority levels. The committee also set indicators for Iraq based on the implementation framework of the environmental dimension of SDGs in the Arab Region which was adopted by League of Arab States on Sep 2017. The technical committee identifies baselines with initial mapping of interactions and synergies between environmental SDGs and other relevant SDGs. The spotlight was focused on challenges and capacity gaps faced, major challenges of biodiversity mainstreaming and monitoring challenges including lack of data for some indicators. It was also noted that there was a limited capacity for environmental data analysis and reporting for monitoring purposes and use by decision makers and a limited capacity to coordinate the implementation of environmental SDGs and to integrate environmental concerns across sector plans. The findings of the workshop provided a foundation toacilitate implementation of the environmental SDGs and prepare for environmental SDG reporting for Iraq.

#### Linkage between the National Biodiversity Targets, Aichi Targets and the SDGs

The National Biodiversity Targets derived from Aichi Targets including the actions associated with these

Aichi	National Biodiversity Targets	Primary	Secondary SDG	SDGs related Targets
Targets		SDGs	•	
ABT 1	National Target 1: By 2020,	SDG 4	SDG 4: Ensure	Target 4.7: By 2030, ensure that
Awareness	25% of urban and rural people	Quality	inclusive and	all learners acquire the
of	have awareness of the status of	Education	equitable quality	knowledge and skills needed to
biodiversity	biodiversity, its benefits for		education and	promote sustainable
increased	people, the pressures that affect		promote lifelong	development, including, among
	it, and the actions they can take		learning	others, through education for
	for its conservation and		opportunities for all	sustainable development and
	sustainable use.			sustainable lifestyles, human
				rights, gender equality,
	National Target 2: By 2020,			promotion of a culture of peace
	50% of policy makers and			and non-violence, global
	planners have awareness of the			citizenship and appreciation of
	status of biodiversity, its			cultural diversity and of
	benefits for people, the			culture's contribution to
	pressures that affect it, and the			sustainable development
	actions they can take for its conservation and sustainable			
	use.			
	National Target 3: By the end of			
	2015, a national survey of tools			
	used for public awareness of			
	biodiversity is completed.			
	r i j i i i <u>r</u> i i i i	SDG 12	SDG 12: Ensure	Target 12.8: By 2030, ensure
	National target 4: By 2020 the	Responsible	sustainable	that people everywhere have the
	use of tools (films, publications,	Consumption	consumption and	relevant information and
	educational programmes,	and	production patterns.	awareness for sustainable
	guidance materials, and	Production		development and lifestyles in
	training) for raising awareness			harmony with nature
	of biodiversity is improved with			
	locally defined, area based and			
	targeted awareness programs			
	(e.g. governorate level).			

related to the SDGs are presented in the Table below.

Aichi Targets	National Biodiversity Targets	Primary SDGs	Secondary SDG	National Biodiversity Targets
Aichi Target 5 Habitat loss	National Target 5: By the end of 2020, produce a GIS database of the extent, condition and protection status of the natural semi- natural and human modified habitats of Iraq has been developed.	SDG 6 Clean water and sanitation	SDG 6. Ensure availability and sustainable management of water and sanitation for all.	Target 6.6: By 2020, protect and restore water-related ecosystems, including mountains, forests, wetlands, rivers, aquifers and lakes
	National Target 6: "By the end of 2020, the reasons for loss and degradation of each of the natural semi- natural and human modified habitats of Iraq	SDG 14 Life below water	SDG 14: Conserve and sustainably use the oceans, seas and marine resources for sustainable development .	Target 14.5: By 2020, conserve at least 10% of coastal and marine areas, consistent with national and international law and based on the best available scientific information.
	have been identified to inform conservation actions.	SDG 13	SDG 13. Take urgent action to combat climate Change.	Target 13.2: Integrate climate change measures into national policies, strategies and planning
	National target 7: By the end of 2016, major pressures on forest ecosystems have been identified and studied.			Target 13.3: Improve education, awareness-raising and human and institutional capacity on climate change mitigation, adaptation, impact reduction and early warning
	National Target 8: By the end of 2020 legislation has been enacted to address major pressures on forest ecosystems and their local species and to promote their sustainable management, restoration and	SDG 15 Life on Land	SDG 15. Protect, restore and promote sustainable use of terrestrial ecosystems, sustainably manage forests, combat desertification, and halt and reverse land degradation and halt biodiversity loss.	Target 15.1: By 2020, ensure the conservation, restoration and sustainable use of terrestrial and inland freshwater ecosystems and their services, in particular forests, wetlands, mountains and drylands, in line with obligations under international agreements.
	conservation. National Target 9: By the end of 2020, about 1,000 square km of desertified shrub land and grassland have been restored.			Target 15.2: By 2020, promote the implementation of sustainable management of all types of forests, halt deforestation, restore degraded forests and substantially increase afforestation and reforestation globally.
				Target 15.3: By 2030, combat desertification, restore degraded land and soil, including land affected by desertification, drought and floods, and strive to achieve a land degradation-neutral world.
				Target 15.5: Take urgent and significant action to reduce the degradation of natural habitats,

	halt the loss of biodiversity and, by 2020, protect and prevent the extinction of threatened species

Aichi	National Biodiversity	Primary	Secondary SDG	National Biodiversity Targets
TargetsAichiTarget 8Pollutionreduced.	TargetsNational Target 10: By theend of 2016, a nationalmonitoring programme isestablishedforidentification of the mainsources and diffusion paths	SDGsSDG3Goodhealthandbeing.	SDG 3: Ensure healthy lives and promote well-being for all at all ages.	Target 3.9: By 2030, substantially reduce the number of deaths and illnesses from hazardous chemicals and air, water and soil pollution and contamination
	of chemical and physical pollutants in the natural ecosystems and the effects of pollution on natural ecosystems. National target 11: By the end of 2018 environmental standards are issued and enforced for prevention and	SDG 6 Clean water and sanitation	SDG 6. Ensure availability and sustainable management of water and sanitation for all.	Target 6.3: By 2030, improve water quality by reducing pollution, eliminating dumping and minimizing release of hazardous chemicals and materials, halving the proportion of untreated wastewater and substantially increasing recycling and safe reuse globally.
	control of priority pollutants in the natural ecosystems (not altered by human intervention).	SDG 9 Industry, innovation, and infrastructure.	SDG 9: Build resilient infrastructure, promote inclusive and sustainable industrialization and foster innovation.	Target 9.4: By 2030, upgrade infrastructure and retrofit industries to make them sustainable, with increased resource-use efficiency and greater adoption of clean and environmentally sound technologies and industrial processes, with all countries taking action in accordance with their respective capabilities.

Aichi	National Biodiversity	Primary	Secondary SDG	National Biodiversity Targets
Targets	Targets	SDGs	Secondary SDC	Turionar Diodiversity Turgets
Aichi	National Target 12: By the	SDG 6	SDG 6: Ensure the	Target 6.6 By 2020, protect and
Target 11	end of 2014, a regulation is	Clean water	availability and	restore water-related ecosystems,
Protected	issued for the	and sanitation	sustainable management	including mountains, forests,
Areas	establishment of protected		of water and sanitation	wetlands, rivers, aquifers and lakes.
	areas in Iraq.		for all.	
		SDG 8	SDG 8: Promote	Target 8.9 :By 2030, devise and
	National Target 13: By the	Decent work	sustained, inclusive and	implement policies to promote
	end of 2014, at least three	and economic	sustainable economic	sustainable tourism that creates jobs
	training workshops on	growth	growth, full and	and promotes local culture and
	protected areas		productive employment	products.
	.management have been		and decent work for all.	
	conducted.	SDG 11	SDG 11: Make cities and	Target 11.4 Strengthen efforts to
		Sustainable	human settlements	protect and safeguard the world's
	National Target 14: By the	cities and	inclusive, safe, resilient	cultural and natural heritage.
	end of 2016 a study and	communities	and sustainable.	

GIS maps of the most sensitive habitats (i.e. under high level of threats and containing high numbers of globally threatened species) have been developed. National Target 15: By the end of 2020, ten new protected areas have been gazetted and established.	SDG 14 Life below water	SDG 14: Conserve and sustainably use the oceans, seas and marine resources for sustainable development.	Target 14.2 By 2020, sustainably manage and protect marine and coastal ecosystems to avoid significant adverse impacts, including by strengthening their resilience, and take action for their restoration in order to achieve healthy and productive oceans. Target 14.5 By 2020, conserve at least 10% of coastal and marine areas, consistent with national and international law and based on the best available scientific
	SDG 15 Life on Land	SDG 15: Protect, restore and promote sustainable use of terrestrial ecosystems, sustainably manage forests, combat desertification and halt and reverse land degradation and halt biodiversity loss.	information. Target 15.1 By 2020, ensure the conservation, restoration and sustainable use of terrestrial and inland freshwater ecosystems and their services, in particular forests, wetlands, mountains and drylands, in line with obligations under international agreements. Target 15.4 By 2030, ensure the conservation of mountain ecosystems, including their biodiversity, in order to enhance their capacity to provide benefits that are essential for sustainable development.

Aichi Targets	National Biodiversity Targets	Primary SDGs	Secondary SDG	National Biodiversity Targets
Aichi Target 14 Ecosystem services	National Target 16: By the end of 2016, a national assessment is published of the state of provisioning, regulating and cultural services supplied by natural ecosystems and their importance for rural and urban people and on management options to be developed for the sustainable supply of	SDG 1 No poverty	SDG 1: End poverty in all its forms everywhere .	Target 1.4: By 2030, ensure that all men and women, in particular the poor and the vulnerable, have equal rights to economic resources, as well as access to basic services, ownership and control over land and other forms of property, inheritance, natural resources, appropriate new technology and financial services, including microfinance
	ecosystem services. National Target 17: By the end of 2018 a national strategy/sub-national strategy are established for			Target 1.5: By 2030, build the resilience of the poor and those in vulnerable situations and reduce their exposure and vulnerability to climate-related extreme events and other economic, social and

the sustainable management of ecosystems to supply important ecosystem services for rural and urban people.	SDG 6 Clean water and sanitation	SDG 6: Ensure the availability and sustainable management of water and sanitation for all	environmental shocks and disasters. Target 6.1: By 2030, achieve universal and equitable access to safe and affordable drinking water for all
	SDG 8 Decent work and economic growth	SDG 8: Promote sustained, inclusive and sustainable economic growth, full and productive employment and decent work for all.	Target 8.4: Improve progressively, through 2030, global resource efficiency in consumption and production and endeavor to decouple economic growth from environmental degradation, in accordance with the 10-year framework of programmes on sustainable consumption and production, with developed countries taking the lead.
	SDG 14 Life below water	SDG 14: Conserve and sustainably use the oceans, seas and marine resources for sustainable development	Target 14.7: By 2030, increase the economic benefits to small island developing states and least developed countries from the sustainable use of marine resources, including through sustainable management of fisheries, aquaculture and tourism.
	SDG 15 Life on Land	SDG 15: Protect, restore and promote sustainable use of terrestrial ecosystems, sustainably manage forests, combat desertification and halt and reverse land degradation and halt biodiversity loss.	Target 15.9: By 2020, integrate ecosystem and biodiversity values into national and local planning, development processes, poverty reduction strategies and accounts.

Aichi Targets	National Biodiversity Targets	Primary SDGs	Secondary SDG	National Biodiversity Targets
Aichi Biodiversity Target 9: Invasive alien species prevented and controlled.	National target 18: By the end of 2017, legislation is enacted to control the introduction and diffusion. of non-native species into the natural environment. National target 19 :By the end of 2020 the list of invasive species of Iraq and their impacts and invasion pathways have been published.	SDG 15 Life on Land	SDG 15: Protect, restore and promote sustainable use of terrestrial ecosystems, sustainably manage forests, combat desertification and halt and reverse land degradation and halt biodiversity loss.	Target :15.8 By 2020, introduce measures to prevent the introduction and significantly reduce the impact of invasive alien species on land and water ecosystems and control or eradicate the priority species.

Aichi Targets	National Biodiversity Targets	Primary SDGs	Secondary SDG	National Biodiversity Targets
Aichi Biodiversity Target 12: Reducing risk of extinction	National Targets 20: By the end of 2020 the list of threatened species of Iraq has been published and an action plan for the conservation of priority species is produced. National Target 21: By 2020 legislation for the conservation of threatened species is issued and	SDG 14 Life below water	SDG 14: Conserve and sustainably use the oceans, seas and marine resources for sustainable development.	Target 14.4: By 2020, effectively regulate harvesting and end overfishing, illegal, unreported and unregulated fishing and destructive fishing practices and implement science-based management plans, in order to restore fish stocks in the shortest time feasible, at least to levels that can produce maximum sustainable yield as determined by their biological characteristics.
	enforced.		SDG 15: Protect, restore and promote sustainable use of terrestrial ecosystems, sustainably manage forests, combat desertification and halt and reverse land degradation and halt biodiversity loss.	Target 15.5 : Take urgent and significant action to reduce the degradation of natural habitats, halt the loss of biodiversity and, by 2020, protect and prevent the extinction of threatened species.

Aichi	National Biodiversity	Primary	Secondary SDG	National Biodiversity Targets
TargetsAichiBiodiversityTarget18:Traditionalknowledge	TargetsNational Target 22: By theend of 2020, a survey ofindigenous and localcommunities' traditionalknowledge, use andpractices relevant for theconservation andsustainable use ofbiodiversity is published.	SDGs SDG 1 No poverty	SDG 1: End poverty in all of its forms everywhere.	Target 1.4: By 2030, ensure that all men and women, in particular the poor and the vulnerable, have equal rights to economic resources, as well as access to basic services, ownership and control over land and other forms of property, inheritance, natural resources, appropriate new technology and financial services, including microfinance.
		SDG 2 Zero hunger	SDG 2: End hunger, achieve food security and improve nutrition and promote sustainable agriculture.	Target 2.5 :By 2020, maintain the genetic diversity of seeds, cultivated plants and farmed and domesticated animals and their related wild species, including through soundly managed and diversified seed and plant banks at the national, regional and international levels, and promote access to and fair and equitable sharing of benefits arising from the utilization of genetic resources and associated traditional knowledge, as internationally agreed.

SDG 5 Gender equility	SDG 5: Achieve gender quality and empower all women and girls.	• 5.5 Ensure women's full and effective participation and equal opportunities for leadership at all levels of decision-making in political, economic and public life.
		Target 5.a: Undertake reforms to give women equal rights to economic resources, as well as access to ownership and control over land and other forms of property, financial services, inheritance and natural resources, in accordance with national laws.
SDG 10 Reduce inequalities	SDG 10: Reduce inequality within and among countries.	10.2 By 2030, empower and promote the social, economic and political inclusion of all, irrespective of age, sex, disability, race, ethnicity, origin, religion or economic or other status.

Aichi Targets	National Biodiversity Targets	Primary SDGs	Secondary SDG	National Biodiversity Targets
Aichi Biodiversity Target 20: Mobilizing resources from all sources	National target 23: By 2016 a Resource Mobilization Plan for implementation of the NBSAP is established and implemented.	SDG 15 Life on Land	Target 15.a: Mobilize and significantly increase financial resources from all sources to conserve and sustainably use biodiversity and ecosystems.	Target 15.a: Mobilize and significantly increase financial resources from all sources to conserve and sustainably use biodiversity and ecosystems. Target 15.b: Mobilize significant resources from all sources and at all levels to finance sustainable forest management and provide adequate incentives to developing countries to advance such management, including for conservation and reforestation.
		SDG 17 Partnerships for the goals	SDG 17: Strengthen the means of implementation and revitalize the global partnership for sustainable development.	• 17.3 Mobilize additional financial resources for developing countries from multiple sources.

#### Section V. Description of the national contribution to the achievement of the targets of the Global Strategy for Plant Conservation (completion of this section is optional)

#### Does your country have national targets related to the GSPC Targets?

 $\boxtimes$  No, there are no related national targets.

Although Iraq has no national targets for the GSPC there are a number of achievements, which are as follows:

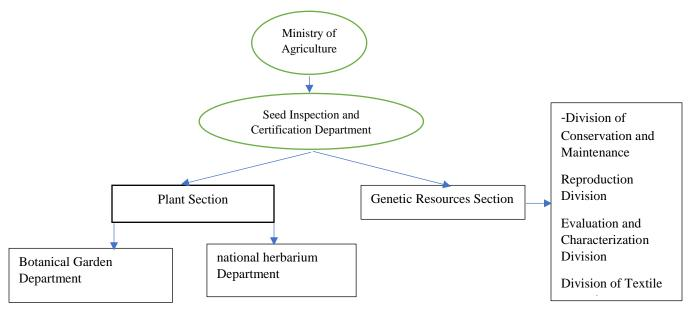
- 1. Collecting plant genetic resources (e.g. seeds) for wild and cultivated species (as well as medicinal specimens) are stored in a gene bank. This resource is used for the identification of plant species both in terms of monitoring distribution, for example to assess changes in rarity status and invasive species..
- 2. Preservation of wild and cultivated genetic resources in the plant genetic bank of the Ministry of Agriculture Seed Inspection and Certification Department / Genetic Resources Department and conducting biochemical, germination and seed health tests on a regular basis.
- 3. Evaluating and characterizing wild and cultivated plant species and preparing the data and making it available to plant breeders to benefit from the desired traits in wild species and to contribute to their exploitation besides food security.
- 4. To collect plant genetic resources from all regions of Iraq, as well as to evaluate the vegetative status and the spread of plant species and to study their presence and the threats that affect the spread of species and try to protect them from genetic erosion.
- 5. Holding scientific seminars about the botanical value of Iraq to promote the benefits of economic and cultural values of this resource.
- 6. Publication of some studies, books and research on plant wealth, genetic diversity and invasive alien species (e.g. Illustrated Flora of Lowland of Iraq) which contribute to the identification of plant species, including endangered species and their knowledge through the attached images. In addition the Flora Encyclopedia of Iraq (in cooperation with the British Royal Gardens in London) deals with plant diversity in Iraq, including endangered species and gives details of scientific classification, local name and the habitats they inhabit.
- 7. Cultivation and adaptation of plant species in general, and trees and shrubs in particular, in the (Zafaraniya Botanical Garden), which is affiliated with the Seed Inspection and Certification Department / Botany Department, which is a living museum of plant species and a center for the preservation of biodiversity in the plant.

On the network on plant conservation:

- 1. Genetics and Genetic Resources Department / Seed Inspection and Certification Department /Ministry of Agriculture, where about 2,800 genetic inputs are stored in the form of seeds and within the international standards of gene banks. The Gene Bank is the only center in Iraq that conserves, evaluates, renews and documents genetic assets,
- 2. The Botanical Garden is a scientific research center for the protection and propagation of plant genetic resources living outside its original habitat. The Botanical Garden preserve a large number of plant species, most of which are medicinal plants and can be studied and their role in medicine, for example, can be explored.

Other Information:

1. Develop annual plans related to the procedures for studying and protecting botanical biodiversity and approving national projects related to genetic resources with the support of the Ministry of Agriculture (for example, the Bank of Genetic Resources Project). In this regard we would like to show the formations of the Seed Inspection and Certification Department / Ministry of Agriculture concerned with maintaining botanical biodiversity of the plant. With the following scheme



- 2. The National Strategy for Biodiversity for the years 2015-2020 is a comprehensive and effective plan for the protection and sustainability of wildlife
- 3. Declaration of protected areas some of which are protected under global legislation, represents an achievement in the protection of plants and their genetic resource. This was undertaken in cooperation with the National Commission for Natural Conservation.
- 4. A study on exotic invasive plant species in Iraq was prepared.
- 5. Research and studies on rare or endangered plant species have been published and work is continuing on the completion of the Iraqi Encyclopedia of Plants. The Encyclopedia of Iraqi Botany was published in 1985 and is in the process of printing.
- 6. Lack of financial allocations is the main obstacle that hinder the achievement of these plans.

# Section VI. Additional information on the contribution of indigenous peoples and local communities (completion of this section is optional)

Contributions of local communities are included in the other Sections.

#### Section VII. Updated biodiversity country profile

#### **Biodiversity facts**

**Status and trends of biodiversity, including benefits from biodiversity and ecosystem services and functions:** Iraq is a part of the Palearctic region, the largest of the eight-terrestrial biogeographic ecozones that have been classified on earth. The World-Wide Fund for Nature (WWF 2018) assigned five terrestrial biomes and nine ecoregions in Iraq, where five (Zagros Mountain Forests-steppe; Middle East Steppe; Mesopotamian Shrub Desert; Tigris-Euphrates alluvial salt marsh; Arabian Desert and East Sahero-Arabain Xeric Scrublands) account for 96% of the total area of Iraq. Three freshwater ecoregions, the Arabian Interior, Lower and Upper Tigris and Euphrates River basins, and one Arabian Gulf marine ecoregion were also identified in Iraq. Therefore, Iraq has a range of different habitats and an accompanying range of biodiversity.<sup>(6)</sup>

The country can be divided roughly into four geographic zones: the rocky and sandy desert of the west and southwest; the mountains, hills, and steppes of the north and north-east, along the Turkish and Iranian borders; the hills and plains south of that region; and the marshy lowlands. In the north the mountaintops reach 3,600 meters; in the far south the land is barely above sea level. Two great rivers run from north to south: the Tigris (1,418 kilometers in Iraq) and the Euphrates (1,213 kilometers). They join near al-Qurna and form the Shatt al-Arab a river 185 kilometers long. The desert region in the west and south-west is part of the Syrian Desert, which also covers large parts of Syria, Jordan, and Saudi Arabia.

One thousand three hundred and sixty-four species have been assessed so far on the IUCN Red List of Threatened Species that are linked with Iraq<sup>(7)</sup>. Seventeen mammal species out of 103 listed as threatened (18% threatened in Iraq), are categorized as Critically Endangered, Endangered or Vulnerable. Seventeen bird species out of 409 (5% threatened in Iraq) were categorized as Critically Endangered, Endangered, Endangered or Vulnerable. Five out of 81 species of the reptiles and amphibians are listed as Threatened (6% threatened in Iraq). A total of 311 fish (23 from the class: Chondrichthyes & 288 from the class Actinopterygii) from Iraq are listed as threatened species (7% threatened in Iraq). Two hundred and fifty-two plant species have been recorded in Iraq, two species are listed as Threatened both as 'Endangered'. The proportion of species in Iraq, which were classified as declining, are fewer than the global average (i.e. fewer species are declining in Iraq relative to the global average).

Coral reefs are one of the most vulnerable ecological habitats in Iraqi waters and are located within a narrow strip (58 km) of the northern coast of the Arabian Gulf. These reefs are adapted to one of the most extreme coral-bearing environments and have witnessed extensive historical impacts from a number of significant environmental, climatic, and human stressors.

Only around 1.4% of the land area of Iraq is forested. The total area of arable lands is (32.6% of total land), and the cultivated land is (27% of the arable land), desertified land area in Iraq was identified as (15.3% of total land area), with (3% of land area) categorized as sand dunes with frequent occurrences of dust

<sup>&</sup>lt;sup>(6)</sup> NI/ KBA report ,2017

<sup>&</sup>lt;sup>(7)</sup> <u>https://www.iucnredlist.org/</u>.

and sand storms in the middle and south of Iraq. Seventy per cent of the land deterioration trends by sand dunes was notified within 10 years after 2006<sup>(8)</sup>. The extent of desertified land in KRG is small compared to the rest of Iraq because most of the territory of Kurdistan is located in areas of high rainfall (relative to other parts of the country).

The agricultural sector in Iraq consumes 85% of the total surface water demand. Iraq is directed to the use of modern technology in irrigation (to reduce water demand). However, there was an increase in the production of wheat and barley for 2018 by 40% and of dates by 20% compared with 2013 which will increase demand for water. Both animal and fish production have increased at an annual rate of between 2-5% between 2013-2018 as well.

The aquaculture sector in Iraq witnessed a notable increase following the issuance of regulatory controls under the legal framework for the development of the fish farming on Iraqi water bodies using the floating cages system as well as the closed system. The aim of this sector is to meet the local market demand for fish meat and to reduce the pressure of fishing in Iraq, in addition, to protect populations of fish species from being depleted

#### Main pressures on and drivers of change to biodiversity (direct and indirect):

Iraq faced many direct and indirect pressures as a result of human interventions:

the Government of Iraq was forced to divert attention and resources towards the war against ISIS which delayed the implementation of the strategies and plans of the main sectors (such as environment and agriculture), especially in three provinces which cover 45% of the total area of Iraq (Nineveh, Anbar and Salahuddin).

Fauna and Flora species were linked to a wide range of threats as presented in the IUCN Red List of Threatened species including: development activities; pollution; climate change and severe weather; drought; floods; over-exploitation; invasive and alien species; genes and diseases. The top three threats impacting on the 648 species in Iraq linked with threats were: "Pollution", "Biological Resource Use" and "Residential and Commercial Development". One particularly prominent issue facing ecosystems and biodiversity in Iraq is water scarcity. This problem is a result of: (i) upstream dams substantially reducing river water from upstream countries; (ii) internal water management problems; and (iii) climate change.

Iraq has reported increases in the mean temperature by 1.5-2.5 °C in the period between 1941 to 2009 <sup>(9)</sup>. There have also been reductions in rain precipitation between the past and present in Iraq between 1941-2009 which showed a reduction in annual mean rainfall from 550 mm to 200mm in Northern Iraq and from 250mm to 75mm in Southern Iraq. The report to the UNFCCC (2015) highlighted the south of Iraq, including the coastal area surrounding Basra city, to be the most exposed to climate change.

Given these results, the ecosystems in the south of Iraq, including the coastal area and marshlands and their associated biodiversity, are the most vulnerable to climate change which may lead to extensive habitat loss, and the potential to transform to a novel regime. Climate change significantly impacts the

<sup>(8)</sup> *Ministry of agriculture* 

<sup>(9)</sup> Iraq's 1st national communication to the UNFCCC 2015

existence of species as a result of water scarcity such as Smooth Coated Otter Lutrogale perspicillata maxwelli and Basra Reed Warbler Acrocephalus griseldis.

Water scarcity, overfishing and pollution have affected the quality of fresh water, leading to the threat of fish species endemic in Iraq, such as *Bunni*, *Shaboot Gittan* and other endemic fishes and replaced by exotic fish such as *Hemiculter leucisculus* and *Poecilia latipinna*.

Knowledge about the impacts of alien or invasive species in Iraq are restricted to case studies. For example, the numbers of exotic and marine species recorded in the Shatt Al-Arab River has increased recently and this has been linked with reductions in water flow as a result of the decline in rate of discharge of freshwater (e.g. due to upstream dams). The most abundant exotic species in the river were *Carassius auratus, Oreochromis aureus* and *Coptodon zillii*.

Deforestation in northern Iraq is due to the severe conditions created by successive wars, desertification and sand dunes. All have impacts on biodiversity and are threats to a range of species. In addition to the above, overgrazing, land exploitation, excessive hunting, unplanned development urbanization plays a major role in the loss of natural habitats.

#### **Measures to enhance implementation of the Convention** Implementation of the NBSAP:

Iraq has adopted 23 national biodiversity targets (in the national biodiversity strategy and action plan (NBSAP) 2015-2020) and 34 Programs (actions) that are linked to nine Aichi Targets. The NBSAP implementation did not match totally the steps or the mechanism set in the strategy document because Iraq has witnessed significant political, economic and security events in the years following adoption of the NBSAP. Despite the lack of funding in the implementation of the NBSAP and the deteriorating security conditions in some areas of Iraq since the 5<sup>th</sup> National Report, implementation has continued and achieved results although less than planned. The main constraints to implementation were linked to financial, administrative and legal issues that impacted on field-work with widespread security issues in Iraq that hindered the movement of the team at that time. In addition, the coordination and cooperation mechanisms between different stakeholders on the implementation strategy and inadequate capacity building, monitoring and reporting capacities.

In the 6NR progress towards the implementation for 10 NBTs was reported to be at an insufficient rate. This lack of progress was attributed to multiple challenges: 1) the security condition in the governorates under conflict that restricted the ability to conduct biodiversity surveys; 2) lack of coordination and cooperation mechanisms amongst stakeholders; 3) lack of interest by decision makers about biodiversity and insufficient government funding for NBSAP implementation; 4) limited time given to achieve targets; 5) shortage of information to fulfill the target requirements (e.g.: traditional knowledge assessment); 6) lack of technical expertise.

While two targets show (no significant change) as of limited expertise to achieve the target as the time given to achieve the target was limited (e.g. establish resource mobilization plan and ecosystem services assessment respectively).

Eleven NBTs were reported as progress (on track) towards achieving them, which are attributed to three main factors. First, the joint effort between the Ministry of Health and Environment and Iraqi NGO (Nature Iraq) in conducting the major survey of Key Biodiversity Areas (KBA) in Iraq (published in 2017). This survey covered a wide range of information on monitoring and evaluation of 82 Key Biodiversity Areas with data then entered into a GIS database. Second, the progress Iraq achieved in protected area designation and the capacity building efforts supported by the concerned authorities. Third, developing relevant biodiversity related legislation by nominated national and technical committees from different stakeholders. Fourth, the increasing evidence base in the scientific literatures about biodiversity in Iraq since 2014.

## Overall actions taken to contribute to the implementation of the Strategic Plan for Biodiversity 2011-2020:

- The NBSAP targets have been set within the framework of global biodiversity strategy and has committed Iraq to 23 national biodiversity targets which are linked directly to both Aichi Targets and Sustainable Development Goals. Biodiversity is mainstreamed in the national Strategies and Plans as follows: a) Poverty reduction strategy (2018-2022); b) National Environmental strategy (2013-2017); c) Strategy of water resources and land management strategy (2015-2035); d) Integrated National Energy Strategy; e) Ministry of Agriculture strategic plan (2015-2025),f) National Development Plan (2018-2022).
- 2. There is a strong commitment to form a network of protected areas in Iraq. Iraq has protected 2% of its land through 23 protected areas <sup>(10)</sup>. Five sites have so far been formally designated and 17 are in the process of formal ratification. There are a further 82 key biodiversity areas reported in 2017 that are potential future protected areas. The survey reported areas of habitat, site maps and recommendations for effective conservation. The area represented by the 82 sites comprises 7% of the total area of 28,388 km2 of the country and covers a variety of habitat types and thus, if all sites were formally designated, would result in 8.53% of the land area of Iraq under formal protection. Examples of particular protected areas include the following: in 2014, the Central Marshes was nominated by the Iraqi government as Iraq's first National Park, and along with four other sites (Al-Hammar Marsh, Central Marshes, Hawizeh Marsh and Sawa Lake) it was declared as a Ramsar site; in 2015, two sites (Teeb and Dalmaj) were to be as GEF funded Pilot Project for Protected Areas sites in Iraq. In 2016, a valuable achievement for the Government of Iraq was made by nomination of the southern Mesopotamian Marshes as a UNESCO World Heritage site based on its natural, cultural, and archaeological significance.
- 3. For the control on alien invasive species key achievements included: updating the list of alien and invasive species based on the recent published literature and drafting a regulation to control the presence and circulation of invasive alien species by a technical committee of relevant ministries and institutions. Legislation on this topic is currently in the process of being adopted.

<sup>(10) &</sup>lt;u>https://www.protectedplanet.net/</u>.

- 4. Iraq ratified the convention of climate change UNFCCC in 2009 and since then important measures have been taken to reduce impacts of climate change. For example, the country enhanced its policies and suggested, according to the Paris climate agreement, 14% of the business as usual (CO<sub>2</sub>eq) will be mitigated between 2020 and 2035<sup>(11)</sup>. Specific more localized actions have also been taken. For example, carbon stocks in the marshlands in the south of Iraq are substantial and, partly for this reason, the government declared the Central Marshes as the first national park and RAMSAR site.
- 5. Many steps have been taken in the aquaculture sector in Iraq because the population started to depend on aquaculture for protein consumption, so this will reduce the impact of the threat on the wild caught fish. A notable increase in aquaculture was noted (compared with the preceding years) following the issuance of regulatory controls for the development of the fish farming sector on the Tigris, Euphrates, Marshlands and other water bodies using the floating cages system as well as the closed system. A significant increase in the area of fish farming by 1.5% (compared between 2013 and 2018), an increase is noted in the fish breeding cages volumes for the last two years <sup>(12)</sup>. In addition, to protect populations of fish species from being depleted, a new regulation No 2 of 2017 was issued about the control of fishing in the marshes and exploitation of aquatic related to this specific Key Biodiversity Area.

## Support mechanisms for national implementation (legislation, funding, capacity-building, coordination, mainstreaming, etc.):

#### Legislation

In Iraq, including KRG, several laws and legislation have been developed which outline a comprehensive framework of principles for the protection of Iraq's environment and biological diversity. NBSAP adopted six National Targets that deal with legislation and policies with nine actions derived from these targets on the following areas: a) protected areas establishment; b) forestry; c) control on non-native species; d) environmental standards and limits of pollutants; e) conservation of threatened species; f) Ecosystem services strategy for urban and rural people; g) desertification and land protection; h) guidelines for sustainable use of natural resources.

Progress have been made to achieve these targets. Iraq has a solid base of legislation to protect and use natural resources in a sustainable manner. Key progress has been through the issuing of a law on Protected Areas in 2014 and through a number of different legislation about biodiversity conservation both nationally and more locally (e.g. focused on the marshes in the south of Iraq). Other legislation has also been focussed on reductions in desertification, protection of threatened species, control on non-native species. These have been drafted by technical committees and are in the process of final adoption. To contribute to the global environmental protection effort, the Government of Iraq has ratified a number of conventions from 2009 onwards, for example the UNCBD, UNCCD, UNFCCC, CITE, CMS, RAMSAR, World Heritage Convention, the International Treaty on Plant Genetic Resources for Food and Agriculture and the Cartagena Protocol on Biosafety to the Convention on Biological Diversity, on chemicals management Minamata, Basil conventions for hazardous waste. Iraq is therefore responsible for monitoring compliance to these international conventions.

<sup>(11)</sup> *iNDCs report*,2015

<sup>&</sup>lt;sup>(12)</sup> (Source: MoA)

#### Logistical/financial issues

Many drivers contributed to insufficient government funding for comprehensive implementation of the NBSAP such as the war on terror (and the subsequent resources needed to rebuild areas of damaged infrastructure) and relative lack of interest in biodiversity by decision makers. There is a Resource Mobilization Strategy (2015-2020)<sup>(13)</sup> which highlights the critical needs, the main gaps and a general set of actions needed to finance (both internationally and nationally) the NBSAP actions in the 5-year period 2015-2020. This plan needs urgent support from the international and national communities.

#### Awareness of biodiversity and associated issues

There were **seven** actions in the NBSAP focused on increasing awareness about biodiversity: capacity building targeted different groups in different fields of biodiversity (technical, academic, decisions makers, related stakeholders); and five actions to carry out surveys to understand the level of knowledge about biodiversity, ecosystem services and traditional knowledge. The outcomes of these actions showed that knowledge about biodiversity and ecosystem services was relatively low among the public in both rural and urban areas. Knowledge of these issues was variable among government employees and students in universities. More effort is needed to increase awareness about biodiversity and the relative lack of progress is attributed to constraints previously mentioned about NBSAP implementation.

#### Mechanisms for monitoring and reviewing implementation:

The main actors in the field of biodiversity monitoring are the MoHEnv in cooperation with the relevant authorities. Monitoring programs to control pollutants in all governorates of Iraq exist but require updating to ensure compliance with acceptable levels using internationally recognized threshold levels. The role of the environmental police in the federal government and the Kurdistan Regional Government operates to enforce the law to control overfishing, overhunting, exploitation, as well as logging in the Kurdistan Region. Despite the backdrop of security issues and challenges for the Iraqi government the country has made good progress in setting up a Protected Area network. The numbers of sites designated, in the process of ratification and candidate sites are presented in this report.

Voluntary nature organizations, NGOs and researchers play a critical role in biodiversity monitoring as source of collectors of observation data, the websites for reporting have increased the use and reporting species observations. The surveying of 82 KBA sites (reported in 2017) and the doubling of evidence in the scientific literature about biodiversity in Iraq (since 2014) are noteworthy contributions.

There is a need for a national level to increase the capacity in the following areas: training in the use of spatial presentation and analysis, appropriate statistical analytical capacity, methods in monitoring, biodiversity indicators, integration of information between different areas (e.g. agriculture, water quantity and quality, biodiversity, carbon capture etc) and measuring ecosystem services (including natural capacity). Increasing capacity in these areas will enable stakeholders to produce higher quality evidence-based policy and evidence-based assessment reports.

(13) (<u>http://www.biodiv.be/iraq)</u>

## Stakeholders engagement in Iraq's 6th National Report development

The CBD defines stakeholders as people, groups, institutions, or organizations with an interest in, or influence on, biodiversity. A wide multi-sectoral group of stakeholders were involved in the various stages of the 6<sup>th</sup> National Report development process in Iraq to ensure their ownership of the 6NR development process. The stakeholders originated from a wide range of different stakeholder positions/sectors and due consideration of gender consideration was given. Details to support these statements is presented below.

- A Steering committee for the 6NR project was been established after the project launching event in March under the leadership of the CBD focal point /Deputy Minister of (MOHEnv), during the 1<sup>st</sup> meeting on 24<sup>th</sup> April 2018. The steering committee agreed on a list of project stakeholders which included national experts/authors who have the responsibility of compiling information, analyzing data for the 6NR development in coordination with supporting team from related Ministries, institutions, academia and NGOs, and under the guidance of the UNDP technical team. All stakeholders have knowledge on Iraq's natural history, resource management, policies concerning biodiversity management, and partly populated with those involved in the production of the NBSAP and previous national biodiversity reports thus ensuring good linkage with earlier work. Gender was considered in the nominated stakeholder groups, with involvement (in experts and supporting team) at the rate of 30% (of women).
- 2. UNDP hired a technical team comprised of one international and one national expert who lead the process in coordination with the UNDP 6NR Project manager. All were responsible for technical preparation and drafting of the final report in line with the CBD guidelines and to the satisfaction of the steering committee. The UNDP team organized the below mentioned workshops, trained the stakeholders to ensure their best engagement in 6NR development, and held numbers of consultative face-to-face meetings with the supporting team for the required data and information, most communications between all mentioned teams held also via emails, mobile calls, SMS on a regular basis.
- 3. Stakeholders were engaged during 6NR development through the steps shown in Table (A) below

Steps of Stakeholders engagement	kind of engagement	Engagement tools	participation
Pre-consultations to provide extra capacity support	1-Stakeholders were involved in SC meetings, their roles and responsibilities were identified in the 1 <sup>st</sup> meeting, following up on 6NR development was discussed in the 2 <sup>nd</sup> meeting.	SC meetings (in April and Nov2018)	Experts group with decision makers in MoHEnv
	2-The stakeholders were trained on the development of 6NR, understand the report format requirements on progress towards achieving national targets and changes in the status and trends of biodiversity, technical guidance on stakeholder engagement with gender inclusion.	1 <sup>st</sup> technical workshop held on June 2018	All experts and supporting team
Consultations to obtain information on the national targets	Stakeholders agreed on 6NR working Plan determining kind of information each stakeholder can contribute and which stakeholders should be consulted for different National targets.	1 <sup>st</sup> technical workshop	All experts and supporting team
Consultations at the national and sub- national level	al and sub- al level coordination with key Ministries and agencies for 6NR reporting zero draft.		Experts group
the information gaps.	<ul> <li>2- Analysis 6NR zero draft, identifying the gaps in he information, provided feedback on how to fill gaps.</li> <li>3- 1<sup>st</sup> 6NR draft submitted to the technical peer</li> </ul>	Separate meeting with Kurdistan region related Agencies (Oct 2018)	UNDP team, and KRG /EPIB
	review.		All stakeholders
Peer and technical review processes	The technical peer review comments and recommendations were reviewed by the stakeholders for the revised 6NR draft.	Two meetings held with the expert groups	Experts Group
Dissemination of final 6NR report and findings	The final draft was adopted by Stakeholders, related Ministries then submitted to CBD.	Consultative meeting with Experts Groups to response on Techical review recommendations ,the report was submitted on time agreed by UNDP GEF.	All stakeholders
Follow up activities,	One -Day event to review the 6NR results and lessons learned, and to discuss how the 6NR findings can best be used. to support on updating NBSAP	The mentioned workshop	All stakeholders

Table (A) Stackholders kind of engagement in 6NR

4. Representatives from the stakeholders listed in the Table (B) below were engaged in the 6NR report development and participated in Project workshops.

Table (B) Stakholders representatives and their related institutions

Type of Stakeholder	Stakeholder	Relative institution	
Government	MOHEnv	Technical directorate, Department of Marshland and natural ecosystem	
Government	MOHEnv	Department of the International relation affairs.	
Government	MOHEnv	Environment directorates in the north, middle and south governorates	
Government	MOHEnv	Adviser on Biodiversity	
Government	MoWR	Marshland restoration center	
Government	MoA	Directorate of Forestry and Desertification,	
		Directorate of following up and planning	
Government	MoP	Central Statistics Organization	
Government	MoHESR	University of Baghdad, University of Basra, University of Mustansiriya	
		University of Anbar, University of Mosul, University of Diyala, Al Qasim University.	
Civil Society	NGOs	Nature Iraq, Iraqi Green Climate organization, Chabaish Organization for	
/NGOs		Ecotourism, Nature Conservation Organization	
Regional	KRG	Environment protection and improvement Board	
government			
International	UN agencies	FAO, UNESCO	
organizations			
Government	International	Focal points of CMS, CITES, IUCN, Cartagena protocol)	
	conventions and		
	agreements national		
	focal points		

5. The Stakeholders were divided in three groups (headed by the experts) each group assisted in collecting data based on their interests, expertise, and ability to provide qualitative and quantitative data on relevant targets. Each group was requested to fill 6<sup>th</sup> NR format with appropriate data and information on measures taken to contribute to the implementation of the National Biodiversity Strategy and action plan (2015-2020), provide information on the effectiveness of actions and associated obstacles and scientific / technical needs, assessment of progress towards each national target (using the global and/or national indicators of biodiversity status and trends). All stakeholders are involved in drafting the national contributions to Aichi Targets.

Table (C) Stakeholders engagement by reporting area.

Group	Representatives from Ministries and agencies involved	Engagement in reporting on the National Targets and related Aichi Targets	
A	MOHEnv, MOWR, Universities, MoP, NGOs, Environment directorate in governorates, KRG	- Awareness( National Targets 1,2,3,4)-Pollution( National Targets 10,11)-Protected areas( National Target13,14,15)	
В	MOHEnv, MoA, NGOs, Environment in governorates, KRG	-Habitat loss (National Targets 16,17 -desertification and Forestry (National Targets (7,8,9) -Invasive alien species (National Targets 18,19)	
С	MoHEnv and, Environment directorates in governorates MoWR, MoA, MoP, Academic, NGOs,	-Ecosystem services (National target 16,17) -Traditional Knowledge (National target 22) -Threatened species (National targets 20,21) -resources mobilization (National Target 23)	
D	All Stackholders	National contribution to Aichi TargetS	

- 6. More coordination between stakeholders and UNDP team for the other sections of the report also took place.
- 7. Engagement by women as stakeholders was one of the successful sides of the whole 6NR process. Inclusion at a range of levels was encouraged including within the steering committee, experts and supporting groups, assisting in compiling the most up-to-date information for each target in coordination with key Ministries contribution to report on zero 6NR draft, and in the responses to the recommendations/ inputs from related Ministries and technical peer review on the draft report draft. Women also acted as facilitators and lecturers in the project workshops.

(refer to the 6NR last page, photos taken in workshops and meetings).

Box 1 Identify Headline figures for female engagement in the 6<sup>th</sup> NR process.

\*The (30) stakeholders engaged in 6NR development, included 11 women with the rate of 36%

\* A total number of participants (60) were involved in two workshops of which 40% of participants were female

\*MoHEnv working team in marshland and ecosystem resources department was mainly engaged with the 6NR development, include 5 female and 4 male.

Females from related Ministries and agencies were involved in the implementation of NBSAP measures specifically in the initiation new legislation for the following topics.

Table (D). Technical committees contributing in drafting legislation with women participation rate.

Topic of legislation Regulations	Total number of	Number of women
	people on committee	
Regulation on combatting desertification	13	6
Regulation on Threatened species	9	2
Regulation on Invasive /Alien species	13	6
Regulation on ecotourism in Marshland	18	5
Regulation on the national Parks	13	3
Total	66	22
		(33% rate of
		participation)

# Annexes

## Annex 1

# list of publications and communication links issued by Ministries and NGOs.

#	Awarenes Tools	Agency	link	Торіс
8	Education Programs	MOHENV	https://www.youtube.com/watch?v=asr8D9RMIkU https://www.youtube.com/watch?v=Ko0wk8xwEeQ https://www.youtube.com/watch?v=uYLg-LyaxgM https://www.youtube.com/watch?v=bjILTfvpCAU https://www.youtube.com/watch?v=6mNcLuNeCys https://www.youtube.com/watch?v=CTv_i8b56E https://www.youtube.com/watch?v=EcgvmQ3OMZA	* Environment and life (TV program)
4	Video	NI	https://www.voutube.com/watch?v=FdRtIs AhXw&feature=y outu.be http://www.natureiraq.org/news/an-environmental-awareness- project-has-been-done http://www.natureiraq.org/project-videos.htm http://www.natureiraq.org/videospage-2.htm	Marsh Arabs of Southern Iraq Environment awareness project/ Water keeper advocacy project NI projects and activities
2	Training course	NI	http://www.natureiraq.org/news/the-second-capacity-building- training-course-for-the-ngos-to-manage-awareness-raising- campaign http://www.natureiraq.org/education-and-public- awareness.html	NGOs capacity building on Awareness raising Campaigns Training course press release
5	Report	NI	http://www.natureiraq.org/news/funding-conservation- projects-a-voice-for-biodiversity-in-iraq http://www.natureiraq.org/objectives.html http://www.natureiraq.org/news/gifts-from-advocacy-project- to-the-primary-schools http://www.natureiraq.org/waterkeepers-iraq.html http://www.natureiraq.org/news/updates-from-the- waterkeeper	Conservation Project /A voice of Biodiversity in Iraq KBA Project Gifts from Advocacy Project to Primary Schools Water Keeper Project Updates From Water Keeper
6	Newsletter	NI	http://www.natureiraq.org/literature.html	Newsletter (advocacy Project)
1	Press Release	NI	http://www.natureiraq.org/news/press-release-the- waterkeeper-law-and-advocacy-project	Press Release
1	Photos	NI	http://www.natureiraq.org/news/awareness-activity-jensen- project photos	
1	Event	NI	http://www.natureiraq.org/news/world-wildlife-day-event- upcoming-on-march-3rd-in-sulaymaniyah	Event
16	Video	IGCO	https://www.facebook.com/IraqiWildlifeCenter/videos/701345 823383251 https://www.facebook.com/100006580873657/videos/21403259 22863416 https://www.facebook.com/100006580873657/videos/21142205 72140618	Video of invasive fish to Marsh Endangered bird in Marshes Releasing of Lutra lutra

https://www.facebook.com/IraqiWildlifeCenter/videos/715028 635530659/	Awareness on Wildlife targeted students
https://www.facebook.com/ghibais/videos/703595773330275/	Survey to Marshland
https://www.facebook.com/mahdiilaith/videos/78843971483757 9	special species of reptiles in Iraq
https://www.facebook.com/IraqiWildlifeCenter/videos/487513 611764365	(Al Hurrah) Iraqi Satellite channel reportage on NGOs
https://www.facebook.com/IraqiWildlifeCenter/videos/681244 942060006	Endangered species (Lutra lutra )
https://www.facebook.com/mahdiilaith/videos/26825885054537 3	Value of (Keeled Rock Gecko)
https://www.facebook.com/IraqiWildlifeCenter/videos/634289 610088873	Over hunting of The Eurasian hoopoe
https://www.facebook.com/mahdiilaith/videos/23314320370851 32	smooth-coated otter surgery
https://www.facebook.com/IraqiWildlifeCenter/videos/900470 380137460	Fires in Al Heweeza Marshland
https://www.facebook.com/IraqiWildlifeCenter/videos/841222 416062257	Releasing Serbian Griffon Vulture
https://www.facebook.com/IraqiWildlifeCenter/videos/236878 590306891	Rescue of the Endangered Euphrates Softshell Turtle
https://www.facebook.com/IraqiWildlifeCenter/videos/810552 222462610	The Endangered Persian Leopard in Basra-Iraq
https://www.facebook.com/IraqiWildlifeCenter/videos/705981 759586324	Water Lilies in Marshland

#### List of publications

Numbe	Awareness Tools	agencies	Link	Topics
rs 12	Brochures	MOHENV	www.Moen.org/6NR/Awareness	Instructions to Nature land targeted the
				visitors
				Impact of Biranna fish on Iraqi
				Environment
				Environmental Tourism and Natural resources
			www.Moen.org/6NR/Awareness	Sand Storm in Iraq
				Biodiversity
				Forest Role in Environment Protection
				Climate Change
				Lutra lutra
				Houbara Bustard
				Biodiversity Benefit to Human
1	Brochures	Ministry of Housing and Municipality	www.Moen.org/6NR/Awareness	The International Day of Biodiversity
1	Brochures	MOHENV/Middle Euphrates Directorate	www.Moen.org/6NR/Awareness	Piranha Fish
1	Booklet	MOHENV/Middle	www.Moen.org/6NR/Awareness	Stop, Over Hunting
		Euphrates Directorate		Bird World
1	Brochures	Ministry of water	www.Moen.org/6NR/Awareness	Threat to Migratory birds
		Resources		
11	Brochures	Ministry of Agriculture	www.Moen.org/6NR/Awareness	Project for the Development and
				improvement of forests and the planting
				of eucalyptus trees.2018
				Rehabilitation of Vegetation.2018
				Natural pastures in Iraq. 2018
				Famailer disease in Carb fish Farming

				Cactus Production in plant garden
				Sand storm /causes and treatment
				overfishing
				Fish breeding by floating gages
				Desertification
				International day on desertification
				Planting campaigns
				Protected area in Iraq
9	Booklet	MOHENV/North	www.Moen.org/6NR/Awareness	Protection of our Water Resources
		Directorate		Ecosystem and Desertification
				Protect our Water Resources
				Environmental Pollution by Pesticide
				National Inventory on Birds
				Role of Women in Natural resources
				Protection and Environment Pollution
				reduction
				Dust Storm in Iraq causes and treatments
				Be a friend to Environment
				Protection of Environment Awareness
				Booklet for Children
1	Booklet	University of Agriculture,	www.Moen.org/6NR/Awareness	New Technology on Planting Trees
		Municipality and Environment in Kirkuk		
		Governorate		
6	Booklet	Ministry of agriculture	www.Moen.org/6NR/Awareness	Guidance on tration of Farm-Made
-			······································	Aquafeeds
				Guideance on simple methods of Pond
				construction for fish breeding
				The awareness guidance on Wheat plan
				production
				How to prduce certified crops
				Guidance on small scale fish breeding in
-				cages
5	Booklet	MOHENV	www.Moen.org/6NR/Awareness	Flamenco Bird
				Asiatic Cheetah in Iraq
				Wild Goat /Endangered Species Euphrates Soft shell Turtle
				Goitred Gazelle is an asset
1	Booklet	Nature Iraq/Erbil		Mechanism on Establishing National
T	DUOKIEL			Parks
1	Booklet	Ministry of water	www.Moen.org/6NR/Awareness	Iraqi Marshlands
-	Doomet	resources in coordination		- with the state straining of the
		with Ministry of		
		Education		

#### **Other Publications**

numbe	Publication	Agency	Link	Торіс
rs				
1	Atlas	Ministry of Agriculture	www.Moen.org/6NR/Awareness	Atlas of the Treasures of Natural
				Shrub Plants in the Iraqi Deserts
2	Guidelines	Ministry of Environment	www.Moen.org/6NR/Awareness	Guide to the CITES Agreement
				and trade-related species in Iraq
1	Study	Ministry of Environment	www.Moen.org/6NR/Awareness	Environmental Traditional
	-	-	_	Knowledge in Marshlands
1	Inventory	University of Dohuk	www.Moen.org/6NR/Awareness	Endangered Plants of KRG

Conference Title	Agencies	Link	Topics
Conference on	Ministry of Environment,	www.Moen.org/6N	1. Genetic resources and the environment
Genetics and the	Society for the Conservation of	R/Awareness	2. Biological diversity and genetic engineering
International	Genetic Resources and		3 - Pure and applied sciences and their relationship
Environment,2018	Environment, Canadian		to heredity and the environment
	Institute of Health Sciences,		4 - Environmental Pollution and the risk of
	Palm Environment and		Industrial Development
	Agriculture		5 - Environment and its relationship with food and
			human
			6. Wealth and health of animals and plants
			7. Modern treatments for conservation and
			conservation of genetic and environmental
			resources
			8. The role of governmental and non-governmental institutions in preserving genetic and
			environmental resources and resources
The First	Ministry of Health and		1-Pollution control
International	Environment		2. Waste management
Environmental			3. Wastewater treatment
Science Conference			4. Assessment of contaminated sites
,2014			5. Environmental impact
,2014			6. Control of service and industrial activities
			7. Environmental awareness and awareness
			8. Environmental legislation
			_
			9. Natural disaster management
			10. Climate change
			11. Sustainable Development and Green Economy
			12. Renewable energies
			13. Biodiversity
			14. Nature reserves and World Heritage sites
			15. Radiation pollution
C C	M's 'stars of TI's Loss Tol. (*		16. Biosafety
Conference on	Ministry of Higher Education		1. Water 2. Network and his dimension
Environment and Climate	and Scientific Research/		2. Natural systems and biodiversity
Change,2018	University of Baghdad		3. Pollution
Change,2010			4. Health
<b>*</b> • • •			5. Climate change (adaptation and mitigation)
Launching of	Ministry of Health and		1-Iraq's ongoing efforts for resilient recovery, and
Women for Safe	Environment		WfSGI initiative's participation
and Green Iraq			2-Water sector
initiative			3-Climate Change in Iraq 4-Clean Energy in Iraq
(WfSGI),2018			and the role of WfGSI
			and the role of WIGSI

\*(Environment and life ) is one of TV program presenting its program on Al Iraqi Sat Channel twice /week <u>http://www.moen.gov.iq/</u> المركز الإعلامي /ير نامج الحياة والبيئة

## Annex 2

### List of the national and global threatened Species in Iraq

(A) List of globally threatened mammal species in Iraq according to Al-Sheikhly ET AL. (2015), and IUCN red list of Iraq

No.	Common Name	Scientific Name	IUCN Red list criteria
1	Mesopotamian Fallow Dear	Dama dama mesopotamica	
2	Long-tailed Nesokia	Nesokia Nesokia bunnii	Endangered (4-EN)
3	Blue Whale	Balaenoptera musculus	Enuangereu (4-EN)
4	Indian Ocean Humpback Dolphin	Sousa plumbea	
5	Mehely's Horseshoe Bat	Rhinolophus mehelyi	
6	Marbled Polecat	Vormela peregusna	
7	Smooth-coated Otter	Lutrogale perspicillata	
8	Wild Goat	Capra aegagrus	
9	Mouflon	Ovis orientalis	
10	Arabian Oryx	Oryx leucoryx	
11	Goitred Gazelle	Gazella subgutturosa marica	Vulnerable (13-VU)
12	Finless Porpoise	Neophocaena phocaenoides	vullerable (13- v 0)
13	Dugong	Dugong dugon	
14	Lion*	Panthera leo	
15	Indo-Pacific Finless Porpoise	Neophocaena phocaenoides	
16	Asiatic Cheetah	Acinonyx jubatus venaticus	
17	Persian Leopard	Panthera pardus saxicolor	
18	Mediterranean Horseshoe Bat	Rhinolophus euryale	
19	Pallid Long-fingered Bat	Miniopterus pallidus	7
20	European Otter	Lutra lutra	7
21	Striped Hyena	Hyaena hyaena	Neat Threatened (8-NT)
22	Sand Cat	Felis margarita	
23	Euphrates Jerboa	Allactaga (Paralactaga) euphratica	7
24	Asiatic Wild Ass*	Equus hemionus	
25	False Killer Whale	Pseudorca crassidens	7

\* these species may be extinct in Iraq.

(B)List of the globally threatened Birds of Iraq (Birdlife international 2018), and IUCN red list of Iraq

#### Total number of threatened birds species in Iraq is 43 (3 CR; 6 EN; 11 VU; 23 NT).

No.	Common Name	Scientific Name	IUCN Red list criteria
1	Northern Bald Ibis	Geronticus eremita	
2	Sociable Lapwing	Vanellus gregarius	Critically Endangered (3-CR)
3	Slender-billed Curlew	Numenius tenuirostris	
4	White-headed Duck	Oxyura leucocephala	
5	Egyptian Vulture	Neophron percnopterus	Endangered (6-EN)
6	Steppe Eagle	Aquila nipalensis	-

7	Saker Falcon	Falco cherrug	
8	Basra Reed-warbler	Acrocephalus griseldis	
9	Pallas's Fish-eagle	Haliaeetus leucoryphus	
10	Red-breasted Goose	Branta ruficollis	
11	Lesser White-fronted Goose	Anser erythropus	
12	Marbled Teal	Marmaronetta angustirostris	
13	Common Pochard	Aythya ferina	
14	European Turtle-dove	Streptopelia turtur	
15	Great Bustard	Otis tarda	Vulnerable (11-VU)
16	Asian Houbara	Chlamydotis macqueenii	
17	Greater Spotted Eagle	Clanga clanga	
18	Eastern Imperial Eagle	Aquila heliaca	
19	Rustic Bunting	Emberiza rustica	
20	Socotra Cormorant*	Phalacrocorax nigrogularis	
21	Ferruginous Duck	Aythya nyroca	
22	Falcated Duck	Mareca falcata	
23	Little Bustard	Tetrax tetrax	
24	Dalmatian Pelican	Pelecanus crispus	
25	Eurasian Oystercatcher	Haematopus ostralegus	
26	Northern Lapwing	Vanellus vanellus	
27	Eurasian Curlew	Numenius arquata	
28	Bar-tailed Godwit	Limosa lapponica	
29	Black-tailed Godwit	Limosa limosa	
30	Curlew Sandpiper	Calidris ferruginea	
31	Great Snipe	Gallinago media	
32	Red Knot	Calidris canutus	Near Threatened (23-NT)
33	Black-winged Pratincole	Glareola nordmanni	
34	Armenian Gull	Larus armenicus	
35	Bearded Vulture	Gypaetus barbatus	
36	Cinereous Vulture	Aegypius monachus	1
37	Pallid Harrier	Circus macrourus	1
38	Red kite	Milvus milvus	1
39	Red-footed Falcon	Falco vespertinus	1
40	Bateleur	Terathopius ecaudatus	1
41	Redwing	Turdus iliacus	1
42	Meadow Pipit	Anthus pratensis	1
43	Cinereous Bunting	Emberiza cineracea	1
	l		

\* still uncertain Presence in Iraq

(C)List of Globally threatened herpetofauna (Reptiles and Amphibians) in Iraq according to Al-Barazangy ET AL.2015, and IUCN red list of Iraq

REP	REPTILES					
No.	Common Name	Scientific Name	IUCN Red list criteria			
1	Hawksbill Turtle sub-species	Eretmochelys imbricata bissa				
2	Leather back Sea Turtle sub-species Dermochelys coriacea schlegelii		Critically Endangered (2-CR)			
3	Loggerhead Sea Turtle	Caretta caretta				
4	Green Turtle	Chelonia mydas	Endencored (4 EN)			
5	Euphrates Softshell Turtle	Rafetus euphraticus	Endangered (4-EN)			
6	Zebra Snake	Spalerosophis microlepis				
7	Olive Ridley	Lepidochelys olivacea				
8	Spur-thighed Tortoise	Testudo graeca ibera	Vulnerable (3-VU)			
9	Egyptian spiny tailed lizard Uromastyx aegyptia					
10	Caucasus Viper	Montivipera (Vipera) raddei kurdistanica	Near Threatened (2-NT)			
11	Blunt-nosed viper	Macrovipera lebetina obtuse				

Total of Globally threatened reptile species recorded in Iraq is 11 (2 CR; 4 En; 3 VU; 2 NT).

#### Total of Globally threatened Amphibian species recorded in Iraq is 2 (1 CR; 1 VU; 1 DD).

AMF	AMPHIBIANS						
	Common Name	Scientific Name	IUCN Red list criteria				
1	Kurdistan newt	Neurergus microspilotus	Critically Endangered (1-CR)				
2	Mountain Newt, Azerbaijan Newt, Lake Urmia Newt	Neurergus crocatus	Vulnerable (1-VU)				

(D)List of globally threatened freshwater and marine fishes in Iraq according to fish base, and IUCN in Iraq

No.	Common Name		Scientific Name	IUCN Red list criteria
1		Freshwater	Caecocypris basimi	
2	Iraq blind barb	Freshwater	Garra widdowsoni	
3	Ganges shark	Marine	Glyphis gangeticus	
4	Mesopotamian barbel	Freshwater	Luciobarbus subquincunciatus	Critically Endangered (6-CR)
5	Tigris loach	Freshwater	Oxynoemacheilus tigris	
6	Green Sawfish	Marine	Pristis zijsron	-
7	Pointed sawfish	Marine	Anoxypristis cuspidata	
8	Winghead shark	Marine	Eusphyra blochii	
9	Devil fish	Marine	Mobula mobular	
10	Damascus Loach	Freshwater	Oxynoemacheilus panthera	Endomented (10 EN)
11	Whale shark	Marine	Rhincodon typus	Endangered (10-EN)
12	Great hammerhead	Marine	Sphyrna mokarran	
13	Zebra shark	Marine	Stegostoma fasciatum	
14	Ocellate Eagle Ray	Marine	Aetomylaeus milvus	
15	Longhead Eagle Ray	Marine	Aetobatus flagellum	

16	Scalloped Hammerhead	Marine	Sphyrna lewini	
17	Yarkon Bream	Freshwater	Acanthobrama	
			telavivensis	
18	Shabout	Freshwater	Arabibarbus grypus	
19	Sandbar shark	Marine	Carcharhinus plumbeus	
20	Sand tiger shark	Marine	Carcharias taurus	
21	Hooktooth shark	Marine	Chaenogaleus	
			macrostoma	
22	Granulated guitarfish	Marine	Glaucostegus granulatus	
23	Snaggletooth shark	Marine	Hemipristis elongata	
24	Spotted seahorse	Marine	Hippocampus kuda	-
25	Great Seahorse	Marine	Hippocampus kelloggi	-
26	Mangar	Freshwater	Luciobarbus esocinus	
27	Yellowfin barbell	Freshwater	Luciobarbus	Vulnerable (20-VU)
28	Binni	Freshwater	xanthopterus Mesopotamichthys	4
40	DIIIII	riesnwater	sharpeyi	
29	Smoothnose	Marine	Rhynchobatus laevis	1
	wedgefish	1/1011110	In ynchobains actis	
30	Arabian Scad	Marine	Trachurus indicus	1
31	Smooth Hammerhead	Marine	Sphyrna zygaena	
32	Porcupine Ray	Marine	Urogymnus asperrimus	
33	Blotched Fantail Ray	Marine	Taeniurops meyeni	
34	Clubnose Guitarfish	Marine	Glaucostegus thouin	
35	Spotted Eagle Ray	Marine	Aetobatus ocellatus	
36	Kiss-lip himri	Freshwater	Carasobarbus kosswigi	1
37	Scaly whipray	Marine	Brevitrygon walga	
38	Spinner shark	Marine	Carcharhinus brevipinna	
39	Whitecheek shark	Marine	Carcharhinus dussumieri	1
40	Bull shark	Marine	Carcharhinus leucas	4
41	Blacktip shark	Marine	Carcharhinus limbatus	4
42	Blacktip reef shark	Marine	Carcharhinus	
42	0		melanopterus	4
43	Spot-tail shark	Marine	Carcharhinus sorrah	4
44	Yellowfin hind	Marine	Cephalopholis hemistiktos	
45	Arabian carpetshark	Marine	Chiloscyllium arabicum	4 1
<b>4</b> 6	Grey bambooshark	Marine	Chiloscyllium griseum	1
47	Duskytail grouper	Marine	Epinephelus bleekeri	1
48	Orange-spotted	Marine	Epinephelus coioides	Near Threatened (23-NT)
-	grouper		r ····r	
49	Spinycheek grouper	Marine	Epinephelus diacanthus	1
50	Malabar grouper	Marine	Epinephelus malabaricus	]
51	Smallscaled grouper	Marine	Epinephelus polylepis	
52	Tiger shark	Marine	Galeocerdo cuvier	
53	Long-tailed butterfly ray	Marine	Gymnura poecilura	
54	Cowtail stingray	Marine	Pastinachus sephen	1
55	Narrow-barred	Marine	Scomberomorus	1
	Spanish mackerel		commerson	
56	Indian Mackerel	Marine	Rastrelliger kanagurta	1
57	Blue Shark	Marine	Prionace glauca	1
58	Spotted Eagle Ray	Marine	Aetobatus narinari	1

59	Pearly hairtail	Freshwater	&	Trichiurus auriga
		Marine		

(E)List of Iraq's threatened plants (including endemic plants) according to Miller and Neale. (2015), and IUCN red list of Iraq.

Total of Globally endemic threatened plants recorded in Iraq is 99 (8 CR; 27 En; 57 VU; 6 NT).

No.	Scientific Name	IUCN Red List criteria
1	Ferula shehbaziana	
2	Pimpinella hadacii	
3	Onosma hawramanensis	
4	Hesperis novakii	Critically Endangered (8-
5	Cousinia qandilica	CR)
6	Tulipa kurdica	
7	Himantoglossum hircinum	
8	Vicia singarensis	
9	Leutea rechingeri	
10	Arum hainesii	
11	Myosotis kurdica	
12	Cicer bijugum	
13	Astragalus acetabulosus	
14	Camelinopsis kurdica	
15	Achillea aleppica	
16	Anthemis hamrinensis	
17	Centaurea alveicola	
18	Cousinia acanthophysa	
19	Cousinia algurdina	
20	Cousinia carduchorum	
21	Cousinia inflata	
22	Crepis kurdica	Endangered (27-EN)
23	Staehelina kurdica	
24	Marrubium eriocephalum	
25	Astragalus chionobiiformis	
26	Astragalus dendroproselius	
27	Astragalus helgurdensis	
28	Astragalus leiophyllus	
29	Astragalus pseudofragrans	
30	Astragalus pushtashanicus	
31	Alchemilla kurdica	
32	Galium qaradaghense	
33	Rhynchocorys elephas	
34	Scrophularia atroglandulosa	
35	Verbascum arbelense	
36	Ferulago abbreviata	
37	Pimpinella kurdica	
38	Pimpinella nephrophylla	
39	Turgenia lisaeoides	
40	Heliotropium albo- villosum	Vulnerable (57-VU)
41	Heliotropium confertiflorum	
42	Onosma angustiloba	
43	Onosma qandilica	
44	Onosma striata	

	1	1
45	Onosma sulaimaniaca	
46	Onosma wheeler-hainesii	
47	Hesperis blakelockii	
48	Paronychia mesopotamica	
49	Petrorhagia sarbaghiae	
50	Anthemis micrantha	4
51	Anthemis plebeia	
52	Centaurea elegantissima	4
53	Centaurea foveolata	4
54	Centaurea fusiformis	4
55	Centaurea gudrunensis	-
56	Centaurea longipedunculata	-
57	Cousinia mazu-shirinensis	-
58	Cousinia odontolepis	-
59	Echinops amoenus	4
60	Echinops armatus	4
61	Echinops candelabrum	4
62	Echinops faucicola	4
63 64	Echinops nitens	-
04 65	Echinops rectangularis	-
05 66	Pterocephalus laxus Eragrostis boriana	-
67	Nepeta autraniana	-
68	Scutellaria porphyrantha	-
<u>69</u>	Stachys fragillima	-
70	Stachys graveolens	1
70	Stachys graveotens	-
72	Thymus neurophyllus	
73	Allium calocephalum	1
74	Allium notabile	
75	Bellevalia parva	
76	Eremurus rechingeri	1
77	Fritillaria crassifolia	]
78	Linum velutinum	
79	Astragalus baijensis	
80	Astragalus gillettii	
81	Astragalus sarae	
82	Astragalus zoharyi	
83	Vavilovia formosa	
84	Acantholimon astragalinum	
85	Pteropyrum noeanum	
86	Delphinium micranthum	
87	Asperula comosa	4
88	Asperula friabilis	4
<u>89</u>	Galium hainesii	4
90	Scrophularia sulaimanica	4
<u>91</u>	Parietaria rechingeri	4
92	Vitis hissarica	
<u>93</u>	Bunium avromanum	4
94	Pimpinella zagrosica	4
95 06	Cousinia gigantosphaera	Near Threatened (7-NT)
96 97	Cousinia macrolepis	
97 98	Astragalus lobophorus	4
90	Astragalus porphyrodon	

99 Carex iraqensis

(F)List of globally threatened invertebrate of Iraq according to IUCN red list of Iraq

Total of Globally threatened Anthozoa species recorded in Iraq is 40 (13 VU; 27 NT)

Total of Globally threatened insecta species recorded in Iraq is 6 (3 VU; 3 NT).

No.	Scientific Name	IUCN Red list criteria
1	Parnassius Apollo	
2	Brachythemis fuscopalliata	Vulnerable (3-VU)
3	Onychogomphus flexuosus	
4	Archon apollinus	
5	Gymnopleurus sturmi	Near Threatened (3-NT)
6	Libellula pontica	

#### Total of Globally threatened bivalvia species recorded in Iraq is 3 (1 EN; 2 NT).

No.	Scientific Name	IUCN Red list criteria
1	Unio crassus	Endangered (1-EN)
2	Anodonta vescoiana	Near Threatened (2 NT)
3	Leguminaia wheatleyi	Near Threatened (2-NT)

### (G)List of the national threatened vertebrate fauna of Iraq.

No.	Common name	Scientific name	IUCN status	National status/note	References
A. Ma	ammals		•		
1	Gray Wolf	Canis lupus	LC	Threatened-illegal hunting and trapping	Wildlife Protection Law No.17 issued 15 <sup>th</sup> Feb. 2010
2	Rüppell's fox	Vulpes ruppelli	LC	Threatened-illegal hunting and trapping	Wildlife Protection Law No.17 issued 15 <sup>th</sup> Feb. 2010
3	Brown Bear	Ursus arctos	LC	Threatened-illegal hunting and trapping	Omar Al-Sheikhly pers. comm Nov. 2018
4	European otter	Lutar lutra	NT	Threatened-illegal hunting and trapping/conflict with fishermen	Wildlife Protection Law No.17 issued 15 <sup>th</sup> Feb. 2010
5	Smooth-coated otter	Lutra perspicillata	VU	Threatened-illegal hunting and trapping/conflict with fishermen	Wildlife Protection Law No.17 issued 15 <sup>th</sup> Feb. 2010
6	Stripped hyaena	Hyaena hyaena	NT	Threatened-illegal hunting and trapping	Wildlife Protection Law No.17 issued 15 <sup>th</sup> Feb. 2010
7	Sand Cat	Felis margarita	LC	Threatened-illegal hunting and trapping	Omar Al-Sheikhly pers. comm Nov. 2018
8	Jungle Cat	Felis chaus	LC	Threatened-illegal hunting and trapping	Omar Al-Sheikhly pers. comm Nov. 2018
9	Persian Leopard	Panthera pardus saxicolor	VU	Threatened-illegal hunting/conflict with locals	Wildlife Protection Law No.17 issued 15 <sup>th</sup> Feb. 2010

-		1			1
10	Goitred Gazelle	Gazella subgutturosa	VU	Threatened-illegal hunting and trapping	Wildlife Protection Law No.17 issued 15 <sup>th</sup> Feb. 2010
		suoguitutosu			
11	Wild goat	Capra aegagrus	VU	Threatened-illegal	Wildlife Protection Law
-	8			hunting and trapping	No.17 issued 15 <sup>th</sup> Feb. 2010
12	Mouflon	Ovis orientalis	VU	Threatened-illegal	Wildlife Protection Law
12	Wiounon	gmelini	•0	hunting and trapping	No.17 issued 15 <sup>th</sup> Feb. 2010
13	European Roe	Capreolus	LC	Threatened-illegal	Omar Al-Sheikhly pers.
15	Deer	capreolus	LC	hunting and trapping	comm Nov. 2018
				Threatened-illegal	
1.4	Caucasian	Sciurus (Tenes)	LC	hunting and	Wildlife Protection Law
14	Squirrel	anomalus		trapping/wildlife	No.17 issued 15 <sup>th</sup> Feb. 2010
	. 1.			trafficking	
	Lesser Egyptian			Threatened-illegal	Omar Al-Sheikhly pers.
15	Georba	Jaculus jaculus	LC	hunting and trapping	comm Nov. 2018
	Indian Crested	Hystrix (Hystrix)		Threatened-illegal	Omar Al-Sheikhly pers.
16	Porcupine	indica	LC	hunting and trapping	comm Nov. 2018
	Indo-Pacific	inuicu		Threatened-illegal	comm. 100v. 2018
17	Bottlenose	Tuniona adunana	DD	6	Omar Al-Sheikhly pers.
1/		Tursiops aduncus	DD		comm Nov. 2018
	Dolphin			fishermen	
		Balaenoptera musculus	EN	Threatened-illegal	Wildlife Protection Law
18	Blue Whale			hunting/conflict with	No.17 issued $15^{\text{th}}$ Feb. 2010
		musculus		fishermen	10.17 155000 15 105.2010
		Balamontera		Threatened-illegal	Omar Al-Sheikhly pers.
19	Bryde's Whale	Balaenoptera edeni	LC	hunting/conflict with	comm., Nov. 2018
				fishermen	comm. Nov. 2018
	Uummhoolr	Magantana	LC	Threatened-illegal	Omen Al Sheilthly
20	Humpback Whale	ck Megaptera novaeangliae		hunting/conflict with	Omar Al-Sheikhly pers.
				fishermen	comm Nov. 2018

**B.** Birds (status measurement was based on regular reports/observations of illegal hunting/trapping of bird species listed in Wildlife Protection Law No.17, literatures, interviews/observations at local animal markets, hunting association reports, and social media.

associ	iation reports, ana so	ciai meaia.			
1	Great crested	Podiceps	LC	Threatened-illegal	Wildlife Protection Law
1	grebe	cristatus	LC	hunting and trapping	No.17 issued 15 <sup>th</sup> Feb. 2010
2	African Darter	Anhinga rufa	LC	Threatened-illegal	Wildlife Protection Law
2		Anningu ruju		hunting and trapping	No.17 issued 15 <sup>th</sup> Feb. 2010
3	Great cormorant	Phalacrocorax	LC	Threatened-illegal	Omar Al-Sheikhly pers.
3	Ofeat cormorant	carbo		hunting and trapping	comm. Nov. 2018
4	Pygmy Cormorant	Microcarbo	LC	Threatened-illegal	Omar Al-Sheikhly pers.
4	r ygnry Cormorant	pygmaeus	LC	hunting and trapping	comm. Nov. 2018
					Wildlife Protection Law
5	Western Reef heron	Egretta gularis	LC	No recent report/status	No.17 issued 15 <sup>th</sup> Feb. 2010;
5				uncertain	Omar Al-Sheikhly pers.
					comm. Nov. 2018
6	Goliath heron	Ardoa goliath	LC	Threatened-illegal	Wildlife Protection Law
0	Gonath heron	Ardea goliath	LC	hunting and trapping	No.17 issued 15 <sup>th</sup> Feb. 2010
7	Eurasian	Platalea	LC	Threatened-illegal	Omar Al-Sheikhly pers.
/	Spoonbill	leucorodia		hunting and trapping	comm. Nov. 2018
8	Grey heron	Ardea cinerea	LC	Threatened-illegal	Omar Al-Sheikhly pers.
0		Arueu cinereu		hunting and trapping	comm. Nov. 2018
9	Purple Heron	Ardea purpurea	LC	Threatened-illegal	Omar Al-Sheikhly pers.
2		лией ригригей		hunting and trapping	comm. Nov. 2018
10	Greta White Egret	Ardea alba	LC	Threatened-illegal	Omar Al-Sheikhly pers.
10	Greta white Egret	Arueu uidu		hunting and trapping	comm. Nov. 2018

11	Eurasian Spoonbill	Platalea leucorodia	LC	Threatened-illegal hunting and trapping	Omar Al-Sheikhly pers. comm. Nov. 2018
12	Bald ibis	Geroniticus eremita	LC	Rare species- No recent report/status uncertain	Wildlife Protection Law No.17 issued 15 <sup>th</sup> Feb. 2010; Omar Al-Sheikhly pers. comm Nov. 2018
13	Sacred ibis	Threskiornis acethiopicus	LC	Threatened-illegal hunting and trapping	Wildlife Protection Law No.17 issued 15 <sup>th</sup> Feb. 2010
14	Glossy ibis	Plegadis falcinellus	LC	Threatened-illegal hunting and trapping	Omar Al-Sheikhly pers. comm. Nov. 2018
15	Great White pelican	Pelecanus onocrotalus	LC	Threatened-illegal hunting and trapping	Omar Al-Sheikhly pers. comm. Nov. 2018
16	Mute swan	Gygnus olor	LC	Threatened-illegal hunting and trapping	Wildlife Protection Law No.17 issued 15 <sup>th</sup> Feb. 2010
17	Greylag goose	Anser anser	LC	Threatened-illegal hunting and trapping	Omar Al-Sheikhly pers. comm. Nov. 2018
18	Greater White- fronted goose	Anser albifrons	LC	Threatened-illegal hunting and trapping	Omar Al-Sheikhly pers. comm. Nov. 2018
19	Lesser White- fronted goose	Anser erythropus	VU	Threatened-illegal hunting and trapping	Omar Al-Sheikhly pers. comm. Nov. 2018
20	Whooper Swan	Cygnus cygnus	LC	Threatened-illegal hunting and trapping	Omar Al-Sheikhly pers. comm. Nov. 2018
21	Bewicki's swam	Cygnus columbianus	LC	Threatened-illegal hunting and trapping	Wildlife Protection Law No.17 issued 15 <sup>th</sup> Feb. 2010
22	Ruddy shelduck	Tadoma ferruginea	LC	Threatened-illegal hunting and trapping	Wildlife Protection Law No.17 issued 15 <sup>th</sup> Feb. 2010
23	Common shelduck	Tadorna tadorna	LC	Threatened-illegal hunting and trapping	Omar Al-Sheikhly pers. comm. Nov. 2018
24	Marbled teal	Marmaronetta anguistriostns	VU	Threatened-illegal hunting and trapping	Wildlife Protection Law No.17 issued 15 <sup>th</sup> Feb. 2010
25	Eurasian Wigeon	Mareca penelope	LC	Threatened-illegal hunting and trapping	Omar Al-Sheikhly pers. comm. Nov. 2018
26	Northern Shoveler	Anas clypeata	LC	Threatened-illegal hunting and trapping	Omar Al-Sheikhly pers. comm. Nov. 2018
27	Gadwall	Mareca strepera	LC	Threatened-illegal hunting and trapping	Omar Al-Sheikhly pers. comm. Nov. 2018
28	Mallard	Anas platyrhynchos	LC	Threatened-illegal hunting and trapping	Omar Al-Sheikhly pers. comm. Nov. 2018
29	Northern Pintail	Anas acuta	LC	Threatened-illegal hunting and trapping	Omar Al-Sheikhly pers. comm. Nov. 2018
30	Garganey	Spatula querquedula	LC	Threatened-illegal hunting and trapping	Omar Al-Sheikhly pers. comm. Nov. 2018
31	Eurasian teal	Anas crecca	LC	Threatened-illegal hunting and trapping	Omar Al-Sheikhly pers. comm. Nov. 2018
32	Red-crested Pochard	Netta rufina	LC	Threatened-illegal hunting and trapping	Omar Al-Sheikhly pers. comm. Nov. 2018
33	Common Pochard	Aythya ferina	VU	Threatened-illegal hunting and trapping	Omar Al-Sheikhly pers. comm. Nov. 2018
34	Ferruginous duck	Aythya nyroca	NT	Threatened-illegal hunting and trapping	Omar Al-Sheikhly pers. comm. Nov. 2018
35	Tufted duck	Aythya fuligula	LC	Threatened-illegal hunting and trapping	Omar Al-Sheikhly pers. comm. Nov. 2018
36	White-headed Duck	Oxyura leucocephala	EN	Threatened-illegal hunting and trapping	Omar Al-Sheikhly pers. comm. Nov. 2018

1				Ι		
37	Greater Flamingo	Phoenicopterus roseus	LC	Threatened-illegal hunting and trapping	Omar Al-Sheikhly comm Nov. 2018	pers.
38	Black Stork	Ciconia nigra	LC	Threatened-illegal hunting and trapping	Omar Al-Sheikhly comm Nov. 2018	pers.
39	Black-winged Kite	Elanus caeruleus	LC	Threatened-illegal hunting and trapping	Omar Al-Sheikhly comm Nov. 2018	pers.
40	Black Kite	Milvus migrans	LC	Threatened-illegal hunting and trapping	Omar Al-Sheikhly comm Nov. 2018	pers.
41	Western marsh Harrier	Circus aeruginosus	LC	Threatened-illegal hunting and trapping		pers.
42	Hen harrier	Circus cyaneus	LC	Threatened-illegal hunting and trapping		pers.
43	Pallid harrier	Circus macrourus	NT	Threatened-illegal hunting and trapping	Omar Al-Sheikhly comm Nov. 2018	pers.
44	Montagu's harrier	Circus pygargus	LC	Threatened-illegal hunting and trapping	Omar Al-Sheikhly comm Nov. 2018	pers.
45	White-tailed Sea-eagle	Haliaeetus albicilla	LC	No recent report/status uncertain	Wildlife Protection No.17 issued 15 <sup>th</sup> Feb. 2 Omar Al-Sheikhly comm Nov. 2018	Law 2010; pers.
46	Griffon vulture	Gups fulvus	LC	Threatened-illegal hunting and trapping	Wildlife Protection No.17 issued 15 <sup>th</sup> Feb. 2 Omar Al-Sheikhly comm Nov. 2018	Law 2010; pers.
47	Cinereous vulture	Aegypius monachus	NT	Threatened-illegal hunting and trapping	Omar Al-Sheikhly comm Nov. 2018	pers.
48	Egyptian Vulture	Neophron percnopterus	EN	Threatened-illegal hunting and trapping	Omar Al-Sheikhly comm Nov. 2018	pers.
49	Short-toed Snake Eagle	Circaetus gallicus	LC	Threatened-illegal hunting and trapping	Omar Al-Sheikhly comm Nov. 2018	pers.
50	Eurasian Sparrowhawk	Accipiter nisus	LC	Threatened-illegal hunting and trapping		pers.
51	Levant Sparrowhawk	Accipiter brevipes	LC	Threatened-illegal hunting and trapping		pers.
52	Northern Goshawk	Accipiter gentilis	LC	Threatened-illegal hunting and trapping		pers.
53	Steppe Buzzard	Buteo buteo	LC	Threatened-illegal hunting and trapping		pers.
54	Long-legged Buzzard	Buteo rufinus	LC	Threatened-illegal hunting and trapping	Omar Al-Sheikhly comm Nov. 2018	pers.
55	Greater Spotted Eagle	Clanga clanga	VU	Threatened-illegal hunting and trapping	Omar Al-Sheikhly comm Nov. 2018; Sheikhly et al. 2018	pers. Al-
56	Eastern imperial Eagle	Aquila heliaca	VU	Threatened-illegal hunting and trapping	Omar Al-Sheikhly comm Nov. 2018; Sheikhly et al. 2018	pers. Al-
57	Steppe Eagle	Aquila nipalensis	EN	Threatened-illegal hunting and trapping	Omar Al-Sheikhly comm Nov. 2018; Sheikhly et al. 2018	pers. Al-
58	Golden eagle	Aquila chrysaaetos	LC	No recent report/status uncertain	Wildlife Protection No.17 issued 15 <sup>th</sup> Feb. 20	Law 010
59	Booted Eagle	Hieraaetus pennatus	LC	Threatened-illegal hunting and trapping	Omar Al-Sheikhly comm Nov. 2018	pers.
60	Common Kestrel	Falco tinnunculus	LC	Threatened-illegal hunting and trapping	Omar Al-Sheikhly comm Nov. 2018	pers.

61	Lesser kestrel	Falco naumanni	LC	Threatened-illegal hunting and trapping	Omar Al-Sheikhly pers. comm Nov. 2018
62	Merlin	Falco columbarius	LC	Threatened-illegal hunting and trapping	Omar Al-Sheikhly pers. comm. Nov. 2018
63	Eurasian Hobby	Falco subbuteo	LC	Threatened-illegal hunting and trapping	Omar Al-Sheikhly pers. comm. Nov. 2018
64	Lanner falcon	Falco biarmicus	LC	Threatened-illegal hunting and trapping	Wildlife Protection Law No.17 issued 15 <sup>th</sup> Feb. 2010
65	Saker falcon	Falco cherrug	EN	Threatened-illegal hunting and trapping	Wildlife Protection Law No.17 issued 15 <sup>th</sup> Feb. 2010
66	Peregrine falcon	Falco peregrinus	LC	Threatened-illegal hunting and trapping	Omar Al-Sheikhly pers. comm. Nov. 2018
67	Barbary falcon	Falco peregrinus pelegrinoides	LC	Threatened-illegal hunting and trapping	Omar Al-Sheikhly pers. comm Nov. 2018
68	Snowcock	Tetyraogallus caspius	LC	No recent report/status uncertain	Wildlife Protection Law No.17 issued 15 <sup>th</sup> Feb. 2010; Omar Al-Sheikhly pers. comm Nov. 2018
69	Chucker partridge	Alectoris chuckar	LC	Threatened-illegal hunting and trapping	Wildlife Protection Law No.17 issued 15 <sup>th</sup> Feb. 2010
70	See see partridge	Ammoperdix griseogulanris	LC	Threatened-illegal hunting and trapping	Wildlife Protection Law No.17 issued 15 <sup>th</sup> Feb. 2010
71	Black partridge	Francolinus Francolinus	LC	Threatened-illegal hunting and trapping	Wildlife Protection Law No.17 issued 15 <sup>th</sup> Feb. 2010
72	Purple gallinule	Porphrio porphyrio	LC	Threatened-illegal hunting and trapping	Wildlife Protection Law No.17 issued 15 <sup>th</sup> Feb. 2010
73	Common Moorhen	Gallinula chloropus	LC	Threatened-illegal hunting and trapping	Omar Al-Sheikhly pers. comm Nov. 2018
74	Common crane	Grus grus	LC	Threatened-illegal hunting and trapping	Wildlife Protection Law No.17 issued 15 <sup>th</sup> Feb. 2010
75	Demoiselle Crane	Anthropoides virgo	LC		
76	Little bustard	Tetrax tetrax	NT	Threatened-illegal hunting and trapping	Wildlife Protection Law No.17 issued 15 <sup>th</sup> Feb. 2010
77	Houbara bustard	Chlamydotis undulata	VU	Threatened-illegal hunting and trapping	Wildlife Protection Law No.17 issued 15 <sup>th</sup> Feb. 2010
78	Great bustard	Otis tarda	VU	Threatened-illegal hunting and trapping	Wildlife Protection Law No.17 issued 15 <sup>th</sup> Feb. 2010
79	Slender-billed curlew	Numenius tenuirosrtis	CR	Rare species- No recent report/status uncertain	Wildlife Protection Law No.17 issued 15 <sup>th</sup> Feb. 2010; Omar Al-Sheikhly pers. comm Nov. 2018
80	Sociable Lapwing	Vanellus gregarius	CR	Threatened-illegal hunting and trapping	Omar Al-Sheikhly pers. comm Nov. 2018
81	Slender-billed Gull	Larus genei	LC	Threatened-illegal hunting and trapping	Omar Al-Sheikhly pers. comm. Nov. 2018
82	Common Black- headed gull	Larus ridibundus	LC	Threatened-illegal hunting and trapping	Omar Al-Sheikhly pers. comm Nov. 2018
83	Armenian Gull	Larus armenicus	NT	Threatened-illegal hunting and trapping	Omar Al-Sheikhly pers. comm Nov. 2018
84	Caspian gull	Larus cachinnans	LC	Threatened-illegal hunting and trapping	Omar Al-Sheikhly pers. comm. Nov. 2018
85	Pin-tailed Sandgrouse	Pterocles alchata	LC	Threatened-illegal hunting and trapping	Omar Al-Sheikhly pers. comm. Nov. 2018

86	Spotted Sandgrouse	Pterocles senegallus	LC	Threatened-illegal hunting and trapping	Omar Al-Sheikhly comm Nov. 2018	pers.
87	Black-bellied Snadgrouse	Pterocles orientalis	LC	Threatened-illegal hunting and trapping	Omar Al-Sheikhly comm Nov. 2018	pers.
88	Stock dove	Colhmba oenas	LC	No recent report/status uncertain	Wildlife Protection No.17 issued 15 <sup>th</sup> Feb. Omar Al-Sheikhly comm Nov. 2018	Law 2010; pers.
89	European turtle dove	Streptopelia turtur	VU	Threatened-illegal hunting and trapping	Omar Al-Sheikhly comm Nov. 2018	pers.
90	Rose-ringed parakeet	Psittacula krameri	LC	Threatened-illegal hunting and trapping	Omar Al-Sheikhly comm Nov. 2018	pers.
91	Eagle owl	Bubo bubo	LC	Threatened-illegal hunting and trapping	Wildlife Protection No.17 issued 15 <sup>th</sup> Feb. 2	Law 2010
92	Pharaoh eagle owl	Bubo ascalaphus	LC	Threatened-illegal hunting and trapping	Omar Al-Sheikhly comm Nov. 2018	pers.
93	Short-eared owl	Asio flammeus	LC	Threatened-illegal hunting and trapping	Omar Al-Sheikhly comm Nov. 2018	pers.
94	Northern Long- eared owl	Asio otus	LC	Threatened-illegal hunting and trapping	Omar Al-Sheikhly comm Nov. 2018	pers.
95	Common Barn owl	Tyto alba	LC	Threatened-illegal hunting and trapping	Omar Al-Sheikhly comm Nov. 2018	pers.
96	Pallid scops owl	Otus brucei	LC	Threatened-illegal hunting and trapping	Omar Al-Sheikhly comm Nov. 2018	pers.
97	Indian roller	Coracias benghalensis	LC	Threatened-illegal hunting and trapping	Omar Al-Sheikhly comm Nov. 2018	pers.
98	Common Hoopoe	Upupa epops	LC	Threatened-illegal hunting and trapping	Omar Al-Sheikhly comm Nov. 2018	pers.
99	White-throated kingfisher	Halcyon smyrnensis	LC	Threatened-illegal hunting and trapping	Omar Al-Sheikhly comm Nov. 2018	pers.
100	Blue-cheeked Bee eater	Merops persicus	LC	Threatened-illegal hunting and trapping	Omar Al-Sheikhly comm Nov. 2018	pers.
101	European Bee eater	Merops apiaster	LC	Threatened-illegal hunting and trapping	Omar Al-Sheikhly comm Nov. 2018	pers.
102	Syrian woodpecker	Dendrocopos syriacus	LC	Threatened-illegal hunting and trapping	Wildlife Protection No.17 issued 15 <sup>th</sup> Feb. 2	Law 2010
103	Eurasian magpie	Pica pica	LC	Threatened-illegal hunting and trapping	Omar Al-Sheikhly comm Nov. 2018	pers.
104	Mesopotamian Crow	Corvus cornix capellanus	LC	Threatened-illegal hunting and trapping	Omar Al-Sheikhly comm Nov. 2018	pers.
105	Brown-necked raven	Corvus ruficollis	LC	Threatened-illegal hunting and trapping	Omar Al-Sheikhly comm Nov. 2018	pers.
106	Black – crowned finch lark	Eremopterix nigriceps		No recent report/status uncertain	Wildlife Protection No.17 issued 15 <sup>th</sup> Feb. Omar Al-Sheikhly comm Nov. 2018	Law 2010; pers.
107	Crested lark	Galerida cristata	LC	Threatened-illegal hunting and trapping	Omar Al-Sheikhly comm Nov. 2018	pers.
108	Bimaculated lark	Melanocorypha bimaculata	LC	Threatened-illegal hunting and trapping	Omar Al-Sheikhly comm Nov. 2018	pers.
109	Calandra lark	Melanocorypha calandra	LC	Threatened-illegal hunting and trapping	Omar Al-Sheikhly comm Nov. 2018	pers.
110	Greater short-toed lark	Calandrella brachydactyla	LC	Threatened-illegal hunting and trapping	Omar Al-Sheikhly comm. Nov. 2018	pers.

111	Croy Hypogolius	Hypocolius	LC	Threatened-illegal	Wildlife Protection Law
111	Grey Hypocolius	ampelinus	LC	hunting and trapping	No.17 issued 15th Feb. 2010
112	White-eared	<u>Pycnonotus</u>	LC	Threatened-illegal	Omar Al-Sheikhly pers.
112	bulbul	<u>leucotis</u>	LC	hunting and trapping	comm Nov. 2018
113	Basra reed warbler	Acrocephalus griseldis	EN	No recent report/status uncertain	Wildlife Protection Law No.17 issued 15 <sup>th</sup> Feb. 2010; Omar Al-Sheikhly pers. comm Nov. 2018
114	Long-tailed tit	Aegithalos caudatus	LC	No recent report/status uncertain	Wildlife Protection Law No.17 issued 15 <sup>th</sup> Feb. 2010; Omar Al-Sheikhly pers. comm Nov. 2018
115	Common myna	Acridotheres tristis	LC	Threatened-illegal hunting and trapping- Introduced species	Omar Al-Sheikhly pers. comm Nov. 2018
116	Refous-tailed Bush robin	Cercotrichas galactotes	LC	Threatened-illegal hunting and trapping	Omar Al-Sheikhly pers. comm Nov. 2018
117	European robin	Erithacus rubecula	LC	Threatened-illegal hunting and trapping	Omar Al-Sheikhly pers. comm Nov. 2018
118	Dead Sea Sparrow	Passer moabiticus	LC	Threatened-illegal hunting and trapping	Omar Al-Sheikhly pers. comm Nov. 2018
119	Spanish Sparrow	Passer hispaniolensis	LC	Threatened-illegal hunting and trapping	Omar Al-Sheikhly pers. comm Nov. 2018
120	Goldfinch	Carduelis carduelis	LC	Threatened-illegal hunting and trapping	Wildlife Protection Law No.17 issued 15 <sup>th</sup> Feb. 2010
121	European Greenfinch	Chloris chloris	LC	Threatened-illegal hunting and trapping	Omar Al-Sheikhly pers. comm Nov. 2018
122	Desert finch	Rhodospiza obsoleta	LC	Threatened-illegal hunting and trapping	Omar Al-Sheikhly pers. comm Nov. 2018
123	Trumpeter finch	Bucanetes githagineus	LC	No recent report/status uncertain	Wildlife Protection Law No.17 issued 15 <sup>th</sup> Feb. 2010; Omar Al-Sheikhly pers. comm Nov. 2018
124	Black-headed bunting	Emberiza melanocephala	LC	Threatened-illegal hunting and trapping	Omar Al-Sheikhly pers. comm Nov. 2018
C. Re					
1	Desert monitor	Varanus griseus	Not assessed	Threatened-illegal hunting and trapping	Wildlife Protection Law No.17 issued 15 <sup>th</sup> Feb. 2010
2	Spiny - tailed lizard	Uromastyx aegyptius	Not assessed	Threatened-illegal hunting and trapping	Wildlife Protection Law No.17 issued 15 <sup>th</sup> Feb. 2010
3	Common Tortoise	Testudo graeca	VU	Threatened-illegal hunting and trapping	Wildlife Protection Law No.17 issued 15 <sup>th</sup> Feb. 2010
4	Caspian water turtle	Mauremys caspica	Not assessed	Threatened-illegal hunting and trapping	Omar Al-Sheikhly pers. comm Nov. 2018
5	Hawk's – bill turtle	Eretmochelys imbricata	CR	Threatened-illegal hunting and trapping	Wildlife Protection Law No.17 issued 15 <sup>th</sup> Feb. 2010
6	Euphrates Soft- shellturtle	Rafetus euphraticus	EN	Threatened-illegal hunting and trapping	Wildlife Protection Law No.17 issued 15 <sup>th</sup> Feb. 2010
7	the long-nosed worm snake or hook-snouted worm snake	Leptotyphlops macrorhynchus	LC	Threatened-illegal hunting and trapping	Wildlife Protection Law No.17 issued 15 <sup>th</sup> Feb. 2010

0	x 1. 11	<b></b>	Not	Threatened-illegal	Omar Al-Sheikhly pers.
8	Javelin sand boa	Eryx jaculus	assessed	hunting and trapping	comm Nov. 2018
9	Tessellated Water	Natrix tessellata	LC	Threatened-illegal	Omar Al-Sheikhly pers.
9	Snake		I.C.	hunting and trapping	comm Nov. 2018
10	Large Whip Snake	Dolichophis	LC	Threatened-illegal	Omar Al-Sheikhly pers.
10		jugularis		hunting and trapping	comm Nov. 2018
11	Levantine viper or	Macrovipera	Not	Threatened-illegal	Omar Al-Sheikhly pers.
	blunt-nosed viper	lebetina	assessed	hunting and trapping	comm Nov. 2018
12	Persian horned	<i>Pseudocerastes</i>	LC	Threatened-illegal	Omar Al-Sheikhly pers.
	viper Field's Horned	persicus Pseudocerastes		hunting and trapping Threatened-illegal	comm Nov. 2018 Omar Al-Sheikhly pers.
13	Viper	fieldi	LC	hunting and trapping	Omar Al-Sheikhly pers. comm Nov. 2018
D An	nphibians	jieiui		nunning and trapping	comm. Nov. 2018
				Threatened-illegal	Wildlife Protection Law
1	Brusa Frog	Rana camerani	LC	hunting and trapping	No.17 issued 15 <sup>th</sup> Feb. 2010
				Threatened-illegal	Wildlife Protection Law
2	Pakistan Toad	Bufo surdus	LC	hunting and trapping	No.17 issued 15 <sup>th</sup> Feb. 2010
-				Threatened-illegal	Wildlife Protection Law
3	Eastern Spadefoot	Pelobates syriacus	LC	hunting and trapping	No.17 issued 15 <sup>th</sup> Feb. 2010
		Neurergus		Threatened-illegal	Wildlife Protection Law
4	Lake Urmia Newt	crocatus	VU	hunting and trapping	No.17 issued 15 <sup>th</sup> Feb. 2010
~		Neurergus	CD	Threatened-illegal	Wildlife Protection Law
5	Kurdistan Newt	microspilotus	CR	hunting and trapping	No.17 issued 15 <sup>th</sup> Feb. 2010
E. Fis	shes				
1	Irog blind barb	Typhlogarra	CR	Threatened-illegal	Wildlife Protection Law
1	Iraq blind barb	widdowsoni	CK	hunting and trapping	No.17 issued 15 <sup>th</sup> Feb. 2010
		Caecocypris		Threatened-illegal	Wildlife Protection Law
2	Haditha Cavefish	basimi	CR	hunting and trapping	No.17 issued 15 <sup>th</sup> Feb. 2010
3		Luciobarbus	LC	Threatened-illegal	Wildlife Protection Law
5		esocinus	20	hunting and trapping	No.17 issued 15 <sup>th</sup> Feb. 2010
4	Binni	Mesopotamichthys	VU	Threatened-illegal	Wildlife Protection Law
-		sharpeyi		hunting and trapping	No.17 issued 15 <sup>th</sup> Feb. 2010
5	Mesopotamian	Carasobarbus	VU	Threatened-illegal	Wildlife Protection Law
	himri	luteus		hunting and trapping	No.17 issued 15 <sup>th</sup> Feb. 2010
6	Berzem	Luciobarbus	DD	Threatened-illegal	Wildlife Protection Law
		kersin		hunting and trapping	No.17 issued 15 <sup>th</sup> Feb. 2010
7	Gattan	Luciobarbus	VU	Threatened-illegal	Wildlife Protection Law
/	Gattali	xanthopterus	٧U	hunting and trapping	No.17 issued 15 <sup>th</sup> Feb. 2010
		липпортегиз			
8	Shabout	Arabibarbus	VU	Threatened-illegal	Wildlife Protection Law
0	Shabbut	grypus	•0	hunting and trapping	No.17 issued 15 <sup>th</sup> Feb. 2010
		Alburnoides		Threatened-illegal	Wildlife Protection Law
9	spirlin	bipunctatus	LC	hunting and trapping	No.17 issued 15 <sup>th</sup> Feb. 2010
		Chondrostoma			
10	Mesopotamian	regium	LC	Threatened-illegal	Wildlife Protection Law
-	nase	0		hunting and trapping	No.17 issued 15 <sup>th</sup> Feb. 2010
10		<b>7</b> · ·	Not	Threatened-illegal	Wildlife Protection Law
12		Leuciscus spurius	assessed	hunting and trapping	No.17 issued 15 <sup>th</sup> Feb. 2010
		Acanthobrama			
13	Long-spine Bream	centisquama	CR	Threatened-illegal hunting and trapping	Wildlife Protection Law No.17 issued 15 <sup>th</sup> Feb. 2010
				nunning and trapping	110.17 Issued 13 Feb. 2010
14	Hilsa	Tenualosa ilisha	LC	Threatened-illegal	Wildlife Protection Law
17	11130			hunting and trapping	No.17 issued 15 <sup>th</sup> Feb. 2010

### Annex 3

### **Biodiversity survey form**

#### 1. Site information

	Closest city		Province	
AM:	End survey time	PM:	Date	
sest point (start)	N:		E:	I
thest point (end)	N:		E:	
ent*	Main:		Secondary:	
KBA:	IBA:	IPA:	Others:	
vehicle	Walk:	Boat:	Monitoring tower:	Fixed point:
Binoculars:	Monitor:	Cameras:	Videos:	Others:
Nice:	Cloudy:	Partially cloudy:	Cloudy Foggy: rain:	Sandy:
1	sest point (start) thest point (end) ent* KBA: vehicle Binoculars:	AM:End survey timesest point (start)N:thest point (end)N:ent*Main:KBA:IBA:vehicleWalk:Binoculars:Monitor:	AM:End survey timePM:AM:End survey timePM:sest point (start)N:thest point (end)N:ent*Main:KBA:IBA:IPA:vehicleWalk:Boat:Binoculars:Monitor:Cameras:	AM:End survey timePM:Datesest point (start)N:E:thest point (end)N:E:thest point (end)N:Secondary:ent*Main:Secondary:KBA:IBA:IPA:others:Others:vehicleWalk:Boat:Monitoring tower:Monitoring tower:Binoculars:Monitor:Cameras:Videos:Cloudy:Partially cloudy:Cloudy:Partially cloudy:Cloudy

\*refer to appendix table no. 1

2. The environment threats\* of the site:

#### **Threat Categories**

Timing	Score	Severity
(0-3)	(0-3)	(0-3)

- 1 Agricultural Expansion and Intensification
- 2 Residential and Commercial Development
- Benergy Production and Mining (gravel mining, oil development, electrical towers, etc.)
- 4 Transportation & Service Corridors (development of roads and shipping corridors)
- 5 Over-exploitation, Persecution and Control (logging, hunting, over-fishing, etc.)
- Human Intrusions and Disturbance Effects related to non-consumption of 6 biological resources – recreational activities, war, military exercises, work and other activities
- 7 Natural Systems Modification (dams and changes water mgmt, filling in wetlands, drainage, dredging, canalizations)
- 8 Invasive or Other Problematic Species

- 9 Pollution (municipal and industrial waste and garbage, noise, air, light, & thermal pollution).
- 10 Geological Events (threats from catastrophic geological events)
- 11 Climate change, Severe weather, Drought, Floods
- 12 Other threats

\*For level of threats, refer to Appendix table no. 2

#### 3. Bird list

	Arabic name	Scientific name	It's status in site*	Type of the threat**	No
1					
2					
etc.					

\*status of Birds (resident, winter visitor, summer visitor, to have chicks, passing, stray)it may have more that characteristic \*\*Threatened kind (Overhunting with mentioning hunting kind, Destruction of the nests, chicks stealing, habitat destruction...etc.)

#### 4. Mammal list

	Arabic name	Scientific name	observation	Other methods of indication*	Type of threat**	No
1						
2						
etc.						

\*(foot print, den or terrier, The remains of prey, animal remains, local communities feedback)

\*\*(overhunting with the kind, Trading in its members, sold to the Zoo, destruction of its habitat.)

#### 5. Fish list

	Arabic name	Scientific name	Average length	Average weight	Type of the threat*	percentage
1						
2						
etc.						

\*(overfishing with mentioning the kind, hunting by accident, competition with other kind, destruction of natural habitats, climate change. etc.)

#### 6. Plant list

	Arabic name	Scientific name	Type of the threat*	Intensity of presence
1				
2				
etc.				

\*(overcutting, competitions with other kind, destruction of natural habitats, Climate Change)

### 7. Reptile and Amphibian list

	Arabic name	Scientific name	observation	Other methods of indication*	Type of the threat**	No
1						
2						
etc.						

\*(foot print, den or terrier, The remains of prey, animal remains, local communities feedback)

#### \*\*(overhunting with the kind, Trading in its members, sold to the Zoo, destruction of its habitat.)

. 8	6		· · · · · · · · · · · · · · · · · · ·
Responsible of the survey	1 -	2 -	3 -
and data filling			

#### Biodiversity Area Survey Supplement

Types of Environment	
Habitat Types	Description
Alpine	At 2750 to 3750 meters altitude
Thorn-cushion	At 1700 to 3000 meters altitude
Woodlands	Trees over 60 to 100% cover
Sparse Woodlands	Primarily herbaceous vegetation, Tree cover 10 to 25%
Shrub lands	Shrubs over 50 to 100% cover, Trees, if present, < 25% cover
Grasslands	Trees and shrubs, if present, <25% cover
Mixed Woodlands/brush/grasses	Equal cover trees, shrub and grasses
Agricultural	
Desert	Spares to Predominantly unvegetated
Seasonal Wetlands	Includes river, stream, canal, marsh or lake
Permanent Wetlands	Includes river, stream, canal, marsh or lake
Marine	

Threats account Timing of selected threats	Timing Score
Happening now	3
Likely in short term (within 4 years)	2
Likely in long term (beyond 4 years)	1
Past (and unlikely to return) and no longer limiting or No Threat	0
not evaluated	blank
Scope of selected threats	Scope score
Whole area/population (>90%)	3
Most of area/population (50-90%)	2
Some of area/few individuals (10% - 49%)	1
Small area/few individuals (<10%) or No Threat	0
not evaluated	blank
Severity of selected threat	Severity score
Rapid deterioration (>30% over 10 years or 3 generations, whichever is longer)	3
Moderate deterioration (10-30% over 10 years or 3 generations)	2
Slow deterioration (1-10% over 10 years or 3 generations)	1
No or imperceptible deterioration (<1% over 10 years) or No Threat	0
not evaluated	blank

Calculate the summed total value of the effect based on this survey work:

Value of the threatened effect = Timing level + Range level + Severity level

(0-2 low) (3-5 moderate) (6-7 High) (8-9 Very high)

## Annex 4

The list of invasive alien species published in the fifth national biodiversity report is updated based on reviewing the recent published literatures, some species are added and others deleted (refer to the updated list below which consist of 119 species).

### A. Flora (Total of 60 species: 56 terrestrial species and 4 Aquatic species).

No.	Type	Scientific Name	Common Name	Country/ Detailed	Occurrence	Provenance	Invasive	Establishment Method	Pathways of introduction	References
1. Te	rrestrial (Land	) Plants								
1	Land plant/grass	Panicum repens	Torpedo grass	Iraq	Established	Uncertain	Not specified	Unknown	Unknown	CABI Invasive Species Compendium, 2013
2	Land plant/grass	Paspalum distichum	Knotgrass	Iraq	Established	Alien	Not specified	Unknown	Unknown	CABI Invasive Species Compendium, 2013
3	Land plant/grass	Taraxacum croceum <sup>(1)</sup>	dandelion	Iraq	Established	Invasive	Invasive	Intentional	Unknown	CAB International (2014). CABI Invasive Species Compendium (ISC).GRIIS
4	Land plant/grass	Erigeron Canadensis <sup>(1)</sup>	Canadian fleabane	Iraq	Established	Invasive	Invasive	Intentional	Unknown	Al Haboob (2014). Al Haboob. Pers.Comm. GRIIS
5	Land plant/grass	Solanum elaeagnifolium <sup>(2)</sup>	silverleaf nightshade	Iraq	Reported	Invasive	Invasive	Intentional	Unknown	Haloob, 2016
6	Land plant/herb	Atriplex halimus <sup>(2)</sup>	Mediterranean saltbush	Iraq	Reported	Alien	Not specified	Intentional	Unknown	Haloob, 2016

	Land	Atriplex	fourwing							Haloob, 2016
7	plant/herb	canescens <sup>(2)</sup>	saltbush	Iraq	Reported	Alien	Not specified	Intentional	Unknown	1121000, 2010
8	Land plant/herb	Atriplex semibaccata <sup>(2)</sup>	Australian saltbush	Iraq	Reported	Alien	Not specified	Intentional	Unknown	Haloob, 2016
6	Land plant/herb	Atriplex nummularia <sup>(2)</sup>	old-man saltbush	Iraq	Reported	Invasive	Invasive	Intentional	Unknown	Haloob, 2016
10	Land plant/herb	Atriplex holocarpa <sup>(2)</sup>	pop saltbush	Iraq	Reported	Alien	Not specified	Intentional	Unknown	Haloob, 2016
11	Land plant/herb	Atriplex hortensis <sup>(2)</sup>	garden orache	Iraq	Reported	Alien	Not specified	Intentional	Unknown	Haloob, 2016
12	Land plant/herb	Cuscuta campestris	Field dodder	Iraq	Established	Alien	Not specified	Unknown	Unknown	CABI Invasive Species Compendium, 2013
13	Land plant/herb	Senna alexandrina (=Cassia senna)	Alexandrian senna	Iraq	Reported	Alien	Not specified	Unknown	Unknown	Ali- Haloob pers.comm January 2014 (5 <sup>th</sup> CBD Report)
14	Land plant/herb	Taraxacum officinale complex	Dandelion	Iraq	Established	Alien	Not specified	Unknown	Unknown	CABI Invasive Species Compendium, 2013
15	Land plant/palm	Washingtonia robusta	Washington fan palm	Iraq	Reported	Alien	Not specified	Unknown	Unknown	Ali- Haloob pers.comm January 2014 (5 <sup>th</sup> CBD Report)
16	Land plant/palm	Washingtonia filifera	California fan palm	Iraq	Reported	Alien	Not specified	Unknown	Unknown	Ali- Haloob pers.comm January 2014 (5 <sup>th</sup> CBD Report)
17	Land plant/shrub	Senna artemisioides (=Cassia artemisioides)	Feathery cassia	Iraq	Reported	Alien	Not specified	Unknown	Unknown	Ali- Haloob pers.comm January 2014 (5 <sup>th</sup> CBD Report)

	Land	Senna corymbosa	Argentine senna							Ali- Haloob
	plant/shrub	(=Cassia	0		ted		ied	uwu	uwu	pers.comm
		corymbosa)		ğ	Reported	Alien	Not specified	Unknown	Unknown	January 2014 (5 <sup>th</sup> CBD
18				Iraq	Re	Al	Not spec	Ur	Ur	Report)
	Land	Senna	African senna					L	L	Ali- Haloob
	plant/shrub	didymobotrya (=Cassia			rted		fied	IWOI	IWOI	pers.comm January 2014
19		didymobotrya)		Iraq	Reported	Alien	Not specified	Unknown	Unknown	(5 <sup>th</sup> CBD
1	Land	Senna occidentalis	Coffee senna	I	F	F	A s			Report) CABI
	plant/shrub	Senna Occidentatis	Correct Senna		led		_	ц	-	Invasive
	-				lish	-	ified	MOL	MOL	Species
20				Iraq	Established	Alien	Not specified	Unknown	Unknown	Compendium, 2013
	Land	Senna occidentalis	Senna coffee	I	I	4	A S			Ali- Haloob
	plant/shrub	(=Cassia	Senna conce		pa		pa	им	им	pers.comm
		occidentalis)		5	Reported	Alien	Not specified	Unknown	Unknown	January 2014 (5 <sup>th</sup> CBD
21				Iraq	Re	Ali	Not spec	Un	Un	(3 <sup>m</sup> CBD Report)
	Land	Senna sophera						с.	-	Ali- Haloob
	plant/shrub	(=Cassia sophera)			Reported	_	Not specified	Unknown	Unknown	pers.comm January 2014
22				Iraq	tepo	Alien	Not speci	Jnkn	Jnkn	(5 <sup>th</sup> CBD
5	Land	Totuan au au	Dias nonan nlant	I	A	4	Z 20			Report) Ali- Haloob
	plant/shrub	Tetrapanax papyrifer	Rice-paper plant		p		g	٨n	их	pers.comm
	-			_	Reported	en	Not specified	Unknown	Unknown	January 2014
23				Iraq	Rel	Alien	Not spec	Unl	Unl	(5 <sup>th</sup> CBD Report)
	Land	Prosopis spp.	Mesquite		p					Pasiecznik
	plant/shrub-				ishe		ve	uwc	uwc	2001
	tree			Iraq	Established	Alien	Invasive	Unknown	Unknown	
24				Ira	Es	A	In	'n	'n	
	Land plant/tree	Acacia karroo	karoothorn		p					CABI Invasive
	plantitiee				lishe		ïed	own	own	Species
5				Iraq	Established	Alien	Not specified	Unknown	Unknown	Compendium,
25	T 1	· · · ·	0	Ir	Щ	A	Z IS	D	D	2013
	Land plant/tree	Acacia saligna (=Acacia	Orange wattle		ed			ч	E	Midgely & Turnbull,
	r luit dee	cyanophylla)			Established	-	Not specified	Unknown	Unknown	2003
26				Iraq	Estat	Alien	Not speci	Jnkr	Jnkr	
(1	Land	Albizia julibrissin	Silk tree	Ξ		,	A S			CABI
	plant/tree	Thoreia juilotissii	Shk tiet		Established		p	νn	иw	Invasive
				<b>—</b>	ablis	en	t cifie	Unknown	Unknown	Species
27				Iraq	Est	Alien	Not specified	Unl	Unl	Compendium, 2013

28	Land plant/tree	Albizia lebbeck	Indian siris	Iraq	Established	Alien	Not specified	Unknown	Unknown	CABI Invasive Species Compendium, 2013
29	Land plant/tree	Bauhinia purpurea	Butterfly tree	Iraq	Reported	Alien	Not specified	Unknown	Unknown	Ali- Haloob pers.comm January 2014 (5 <sup>th</sup> CBD Report)
30	Land plant/tree	Bauhinia variegata	Butterfly tree	Iraq	Reported	Alien	Not specified	Unknown	Unknown	Ali- Haloob pers.comm January 2014 (5 <sup>th</sup> CBD Report)
31	Land plant/tree	Cassia fistula	Golden shower	Iraq	Reported	Alien	Not specified	Unknown	Unknown	Ali- Haloob pers.comm January 2014 (5 <sup>th</sup> CBD Report)
32	Land plant/tree	Casuarina equisetifolia	Australian pine	Iraq	Established	Alien	Not specified	Unknown	Unknown	CABI Invasive Species Compendium, 2013
33	Land plant/tree	Dalbergia sissoo	Indian rosewood	Iraq	Reported	Alien	Not specified	Unknown	Unknown	World AgroForestry Centre, 2013
34	Land plant/tree	Eucalyptus camaldulensis	Red gum	Iraq	Established	Alien	Not specified	Unknown	Unknown	CABI Invasive Species Compendium, 2013
35	Land plant/tree	Eucalyptus spp. (37 known species)	Gum	Iraq	Reported	Alien	Not specified	Unknown	Unknown	Flora of Iraq
36	Land plant/tree	Gleditsia triacanthos	Honey locust	Iraq	Established	Alien	Not specified	Unknown	Unknown	CABI Invasive Species Compendium, 2013
37	Land plant/tree	Leucaena leucocephala	Leucaena	Iraq	Established	Alien	Not specified	Unknown	Unknown	CABI Invasive Species Compendium, 2013

38	Land plant/tree	Melia azedarach	Chinaberry	Iraq	Established	Alien	Not specified	Unknown	Unknown	CABI Invasive Species Compendium, 2013
39	Land plant/tree	Parkinsonia aculeata	Parkinsonia	Iraq	Established	Alien	Not specified	Unknown	Unknown	CABI Invasive Species Compendium, 2013
40	Land plant/tree	Pinus halepensis	Aleppo pine	Iraq	Established	Alien	Not specified	Unknown	Unknown	CABI Invasive Species Compendium, 2013
41	Land plant/tree	Pithecellobium dulce	Manila tamarind	Iraq	Established	Alien	Not specified	Unknown	Unknown	CABI Invasive Species Compendium, 2013
42	Land plant/tree	Robinia pseudoacacia	Black locust	Iraq	Established	Alien	Not specified	Unknown	Unknown	CABI Invasive Species Compendium, 2013
43	Land plant/tree	Senegalia laeta (=Acacia laeta)		Iraq	Reported	Alien	Not specified	Unknown	Unknown	Ali- Haloob pers.comm January 2014 (5 <sup>th</sup> CBD Report)
44	Land plant/tree	Vachellia cornigera (= Acacia cornigera )	Bullhorn Acacia	Iraq	Reported	Alien	Not specified	Unknown	Unknown	Ali- Haloob pers.comm January 2014 (5 <sup>th</sup> CBD Report)
45	Land plant/tree	Vachellia farnesiana (=Acacia farnesiana)	Needle bush	Iraq	Reported	Alien	Not specified	Unknown	Unknown	Ali- Haloob pers.comm January 2014 (5 <sup>th</sup> CBD Report)
46	Land plant/tree	Vachellia nilotica (Acacia nilotica)	Gum Arabic tree	Iraq	Established	Alien	Not specified	Unknown	Unknown	CABI Invasive Species Compendium, 2013
47	Land plant/tree	Ziziphus mauritiana	Jujube	Iraq	Established	Alien	Not specified	Unknown	Unknown	Ali- Haloob pers.comm January 2014 (5 <sup>th</sup> CBD Report)

	Terrestrial Plant / Tree	Cynodon dactylon	Bermuda grass		shed		ed	им	uw	CABI Invasive
48				Iraq	Established	Alien	Not specified	Unknown	Unknown	Species Compendium, 2013
49	Terrestrial Plant / Tree	Dactyloctenium aegyptium	Crowfoot grass	Iraq	Established	Uncertain	Not specified	Unknown	Unknown	CABI Invasive Species Compendium, 2013
50	Land plant/vine	Conyza canadensis	Canadian fleabane	Iraq	Established	Alien	Not specified	Unknown	Unknown	CABI Invasive Species Compendium, 2013
51	Land plant/vine	Lonicera japonica	Japanese honeysuckle	Iraq	Reported	Alien	Not specified	Unknown	Unknown	Ali- Haloob pers.comm January 2014 (5 <sup>th</sup> CBD Report)
52	Land plant/vine	Lonicera maackii	Amur honeysuckle	Iraq	Reported	Alien	Not specified	Unknown	Unknown	Ali- Haloob pers.comm January 2014 (5 <sup>th</sup> CBD Report)
53	Land plant/vine	Lonicera morrowii	Morrow's honeysuckle	Iraq	Reported	Alien	Not specified	Unknown	Unknown	Ali- Haloob pers.comm January 2014 (5 <sup>th</sup> CBD Report)
54	Land plant/vine	Lonicera periclymenum	European honeysuckle	Iraq	Reported	Alien	Not specified	Unknown	Unknown	Ali- Haloob pers.comm January 2014
55	Land plant/vine	Lonicera sempervirens	Trumpet honeysuckle	Iraq	Reported	Alien	Not specified	Unknown	Unknown	Ali- Haloob pers.comm January 2014 (5 <sup>th</sup> CBD Report)
56	Land plant/host	Cuscuta pentagona <sup>(1)</sup>	fiveangled dodder	Iraq	Established	Alien	Not specified	Unknown	Unknown	CAB International (2014). CABI Invasive Species Compendium (ISC). GRIIS
2. Ac	quatic Plants									
57	Aquatic plant	Eichhornia crassipes	Water hyacinth	Iraq	Reported	Invasive	Invasive	Unknown	Unknown	Ali- Haloob pers.comm January 2014 (5 <sup>th</sup> CBD Report)

## Page 280

58	Aquatic plant	Hydrilla verticillata	Hydrilla	Iraq	Established	Alien	Invasive	Unknown	Unknown	Al-Kenzawi, 2011; Al- Mandeel, 2013; (5 <sup>th</sup> CBD Report)
59	Aquatic plant	Azolla filiculoides <sup>(3)</sup>	water fern	Iraq	Reported	Invasive	Invasive	Unknown	Unknown	Al-Mayah and Malik Al- Saadi , 2016
60	Alga	Polysiphonia brodiei	Brodie's Siphon Weed	Iraq	Reported	Alien	Not specified	Unknown	Unknown	CABI Invasive Species Compendium, 2013

### B. Fauna

No.	Type	Scientific Name	Common Name	Country/ Detailed	Occurrence	Provenance	Invasive	Establishmen t Method	Pathways of introduction	References
1. V		fotal of 36 species 7 m		; 22 fisl	1es)		1		1	
1	Mammal	Bos taurus	Cattle	Iraq	Establishe d	Alien	Not specified	Unknown	Unknown	CABI Invasive Species Compendium, 2013
2	Mammal	Capra hircus	Goat	Iraq	Establishe d	Alien	Not specified	Unknown	Unknown	CABI Invasive Species Compendium, 2013
3	Mammal	Equus asinus	Donkey	Iraq	Establishe d	Alien	Not specified	Unknown	Unknown	CABI Invasive Species Compendium, 2013
4	Mammal	Oryctolagus cuniculus	Rabbit	Iraq	Establishe d	Alien	Not specified	Unknown	Unknown	CABI Invasive Species Compendium, 2013
5	Mammal	Ovis aries	Sheep	Iraq	Establishe d	Alien	Not specified	Unknown	Unknown	CABI Invasive Species Compendium, 2013

	Mammal	Suncus murinus	Asian house							Varnham,
9			shrew	Iraq	Reported	Alien	Not specified	Unknown	Unknown	Karen, pers.comm, 2002 (5 <sup>th</sup> CBD Report); Al- Sheikhly et al. 2015
L	Mammal	Rattus norvegicus	Norway rat	Iraq	Establishe d	Alien	Not specified	Unknown	Unknown	(5 <sup>th</sup> CBD Report); Al- Sheikhly et al. 2015
8	Birds	Acridotheres tristis	Common myna	Iraq	Establishe d	Alien	Not specified	Unknown	Unknown	Holzapfel et al 2006
9	Birds	Psittacula krameri	Rose-ringed parakeet	Iraq	Establishe d	Alien	Not specified	Escape from cages	Unknown	BirdLife International, 2012; (5 <sup>th</sup> CBD Report)
10	Birds	Spilopelia senegalensis	Laughing Dove	Iraq	Established	Alien	Invasive	Natural expansion	Unknown	Mudhafar Salim, pers.comm. Feb, 2014; (5 <sup>th</sup> CBD Report)
11	Birds	Oena capensis	Namaqua Dove	Iraq	Established	Alien	Not specified	Natural expansion	Unknown	Mudhafar Salim, pers.comm. Feb, 2014; (5 <sup>th</sup> CBD Report)
12	Birds	Elanus caeruleus	Black- shouldered Kite	Iraq	Established	Alien	Not specified	Natural expansion	Unknown	Mudhafar Salim, pers.comm. Feb, 2014; (5 <sup>th</sup> CBD Report).
13	Birds	Euodice malabarica <sup>(*)</sup>	Indian Silverbill	Iraq	Established	Uncertain	Not specified	Exotic cagebird, populations	Exotic bird trade/traffic	OmarAl-SheikhlyPers.comm.Nov,2018
14	Birds	Acridotheres ginginianus <sup>(4)</sup>	Bank Myna	Iraq	Established	Alien	Not specified	Unknown	Unknown	AliAl-Barazengy,OmarAl-SheikhlyInpublishing
15	Fish	Acanthalburnus microlepis	Blackbrow bleak	Iraq	Establishe d	Alien	Not specified	Unknown	Unknown	Froese & Pauly, 2013

16	Fish	Carassius auratus auratus	Goldfish	Iraq	Established	Alien	Invasive	Intentional	Aquaculture	FAO Fisheries and Aquaculture 2013; Mohamed et al 2008, Mohamed et al 2012; Al- Lamy et al 2012
17	Fish	Clarias gariepinus	North African catfish	Iraq	Established	Alien	Not specified	Intentional	Aquaculture	Froese & Pauly, 2013
18	Fish	Ctenopharyngodon idella	Grass carp	Iraq	Established	Alien	Not specified	Intentional	Aquaculture/ Weed control/ Biological Control (phyto-	FAO Fisheries and Aquaculture 2013; Mohamed et al 2008, Mohamed et al 2012
19	Fish	Cyprinus carpio	Common carp	Iraq	Established	Alien	Invasive	Intentional	Aquaculture	FAO Fisheries and Aquaculture 2013; Mohamed et al 2008, Mohamed et al 2012
20	Fish	Gambusia holbrooki	Mosquitofish	Iraq	Established	Alien	Not specified	Intentional	Biological Control (mosquitoes)	FAO Fisheries and Aquaculture 2013; Al- Daham et al 1977;
21	Fish	Gambusia holbrooki	Eastern mosquitofish	Iraq	Established	Alien	Not specified	Intentional	Biological Control (mosquitoes)	FAO Fisheries and Aquaculture 2013; Mohamed et al 2008, Mohamed et al 2012
22	Fish	Hemiculter leucisculus	Sharpbelly	Iraq	Reported	Alien	Not specified	Unknown	Unknown	FAO Fisheries and Aquaculture 2013

	Fish	Heteropneustes fossilis	Stinging catfish		shed		cified	nal	cal control	FAO Fisheries and Aquaculture 2013; Mohamed et al
23				Iraq	Established	Alien	Not specified	Intentional	Biological (snails)	2008, Mohamed et al 2012
24	Fish	Hypophthalmichthys nobilis	Bighead carp	Iraq	Reported	Alien	Invasive	Intentional	Aquaculture	FAO Fisheries and Aquaculture 2013; Froese & Pauly, 2013
25	Fish	Hypophthalmichthys molitrix	Silver carp	Iraq	Reported	Alien	Invasive	Intentional	Aquaculture/ Research	FAO Fisheries and Aquaculture 2013
26	Fish	Planiliza subviridis	Greenback mullet	Iraq	Reported	Uncertain	Not specified	Unknown	Fisheries	FAO Fisheries and Aquaculture 2013
27	Fish	Oncorhynchus mykiss	Rainbow trout	Iraq	Reported	Alien	Not specified	Intentional	Aquaculture	FAO Fisheries and Aquaculture 2013
28	Fish	Oreochromis niloticus	Nile tilapia	Iraq	Reported	Alien	Not specified	Intentional	Aquaculture / Weed control	FAO Fisheries and Aquaculture 2013
29	Fish	Poecilia latipinna	sailfin molly	Iraq	Reported	Alien	Not specified	Unknown	Unknown	Mohamed et al 2012
30	Fish	Sarotherodon galilaeus	Mango tilapia	Iraq	Reported	Alien	Not specified	Unknown	Aquaculture / Research	FAO Fisheries and Aquaculture 2013
31	Fish	Tilapia zillii	Redbelly tilapia	Iraq	Reported	Alien	Not specified	Unknown	Aquaculture/ Weed control	FAO Fisheries and Aquaculture 2013; Al- Lamy et al 2012
32	Fish	Carassius gibelio <sup>(5)</sup>	Gibel carp	Iraq	Reported	Alien	Not specified	Unknown	Unknown	Al-Faisal et al. 2014

	Fish	Oreochromis	Blue tilapia							Al-Faisal et al.
	1 1511	aureus <sup>(5)</sup>	Dide mapia		ed		ed	uw	uw	2014
				þ	Reported	Alien	Not specified	Unknown	Unknown	
33				Iraq	Re	AI	Not spec	Uı	Ŋ	
	Fish	Atractosteus spatula <sup>(5)</sup>	Alligator Gar				_	я	ц	Mutlak et
		spatula <sup>w</sup>			ortec	E	Not specified	Unknown	wou	al,2017
34				Iraq	Reported	Alien	Not spec	Unk	Unknown	
	Fish	Poecilia latipinna <sup>(5)</sup>	Sailfin Molly							Al-Faisal et al.
					ted		ïed	uwo	омп	2014
S				Iraq	Reported	Alien	Not specified	Unknown	Unknown	
35	T2' - 1-		C. (1) and Cal	Ц	R	A	ZZ	D	D	IZ1
	Fish	Pangasianodon hypophthalmus <sup>(6)</sup>	Sutchi catfish		pç		q	их	их	Khamees, et al. 2013
		~ 1		<u> </u>	Reported	en	Not specified	Unknown	Unknown	
36				Iraq	Rej	Alien	Not	Un	Un	
		of these species is exp								
		sive species these speci f Introduced And Invas								
as in	vasive specie	s in Jordan . (Omar Al-	Sheikhly Pers. co	omm. No	ov, 201	<mark>8),</mark>			cap choi	
2. Ir	2. Invertebrates (total of 23 species: 2 Molluscs; 4 Crustacean; 1 carb; 15 insects, 1 Spider)									
	Mollusc	Dreissena	Zebra mussel							Salman, et al
		polymorpha <sup>(1)</sup>			pg		l p	al		2014. GRIIS
		polymorpha <sup>(1)</sup>			ported	en	t cified	tural persal	ıter ırse	2014. GRIIS
1		polymorpha <sup>(1)</sup>		Iraq	Reported	Alien	Not specified	Natural dispersal	Water course	2014. GRIIS
1	Mollusc	Potamopyrgus	New Zealand	Iraq		Alien	Not specified			Naser & Son,
1	Mollusc		New Zealand mud snail	Iraq		Alien				
1	Mollusc	Potamopyrgus								Naser & Son,
2 1		Potamopyrgus antipodarum	mud snail	Iraq Iraq	Established Reported	Alien Alien	Invasive Not specified	Unknown Natural dispersal	Unknown	Naser & Son, 2009
2 1	Mollusc	Potamopyrgus	mud snail Hepu mitten		Established		Invasive	Unknown		Naser & Son, 2009 Naser et al.
2 1		Potamopyrgus antipodarum	mud snail	Iraq	Established	Alien	Invasive	Unknown	Unknown in	Naser & Son, 2009 Naser et al. 2012
		Potamopyrgus antipodarum	mud snail Hepu mitten	Iraq	Established	Alien	Invasive	Unknown	Unknown in	Naser & Son, 2009 Naser et al. 2012
3 2 1	Crustacean	Potamopyrgus antipodarum Eriocheir hepuensis	mud snail Hepu mitten crab		Established Established			al Unknown	Larval Unknown forms in Ballast	Naser & Son, 2009 Naser et al. 2012
		Potamopyrgus antipodarum	mud snail Hepu mitten	Iraq	Established Established	Alien	Not Invasive Ispecified	Accidental Unknown	Unknown in	Naser & Son, 2009 Naser et al. 2012 Clark et al. 2006; Hashim
	Crustacean	Potamopyrgus antipodarum Eriocheir hepuensis	mud snail Hepu mitten crab	Iraq Iraq	Established Established	Alien Alien	Not Invasive Ispecified	Accidental Unknown	Larval Unknown in forms in Ballast	Naser & Son, 2009 Naser et al. 2012 Clark et al. 2006; Hashim
	Crustacean	Potamopyrgus antipodarum Eriocheir hepuensis	mud snail Hepu mitten crab	Iraq	Established	Alien	Invasive	Unknown	Larval Unknown forms in Ballast	Naser & Son, 2009 Naser et al. 2012 Clark et al. 2006; Hashim
c.	Crustacean	Potamopyrgus antipodarum Eriocheir hepuensis Eriocheir sinensis Macrobrachium	mud snail Hepu mitten crab Chinese mitten crab	Iraq Iraq	Established Established Established	Alien Alien	Invasive Not Invasive I	Accidental Unknown	Larval Unknown in forms in Ballast	Naser & Son, 2009 Naser et al. 2012 Clark et al. 2012 Clark et al. 2006; Hashim 2012 Salman et al.
c.	Crustacean	Potamopyrgus antipodarum Eriocheir hepuensis Eriocheir sinensis	mud snail Hepu mitten crab Chinese mitten crab	Iraq Iraq	Established Established Established	Alien Alien	Invasive Not Invasive I	Accidental Accidental Unknown	LarvalLarvalUnknownformsinformsBallastBallast	Naser & Son, 2009 Naser et al. 2012 Clark et al. 2006; Hashim 2012
c.	Crustacean	Potamopyrgus antipodarum Eriocheir hepuensis Eriocheir sinensis Macrobrachium	mud snail Hepu mitten crab Chinese mitten crab	Iraq Iraq Iraq	Established Established Established	Alien Alien Alien	Invasive Not Invasive I	Accidental Accidental Unknown	LarvalLarvalUnknownformsinformsBallastBallast	Naser & Son, 2009 Naser et al. 2012 Clark et al. 2012 Clark et al. 2006; Hashim 2012 Salman et al.
ω	Crustacean	Potamopyrgus antipodarum Eriocheir hepuensis Eriocheir sinensis Macrobrachium	mud snail Hepu mitten crab Chinese mitten crab	Iraq Iraq	Established Established	Alien Alien	Not Invasive Ispecified	Accidental Unknown	Larval Unknown in forms in Ballast	Naser & Son, 2009 Naser et al. 2012 Clark et al. 2006; Hashim 2012 Salman et al.

6	Crustacean	Pseudodiaptomus c.f. ardjuna	Calonid copepod	Iraq	Established	Alien	Not specified	Accidental	Ballast water/ ship's hulls	Mohamed 2011
T	Crustacean	Halimede tyche <sup>(7)</sup>		Iraq	Established	Alien	Not specified	Accidental	Unknown	Ali Al- Barazengy Pers. comm. Dec, 2018 based on Al- Khafaji et al. 2017
8	Insect	Culex quinquefasciatus	Southern house mosquito	Iraq	Established	Alien	Not specified	Unknown	Unknown	Harbach, 1988 in CABI Invasive Species Compendium
6	Insect	Leptocybe invasa	Eucalyptus Gall wasp	Iraq	Reported	Alien	Not specified	Unknown	Unknown	Hasan 2012
10	Insect	Lymantria dispar	Gypsy moth	Iraq	Reported	Alien	Not specified	Unknown	Unknown	European Plant Protection Organisation (EPPO), 2013
11	Insect	Papilio demoleus	Chequered swallowtail	Iraq	Reported	Alien	Not specified	Unknown	Unknown	Larsen 1977
12	Insect	Paratrechina longicornis	Crazy ant	Iraq	Reported	Alien	Not specified	Unknown	Unknown	Harris & Abbott, n.d.
13	Insect	Rhynchophorus ferrugineus	Red Palm weevil	Iraq	Reported	Alien	Invasive	Unknown	Unknown	European Plant Protection Organisation (EPPO), 2013
14	Insect	Tapinoma melanocephalum	Ghost ant	Iraq	Reported	Alien	Invasive	Unknown	Unknown	Donisthorpe, 1918 in Wetterer, 2009
15	Insect	Trogoderma granarium	Khapra beetle	Iraq	Reported	Alien	Not specified	Unknown	Unknown	European Plant Protection Organisation (EPPO), 2013

16	Insect	Varroa destructor	Varroa mite	Iraq	Reported	Alien	Not specified	Unknown	Unknown	World Organisation for Animal Health (OIE), 2013
17	Insect	Tuta absoluta <sup>(1)</sup>	Tomato leafminer	Iraq	Established	Alien	Not specified	Unknown	Unknown	Al Haboob (2014). Al Haboob. Pers.Comm. GRIIS
18	Insect	Leptinotarsa decemlineata <sup>(1)</sup>	Colorado beetle	Iraq	Established	Alien	Not specified	Unknown	Unknown	Al Haboob (2014). Al Haboob. Pers.Comm. GRIIS
19	Insect	Dacus ciliates <sup>(1)</sup>	Cucurbit fly	Iraq	Established	Alien	Not specified	Unknown	Unknown	Al Haboob (2014). Al Haboob. Pers.Comm. GRIIS
20	Insect	Aleuroclava jasmine <sup>(1)</sup>	jasmine whitefly	Iraq	Established	Alien	Not specified	Unknown	Unknown	Al Haboob (2014). Al Haboob. Pers.Comm. GRIIS
21	Insect	Parasaissetia nigra <sup>(8)</sup>	pomegranate scale	Iraq	Established	Alien	Not specified	Unknown	Unknown	Ali Al- Barazengy Pers. comm. Dec, 2018 based on Abdul-Rassoul and Al-Mallo, 2016
22	Insect	phenacoccus solenopsis <sup>(9)</sup>	cotton mealybug	Iraq	Reported	Alien	Not specified	Unknown	Unknown	Abdul- Rassoul, 2018
23	Arthropod	Latrodectus scelio <sup>(10)</sup>	Red-Back Spider	Iraq	Reported	Alien	Not specified	Unknown	Unknown	Abdul-Rassoul et al, 2012

The yellow highlighted species represent the species added to the list: 10 plants, 2 birds, 5 fish, 1 crust, 6 insects. According to the references indicated for each species.

References

<sup>(1)</sup> GRIIS Global Register of Introduced and Invasive Species Iraq list : Retrieved from <u>http://www.griis.org/</u> on Dec. 2018.

<sup>(2)</sup> Booklet of alien and invasive plants was published in 2016 by the Ministry of Agriculture / National Seed Inspection / Certification Service, mentioned the risks of five alien invasive plant species were included in the Iraqi environment.

<sup>(3)</sup> Al-Mayah, A. A., Al-Saadi, S. A. (2016): A new generic record (Azolla, Salviniaceae) to the aquatic pteridoflora of Iraq. Indian journal of applied research. volume: 6, issue: 2, issn - 2249-555x

http://un.uobasrah.edu.iq/papers/3660.pdf

<sup>(4)</sup> Al-Barazengy A.N. and Al-Sheikhly O. F.: First record of Bank Myna Acridotheres ginginianus (Latham, 1790) in Iraq. In publishing.

<sup>(5)</sup> Alfaisal. A, Mutlak.F. A, Abdulla.S.A.(2014). Exotic freshwater fishes in the southern Iraq. <u>https://www.researchgate.net/publication/316166063\_Exotic\_freshwater\_fishes\_in\_the\_southern\_Iraq</u>

<sup>(6)</sup> Khamees.N. R, Ali.A, Abed.J.M and Adday.Th.(First Record of Striped Catfish Pangasianodon hypophthalmus (Sauvage, 1878) (Pisces: Pangasiidae) from Inland Waters of Iraq.

<u>http://www.researchgate.net/publication/301894928\_First\_Record\_of\_Striped\_Catfish\_Pangasianodon\_hypepophthalmus\_S</u> <u>auvage\_1878\_Pisces\_Pangasiidae\_from\_inland\_water\_of\_Iraq</u>

<sup>(7)</sup> Al-Khafaji, K.H., Mutlak, F.M., Ukash, A.N.: New records of Crabs: Halimede tyche (Herbst, 1801) (Crustacea: Decapoda) from Iraqi Coast, Iraq. International Journal of Marine Science, Vol.7, No.27, 272-274

http://un.uobasrah.edu.iq/papers/1851.pdf

<sup>(8)</sup> M.S. Abdul-Rassoul and I.M. Al-Mallo 2016: First record of Nigra Scale, Parasaissetia nigra (Nietner, 1861) (Hemiptera; Coccidae) as a pest of Fig Trees In Iraq. Bull. Iraq nat. Hist. Mus. 14 (2): 171-178 https://www.iasj.net/iasj?func=fulltext&aId=125613

<sup>(9)</sup> Abdul-Rassoul, M.S. First record of Aenasius arizonensis (Girault, 1915) (Hymenoptera, Encyrtidae), a parasitoid of Phenacoccus solenopsis Tinsly, 1898 (Hemiptera, Pseudococcidae) in Iraq. Bull. Iraq nat. Hist. Mus, 15 (1): 93-100.2018.

https://www.iasj.net/iasj?func=fulltext&aId=145424

<sup>(10)</sup> Abdul-Rassoul, M. S., Al-Jalely, B. H., Al-Nuaimi, K. T., and Al-Ani, L. K. (2012): First record of Red-Back Spider Latrodectus sceliothorell, 1870 (Araneae:Theridiidae) in Baghdad, Iraq. Bull. Iraq nat. Hist. Mus. 12 (2): 1-5 <u>http://jnhm.uobaghdad.edu.iq/index.php/BINHM/article/view/108/89</u>

# **Photos on the Project Events**



Project Inception in March 2018



1<sup>st</sup> Steering Committee meeting in April 2018



1<sup>st</sup> Technical workshop in June 2018



Working Groups Consultation meetings







Stackholders workshop in Nov 2018

#### UNDP IN IRAQ

- NEWS CENTRE
- PRESS RELEASES
- UNDP SUPPORT TO IRAQ'S SIXTH NATIONAL REPORT ON CONVENTION ON BIODIVERSITY

Posted on June 5, 2018

#### UNDP Support to Iraq's Sixth National Report on Convention on Biodiversity



National biodiversity experts, senior representatives from the Iraqi Ministries and other institutions participated in the workshop. Photo: UNDP Iraq/2018

*Baghdad, 05 June 2018* – The United Nations Development Programme (UNDP) and the Iraqi Ministry of Health and Environment conducted the first technical workshop on drafting the Sixth National Report (6NR) of the Convention on Biodiversity (CBD) to start the critical report preparation consistent with the highest standards of scientific and gender-responsive data analysis, with the purpose of informing the fifth Global Biodiversity Outlook (GBO5) and the Global Biodiversity Strategy of 2021 – 2030.

In the two-day workshop participated international experts, a cross-section of national biodiversity experts, senior representatives from the Ministries of Health and Environment, Agriculture, Planning, Water Resources, Higher Education, Iraqi Universities, several academic and research institutions and a number of NGOs working on biodiversity. All stakeholders who will play an important role in the process as data providers and in drafting the report chapters. The workshop was organized by the UNDP-Environment, Energy and Climate Change Program and funded by UNDP-*Global Environment Facility* (GEF).

The framework for a time-bound preparation of the Iraqi national report will be set based on scientific data, reflecting thorough analysis of progress in the achievement of biodiversity-related national targets.

In his opening speech, The Deputy Minister for Health and Environment Dr. Jassim Al Falahi said: "Iraq's commitment to the Convention on Biodiversity requires us to complete the sixth national report within the time set by the General Secretariat of the Convention, and to mobilize all the necessary resources to complete the report". He added: "the report will provide an opportunity to identify what has been accomplished by all relevant stakeholders in the field of biodiversity conservation, for the first three years of implementation phase of the National Strategy for Biodiversity 2015-2020".

The Head of UNDP- Energy, Environment and Climate Change programme, Mr. Tarik ul-Islam highlighted the importance of adopting a participatory approach for the preparation of the Sixth National Report by the Government of Iraq. He said: "The report will benefit from the participation of all professional bodies to ensure that inputs in the report adhere to the highest standards of scientific analysis and global quality, leading to a report that Iraq will be truly proud of".

The project was launched in March 2018 under the leadership of the Deputy Minister for Health and Environment of Iraq. A project steering committee for preparation of the 6NR Project has been established. Roles and responsibilities and the work plan has been approved for preparation of drafting the Sixth National Report, following a nationally-led and nationally-owned process.

Integrating gender mainstreaming perspective, the project focus on gender-responsive planning, gender-disaggregated data analysis, as well as on the involvement of women as stakeholders and participants in various project teams. In addition, the report will reflect Iraq's contributions to the attainment of the global (Aichi Biodiversity Targets) to reflect the main issues addressed by the Sustainable Development Goals and Agenda 2030.

With financial support from the GEF, the CBD Secretariat has received 181 fifth national reports. The information received from Parties has been used in the formulation of the Strategic Plan for Biodiversity 2011-2020 and its Aichi Biodiversity Targets, the globally agreed framework to conserve, restore and sustainably use biodiversity and enhance its benefits for people.

This project proposes to enhance CBD's efforts to build national reporting capacity by providing targeted and timely technical and financial support to a wide range of countries in an effective and cost-efficient manner. The project objective is to support parties to develop high quality, gender-responsive and data driven 6NRs, that are owned by stakeholders, and more accurately report on progress towards achieving the Aichi Biodiversity Targets (ATB)/ national Biodiversity Targets and implementing National Biodiversity Strategy and Action Plans (NBSAPs) using nationally verified data, with the purpose of informing the fifth Global Biodiversity Outlook (GBO5) and the Global Biodiversity Strategy of 2021 – 2030.

#### For additional information, contact:

Israa Mansour, Communications Assistant. (m): +964 780 447 3336